

Goodhue County Minnesota

COMMITTEE OF THE WHOLE AGENDA

COUNTY BOARD ROOM GOVERNMENT CENTER RED WING, MN

SEPTEMBER 5, 2023 9:30 A.M.

Join on your computer, mobile app or room device

Click here to join the meeting

Meeting ID: 266 673 214 074 Passcode: wknxqK

OR CALL IN +1 872- 240- 8960,,925976225#

PHONE CONFERENCE ID: 925 976 225#

TH 52 PEL Study Presentation.

Documents:

MnDot Presentation.pdf





US 52 PEL Study Goodhue County Board

SP 2506-86 MnDOT District 6

September 5, 2023

Project Area



Study Process

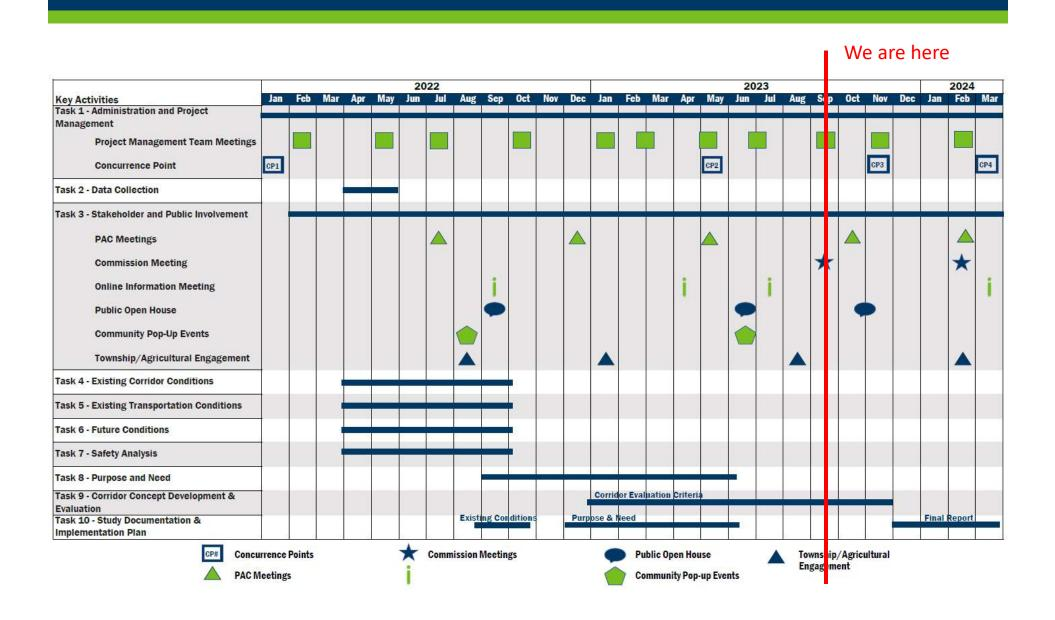
Prepare a comprehensive Purpose and Need Statement, Identify and Evaluate/Screen Alternatives, Develop Vision and Implementation Plan that receives FHWA support and paves the way for the subsequent NEPA process.



Concurrence Points



Study Schedule



What We've Heard So Far



Improve safety

- Better and safer crossings on the highway
- Acceleration/deceleration lanes to enter and exit the highway



Manage access and congestion

- Interest in adding a frontage road as access points are closed
- Understanding that Hwy 52 will "grow up" over time



Agricultural needs

- Hwy 52 is important, but it is a divider. There are limited solutions for those who have to work on/ around it
- Want to prioritize farmers and the feeling of "country" amidst growth



Vision for the future

- Grade-separated highway
- Continued growth in the Cannon Falls to Zumbrota area
- Better access across Hwy 52 and on/off Hwy 52 for farmers

Access Development



Do nothing

Lowest cost
No safety improvement



Right-in right-out

Low cost Reduces access Safety improvement



3/4 Access intersection

Low cost Reduces access Safety improvement



J-turn

Medium cost Maintains all access Safety improvement



High T intersection

Medium-high cost Reduces access Safety improvement

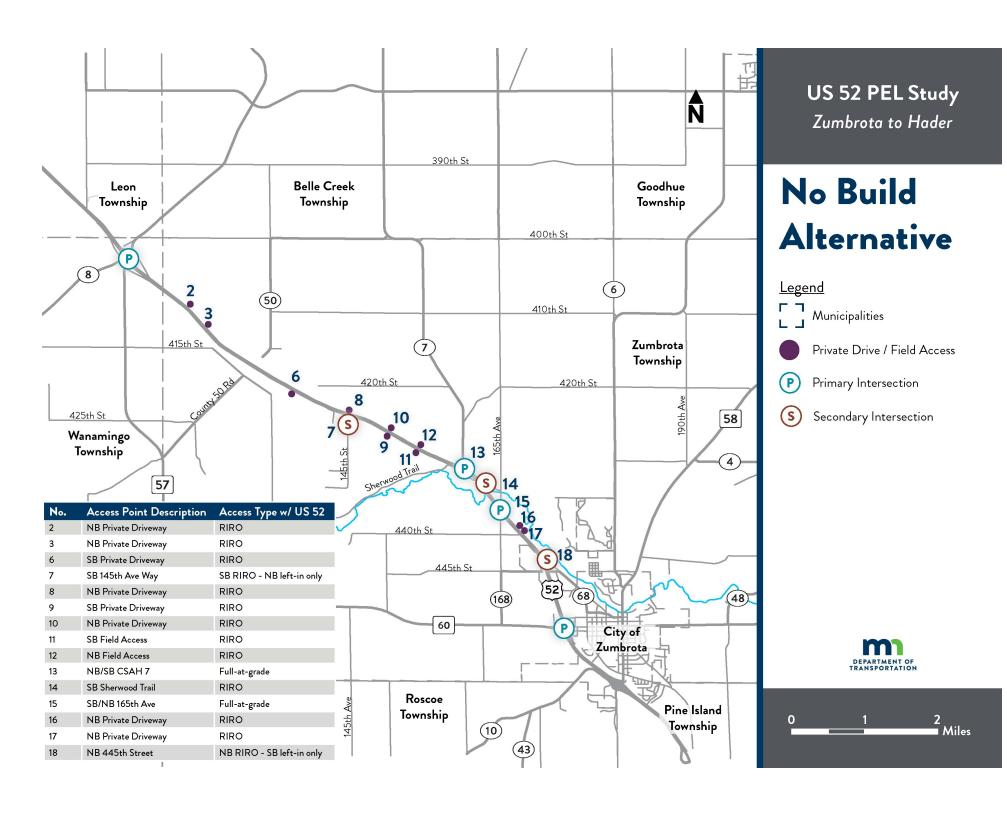


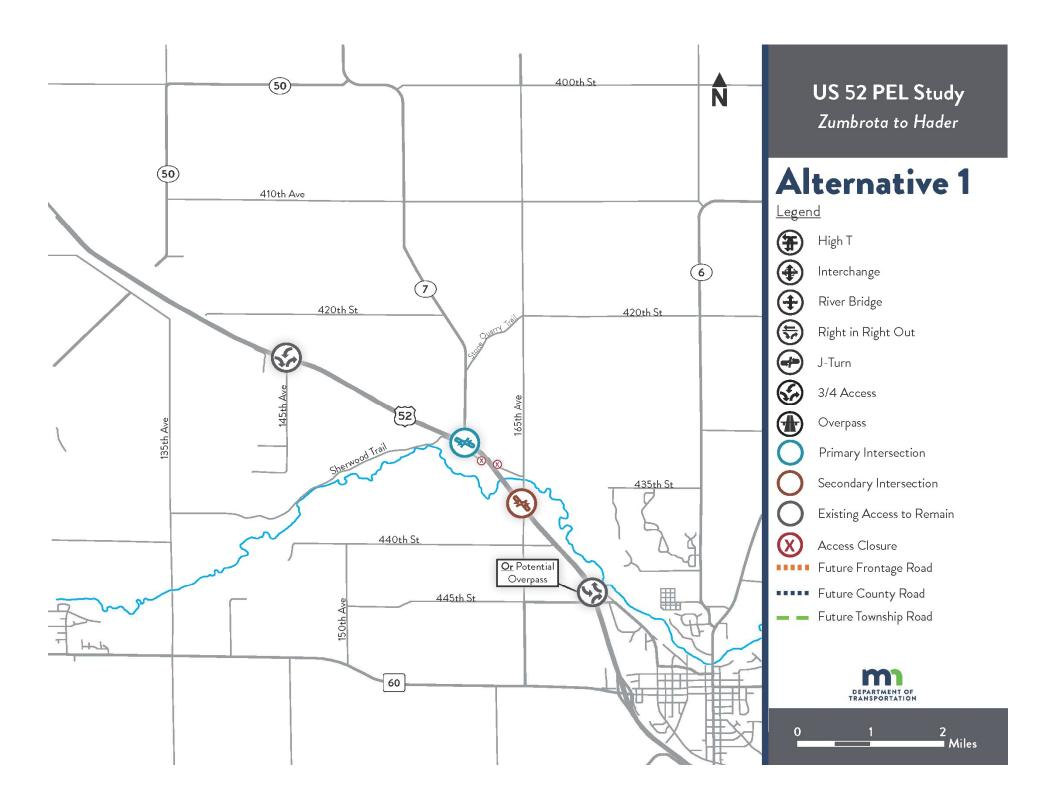
Full access interchange

High cost Interchange maintains all access Overpass reduces access Safety improvement

Alternatives Development

- Do nothing US 52 southbound completed and no more.
- Modify Access restrict access eliminate left turning movements - add J turns.
- Grade Separation interchanges and overpasses/underpasses.

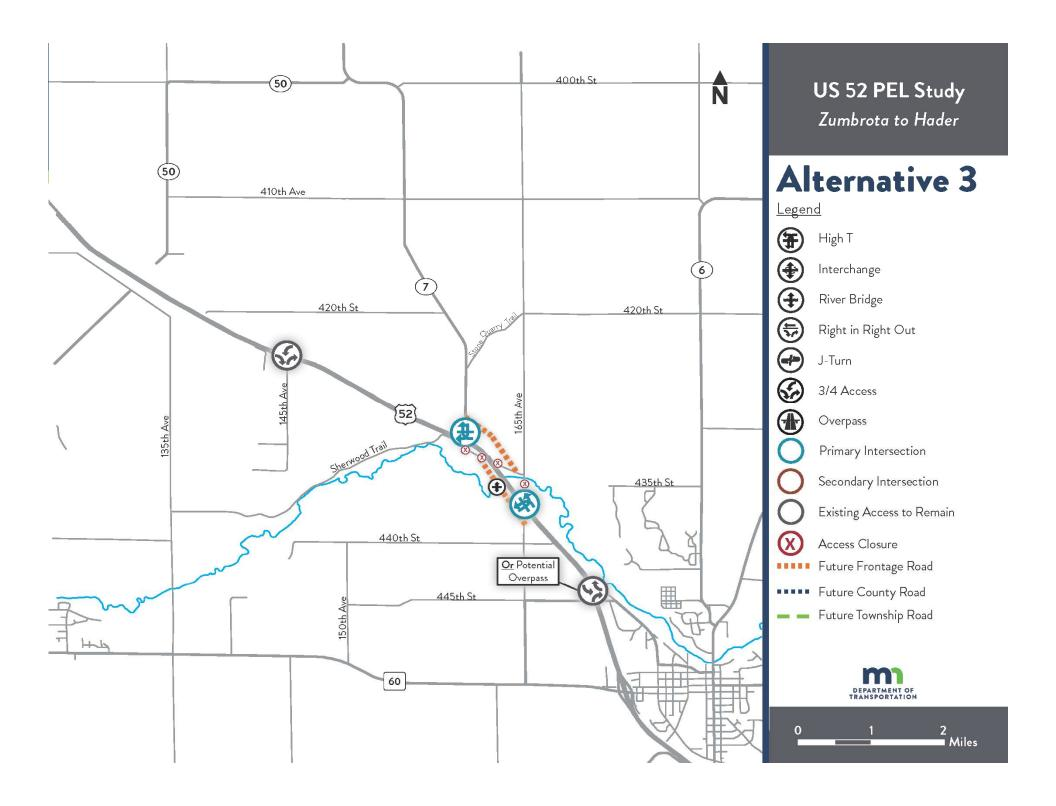


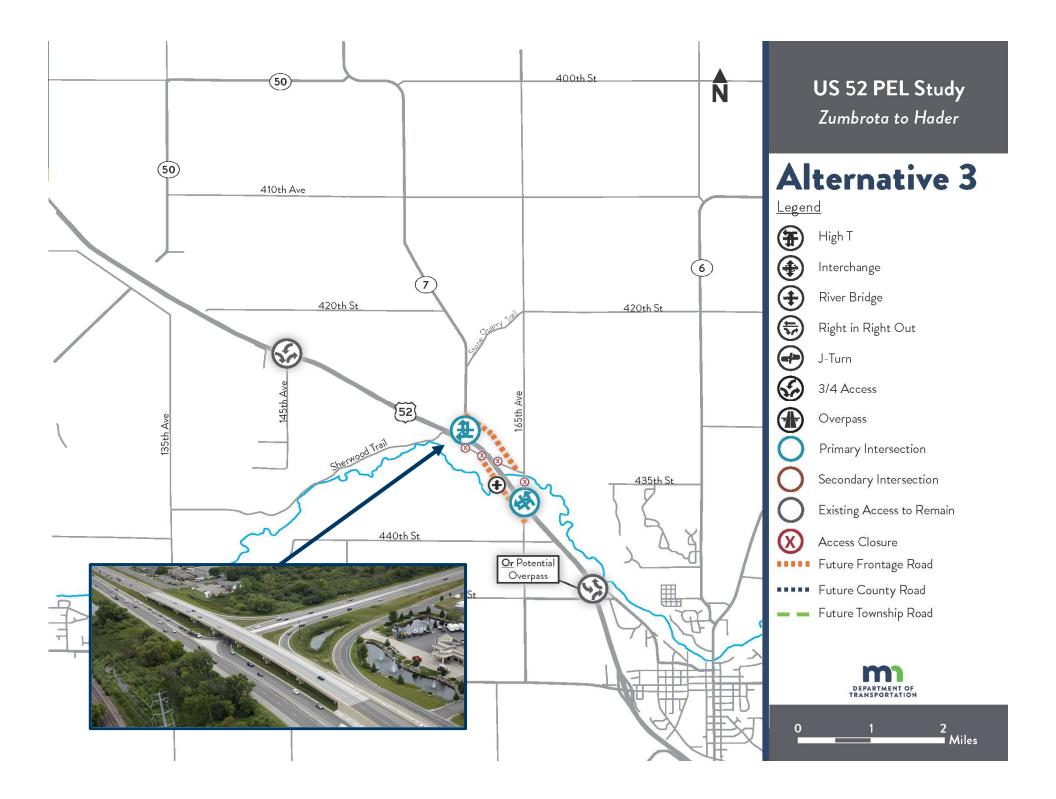






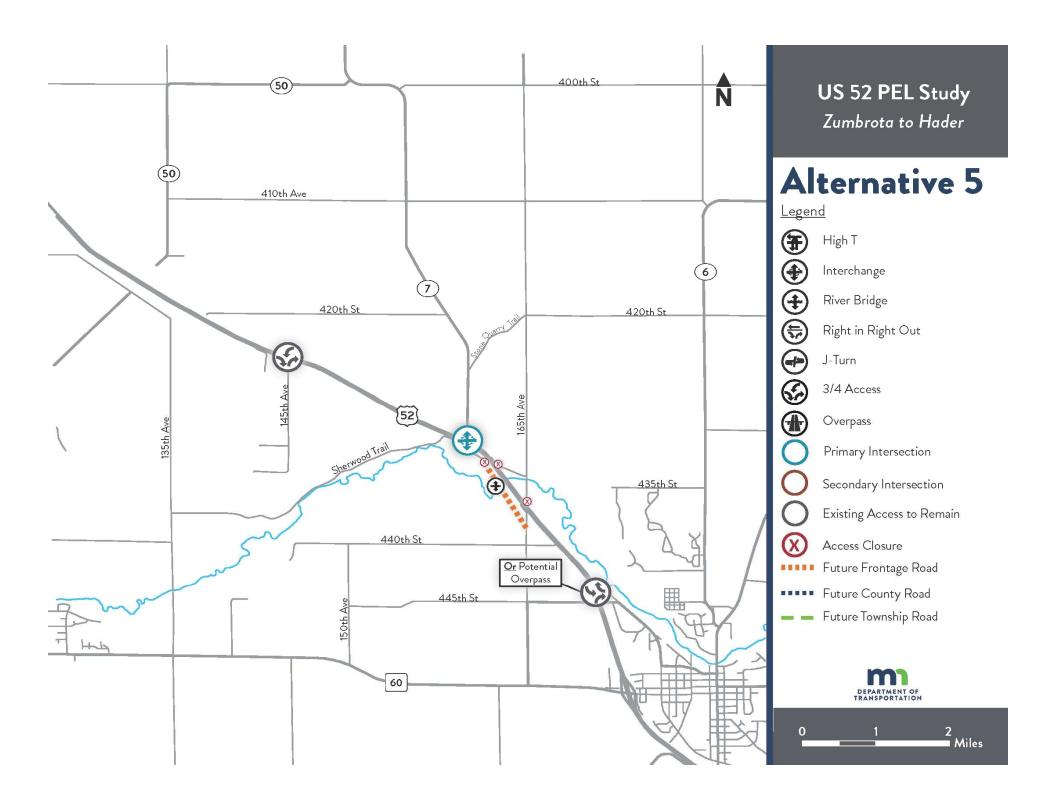


























Corridor Wide Alternatives

Widened Shoulders

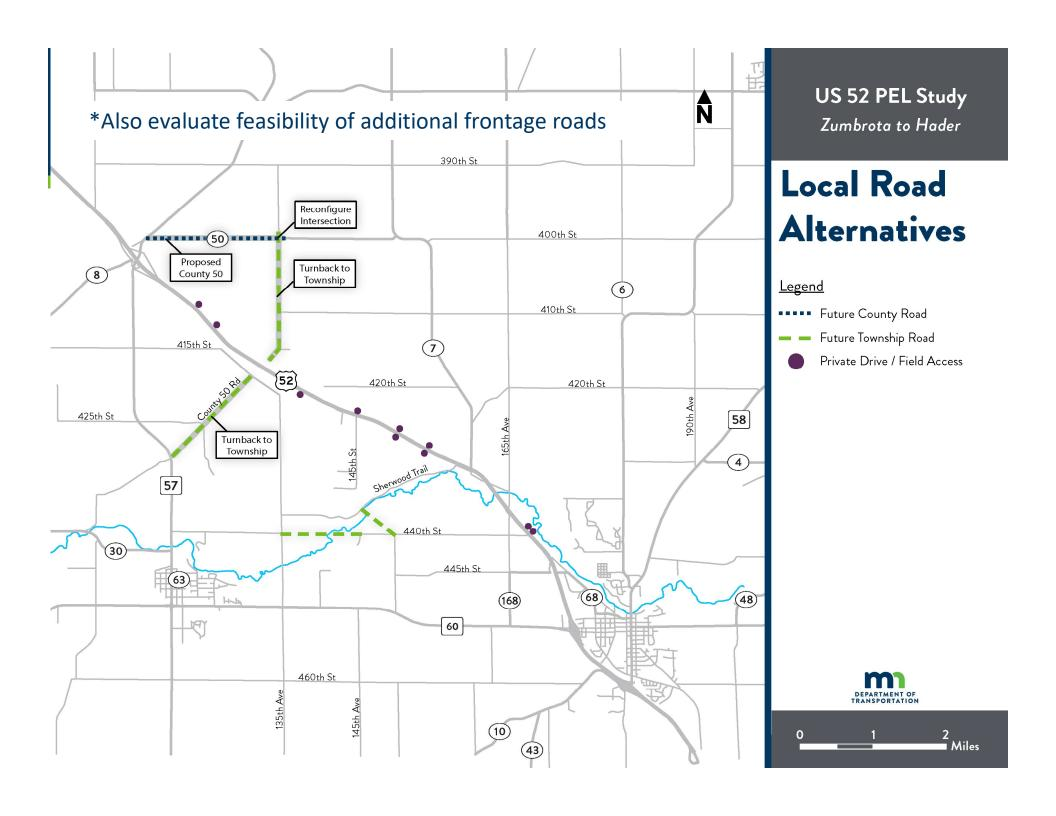


AASHTO Strategic Highway Safety Plan

Accel/Decel Lanes



Hwy 5 and 101 in Chanhassen, MN



Next Steps

- Alternatives Evaluation Summer 2023
- Next Public Open House Fall/Winter 2023
- Final Study Wrap up Early 2024

How to Stay Involved

Visit the Study Website
 https://talk.dot.state.mn.us/hwy-52-hader-zumbrota-study

• Contact:

Cindy Morgan Tom Austin

Public Engagement Coordinator Project Manager

<u>Cindy.Morgan@state.mn.us</u> <u>Tom.Austin@state.mn.us</u>

507-286-7635 507-286-7559