

Goodhue County Board of Adjustment Government Center- Board Room 509 West 5th St, Red Wing MN 55066

Call Meeting To Order

Approval Of Current Agenda

Approval Of Previous Month's Meeting Minutes

1. September 24, 2018 Draft Meeting Minutes

Documents:

#### MINUTES\_SEPTEMBER2018BOA\_DRAFT.PDF

Conflict/Disclosure Of Interests

PUBLIC HEARING: Request For Variance To Feedlot Setback Requirements And Request For Variance To Quarter-Quarter Density Restrictions

Daniel Elioff (owner). Request for variance to feedlot setback requirements to allow a new home to be constructed less than 1000 feet or 94% odor annoyance-free rating from an existing registered feedlot and request for variance to A2 density requirements to allow an additional dwelling to be located in an occupied quarter-quarter section. Parcel 41.017.0800. TBD HWY 56 BLVD Cannon Falls, MN 55009. NE ¼ of SE ¼ and the SW ¼ of NE ¼ in Sect 17, Twp 112, Range 18 in Stanton Township. A2 zoned district.

Documents:

#### BOAPACKET\_ELIOFF\_REDACTED.PDF

PUBLIC HEARING: Request For Variance To Allow Wedding Barn Event Center Hours To Extend Beyond 10:00 PM

Kevin Riester (owner). Request for Variance to Non-Agricultural Uses Associated with Agri-tourism performance standards requiring inside activities be concluded by 10:00 PM to allow a proposed Wedding Barn Event Center to operate until 11:30 PM. Parcel 34.002.0900. 29065 Flower Valley RD Red Wing, MN 55066. Part of the E½ of the SW ¼ of Sect 02 Twp 112 Range 14 in Hay Creek Township. A2 Zoned District.

Documents:

BOAPACKET\_RIESTER\_REDACTED.PDF

Staff Updates

Other-Discussion

Adjourn

Anyone interested is invited to attend. Agenda items may be subject to change.

# **Goodhue County Land Use Management**

Goodhue County Government Center \* 509 West Fifth Street \* Red Wing \* Minnesota \* 55066 \*
 Building \* Planning \* Zoning \* Telephone: 651/385-3104 \* Fax: 651/385-3106 \*

### BOARD OF ADJUSTMENT GOODHUE COUNTY, MN September 24<sup>th</sup>, 2018 MEETING MINUTES

The meeting of the Goodhue County Board of Adjustment was called to order at 5:30 PM by Chair Ellingsberg in the Goodhue County Government Center Board Room in Red Wing, MN.

#### **Roll Call**

Commissioners Present: Mike Hinsch, Darwin Fox, Rich Ellingsberg, Dan Knott, Bob Benson

Staff Present: Zoning Administrator Lisa Hanni, Zoning Administrator Mike Wozniak, Zoning Assistant Ryan Bechel, Zoning Assistant Abby Breyfogle

#### 1. Approval of Agenda

<sup>1</sup>Motion by **Fox**, and seconded by **Hinsch** to approve the meeting agenda **Motion carried 5:0** 

#### 2. Approval of Minutes

Chair Ellingsberg suggested a time change to August minutes by changing the end time to 5:55 pm.

<sup>2</sup>Motion by **Benson** and seconded by **Fox** to approve the previous month's meeting minutes with the time change.

Motion carried 5:0

#### 3. Conflict of Interest/Disclosure

There were no reported conflicts of interest.

#### 4. Public Hearings:

**PUBLIC HEARING:** Bruce's Backhoe Service Inc. (Applicant) and Paul Shaw (Owner). Request for variance to Subsurface Sewage Treatment System (SSTS) setback standards to allow a septic system soil treatment area to be constructed less than 10 feet from a property line and less than 20 feet from a structure. Parcel 34.019.3900. 31651 HWY 58 BLVD, Red Wing, MN 55066. Part of the NW¼ of the SW¼ Sec 19, Twp 112, Range 14, in Hay Creek Township. A2 Zoned District.

The applicant Bruce's Backhoe Service was present to represent the application.

Ryan Bechel (Bechel) presented the staff report and summarized the request.

No questions for staff.

#### Chair Ellingsberg opened the Public Hearing.

No one spoke for or against the request.

After Chair Ellingsberg asked three times for comments it was moved by Hinsch and seconded by Fox to close the public hearing.

Motion carried 5:0

# <sup>3</sup>Motion by Commissioner Benson, seconded by Commissioner Fox, for the Board of Adjustment to:

- adopt the staff report into the record;
- adopt the findings of fact;
- accept the application, testimony, exhibits, and other evidence presented into the record; and

**APPROVE** the request for a variance to Subsurface Sewage Treatment System (SSTS) setback standards to allow a septic system soil treatment area to be constructed less than 10 feet from a property line and less than 20 feet from a structure.

Commissioner Fox commented he appreciates staff coming up with the only option applicable and he is glad that all possible options were explored.

### BOARD OF ADJUSTMENT GOODHUE COUNTY, MN September 24<sup>th</sup>, 2018 MEETING MINUTES

Hanni stated staff works with contractors closely in looking for the best option for the landowners.

#### **Motion carried 5:0**

**PUBLIC HEARING:** Jason Kjos (Owner). Request for variance to Subsurface Sewage Treatment System (SSTS) setback standards to allow a septic system soil treatment area to be constructed less than 20 feet from a structure. Parcels 32.230.0150 and 32.230.0161. 32574 361st AVE, Lake City, MN 55041. Lot 5 and S½ of Lot 6 in Block 3 of Lakeview Heights Plat located in Sec 30, Twp 112, Range 12, in Florence Township. R1 Zoned District.

The Applicant (Jason Kjos) was not present.

Ryan Bechel (Bechel) presented the staff report and summarized the request.

#### **Chair Ellingsberg opened the Public Hearing.**

No one spoke for or against the request.

After Chair Ellingsberg asked three times for comments it was moved by Hinsch and seconded by Benson to close the public hearing.

Motion carried 5:0

# <sup>4</sup>Motion by Commissioner Benson, seconded by Commissioner Hinsch, for the Board of Adjustment to:

- adopt the staff report into the record;
- adopt the findings of fact;
- accept the application, testimony, exhibits, and other evidence presented into the record; and

**APPROVE** the request for variance to Subsurface Sewage Treatment System (SSTS) setback standards to allow a septic system soil treatment area to be constructed less than 20 feet from a structure.

Parcels 32.230.0150 and 32.230.0161. 32574 361<sup>st</sup> AVE, Lake City, MN 55041. Lot 5 and S½ of Lot 6 in Block 3 of Lakeview Heights Plat located in Sec 30, Twp 112, Range 12, in Florence Township. R1 Zoned District.

#### Motion carried 5:0

#### 5. Other-Discussion

Lisa Hanni introduced Dan Knott, the newest BOA member. She stated the other seat will hopefully be filled soon. She re-introduced Abby Breyfogle as the newest staff member. She continued that staff is looking at changing the ordinance so that SSTS setbacks to the property lines can be done administratively.

Lisa stated that Ryan is somewhat of an expert on septic systems and that even though approval goes through the environmental health department, Ryan can answer a lot of questions for staff.

Lisa stated that the November 19 meeting will be a joint meeting with PAC. She stated that we will start the BOA meetings at 5:30 PM, then PAC, and then townships come in later come in about conservation subdivision options for adding more homes.

Discussion about possible October BOA and PAC meetings.

#### 6. Adjourn

<sup>5</sup>Motion by Hinsch seconded by Fox to adjourn the Board of Adjustment meeting at 5:46 PM.

#### **Motion carried 5:0**

Respectfully submitted,

### BOARD OF ADJUSTMENT GOODHUE COUNTY, MN September 24<sup>th</sup>, 2018 MEETING MINUTES

### Abby Breyfogle, Recording Secretary

#### **MOTIONS**

 $^{\mathbf{1}}$  APPROVE the meeting agenda. Motion carried 5:0

<sup>&</sup>lt;sup>2</sup> APPROVE the previous meeting's minutes. Motion carried 5:0

<sup>&</sup>lt;sup>3</sup> APPROVE the variance request to SSTS setback standards to allow a septic system soil treatment area to be constructed 10 feet from structures. Motion Carried 5:0

<sup>&</sup>lt;sup>4</sup> APPROVE the variance request to SSTS setback standards to allow a septic system soil treatment area to be constructed less than 20 feet from a structure. Motion Carried 5:0

<sup>&</sup>lt;sup>5</sup> ADJOURN, Motion carried 5:0

# Goodhue County Land Use Management

Goodhue County Government Center | 509 West Fifth Street | Red Wing, Minnesota 55066

Lisa M. Hanni, L.S. Director

Building | Planning | Zoning Telephone: 651.385.3104

Fax: 651.385.3106



County Surveyor / Recorder

Environmental Health | Land Surveying | GIS Telephone: 651.385.3223

Fax: 651.385.3098

**To:** Board of Adjustment **From:** Land Use Management **Meeting Date:** October 22, 2018 **Report date:** October 12, 2018

**PUBLIC HEARING:** Daniel Elioff (owner). Request for variance to feedlot setback requirements to allow a new home to be constructed less than 1000 feet or 94% odor annoyance-free rating from an existing registered feedlot and request for variance to A2 density requirements to allow an additional dwelling to be located in an occupied quarter-quarter section. Parcel 41.017.0800. TBD HWY 56 BLVD Cannon Falls, MN 55009. NE ¼ of SE ¼ and the SW ¼ of NE ¼ in Sect 17, Twp 112, Range 18 in Stanton Township. A2 zoned district.

#### **Application Information:**

Applicant: Daniel Elioff (owner).

Address of zoning request: TBD HWY 56 BLVD Cannon Falls, MN 55009

Parcel: 41.017.0800

Abbreviated Legal Description: NE ¼ of SE ¼ and the SW ¼ of NE ¼ in Sect 17, Twp 112, Range 18

in Stanton Township.

Township Information: Stanton Township approved a quarter-quarter density variance request for the property on January 10, 2017. Stanton Township does not administer a feedlot ordinance.

Zoning District: A2 (General Agriculture District)

#### **Attachments and Links:**

Site Map

Goodhue County Zoning Ordinance: http://www.co.goodhue.mn.us/DocumentCenter/View/2428

#### **Background:**

The applicant owns a parcel of land located in the NE  $\frac{1}{4}$  of the SE  $\frac{1}{4}$  and the SW  $\frac{1}{4}$  of the NE  $\frac{1}{4}$  of Section 17 of Stanton Township. As an A2 zoned district, section 03 allows a maximum dwelling density of 12 dwellings with the stipulation that there be no more than 1 dwelling per each quarter-quarter section (40 acres). Dwelling density is available as there are currently only 11 dwellings in the section. The applicant desires to build a dwelling in the SE  $\frac{1}{4}$  of the SW  $\frac{1}{4}$  which is occupied by an existing dwelling.

The NE ¼ of SE ¼ of Section 17 does not have a dwelling. Building a dwelling in this open quarter-quarter would involve constructing a driveway at least 1800–2000 feet in length. The applicant has indicated that two bogs would need to be crossed to access a potential dwelling site and that each crossing would need culverts and approximately 100 feet of bridge would be required. Such a project may trigger the need for a wetlands review as well.

The property located immediately north of Mr. Elioff's property is owned by Larry Kuehn. Mr. Keuhn has a dwelling and operates a business on the premises (Kuehn's Crane Service). Mr. Kuehn's property has a current feedlot registration for approximately 6 animal units although it is unclear if any animals are currently being kept on the property. A 24-foot x 24-foot shed was constructed in the late 1970's to house animals. New dwellings are required to be setback 1000 feet or 94% odor annoyance-free rating from existing registered feedlots. The applicant is requesting a variance to allow the proposed dwelling to be constructed 500 feet from the existing registered feedlot.

#### **Variance Standards:**

Variances shall only be permitted when they are in harmony with the general purposes and intent of the Goodhue County Zoning Ordinance and when consistent with the adopted comprehensive plan. Variances may be granted when the applicant establishes "practical difficulties" exist in complying with the existing official controls. Practical difficulties mean the applicant proposes to use the property in a reasonable manner not permitted by an official control, the plight of the landowner is due to circumstances unique to the property not created by the landowner, and the variance, if granted, will not alter the essential character of the locality. Economic considerations alone do not constitute practical difficulties.

#### **Draft Findings of Fact:**

#### 1) Harmony with the general purposes and intent of the official control:

- The purpose of the A2 district is to maintain and conserve agricultural investment and prime agricultural farmland. This district has a higher density of dwellings than the A1 district and intended for dispersed less intense agricultural areas.
- The A2 district allows 12 dwellings per section. Section 17 currently has 11 dwellings leaving 1 dwelling site available.
- The purpose of the 1 dwelling for every quarter-quarter is to disperse the dwelling sites throughout the section so one dwelling has little effect on neighboring dwellings. The proposed placement of the new dwelling should have little effect on the nearest dwelling (Larry Keuhn) which is located approximately 800 feet north of the proposed dwelling site.

#### 2) The variances request is consistent with the adopted Comprehensive Plan:

- The Comprehensive Plan prioritizes agricultural land uses over dwellings to protect farmland and decrease conflict between residential and agricultural uses. The proposed dwelling site is not likely to disrupt any agricultural land as this parcel is not conducive for row-crop farming. Although agriculture is considered a primary use of property within the A-2 Agriculture Zone, it appears that agricultural use of the Kuehn property is accessory to the principal use of the property as a dwelling site and location of the Kuehn's Crane Service business.
- 3) There are "practical difficulties" in complying with the official control (the applicant proposes to use the property in a reasonable manner not permitted by an official control, the plight of the landowner is due to circumstances unique to the property not created by the landowner, and the variance, if granted, will not alter the essential character of the locality):
  - The property comprises approximately 50 acres.
  - The Applicant's request to for variance to the quarter-quarter density requirement is reasonable as a building site in the SW ¼ of the NE ¼ is more accessible than locating a dwelling site on the NE ¼ of the SE ¼ of the applicant's parcel.
  - Constructing a dwelling site in the back 40 acres located on the NE ¼ of the SE ¼ would require a long driveway that would could multiple bogs/wetlands as well as possibly shutting down the snowmobile trail that runs through the property.
  - Constructing a dwelling in the SW ¼ of the NE ¼ would limit impacts on the existing drainage patterns and water resources.
  - The request for variance appears unlikely to alter the essential character of the locality.

# 4) No variance may be granted that would allow any use that is not allowed in the zoning district in which the subject property is located.

As an A2 zoned district, section 03 allows a maximum dwelling density of 12 dwellings with the stipulation that there be no more than 1 dwelling per each quarter-quarter section. Dwelling density is available as there are currently only 11 dwellings in the section. The applicant's requests do not constitute a use variance.

The draft Findings of Fact shall be amended to reflect concerns conveyed at the Board of Adjustment meeting and public hearing.

The Board should specify the facts and reasons that are the basis of the Board's determination. In granting a variance, the Board of Adjustment may impose conditions directly related to, and bearing a rough proportionality with, the impact(s) created by the variance.

#### **Staff Recommendation:**

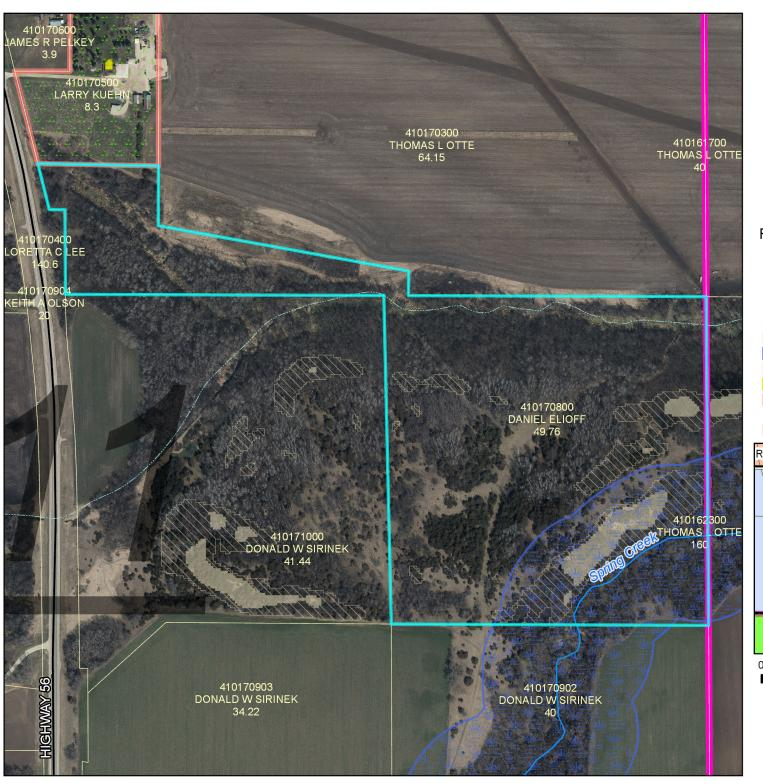
- adopt the staff report into the record;
- adopt the findings of fact;
- · accept the application, testimony, exhibits, and other evidence presented into the record; and

**APPROVE** the request for variance to feedlot setback requirements to allow a new home to be constructed 500 feet from an existing registered feedlot and **APPROVE** the request for variance to A2 density requirements to allow an additional dwelling to be located in the SW ¼ of the NE ¼ of Section 17, Township 112, Range 18 in Stanton Township.

Subject to the following condition(s):

1. No dwellings shall be permitted on that portion of Parcel#41.017.0800 located within the SW ½ of the NE ¼ of Section 17, Twp 112, Range 18 in Stanton Township.

Parcel: 41.017.0800 located at TBD HWY 56 BLVD Cannon Falls, MN 55009 NE ¼ of SE ¼ and the SW ¼ of NE ¼ in Sect 17, Twp 112, Range 18 in Stanton Township



## **BOARD OF ADJUSTMENT**


Public Hearing September 24, 2018

Jason Kjos R1 Zoned District

Parcel # 32.230.0150 & 32.230.0161 Lot 5 and S1/2 of Lot 6 in Block 3 of Sec 30 Twp 112 Range 12 Florence Township

Request for Variance to SSTS setback requirements to allow septic system less than 20 feet from a structure

#### Legend





DATA DISCLAIMER: Goodhue County assumes NO liability for the accuracy or completeness of this map OR responsibility for any associated direct, indirect, or consequential damages that may result from its use or misuse. Goodhue County Copyright 2018.

2016 Aerial Imagery Map Created October, 2018 by Abby Breyfogle

#### APPLICATION FOR

# RECEIVED

# **Variance**

SEP 2 8 2018


# Land Use Management

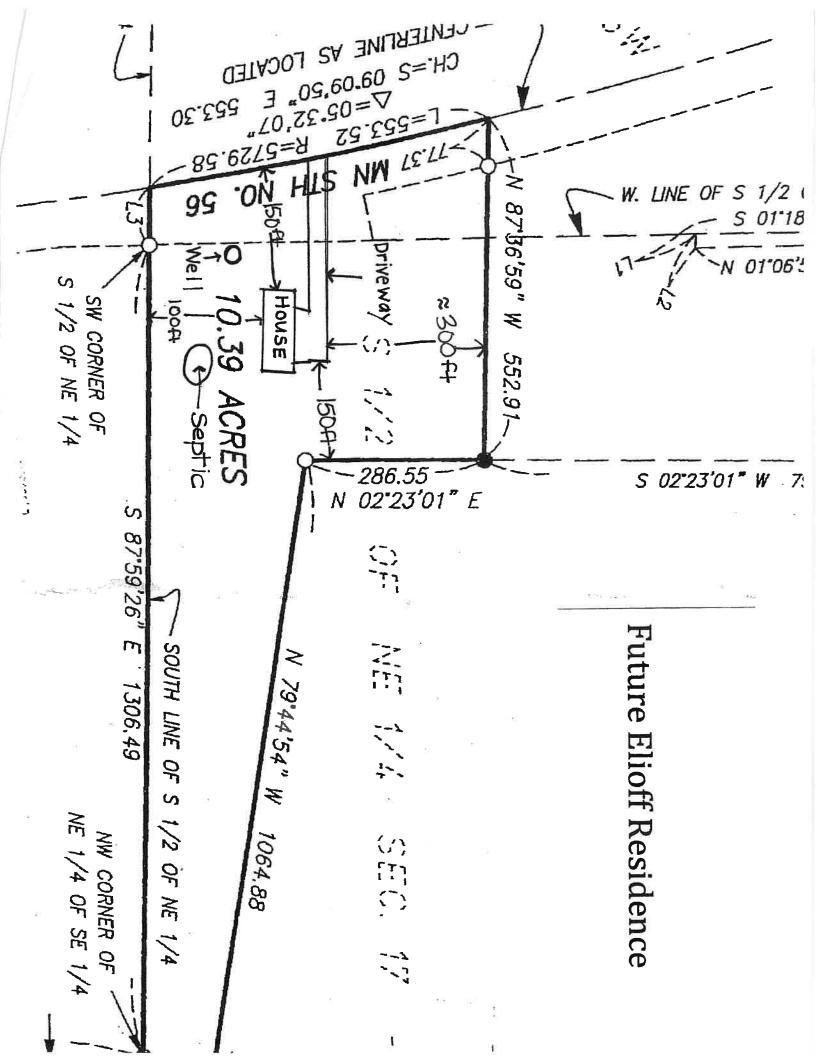
For Staff Use	only
VARIANCE NUMBER:	218-6647
\$350 RECEIPT:	16506 DATE 9.28.18

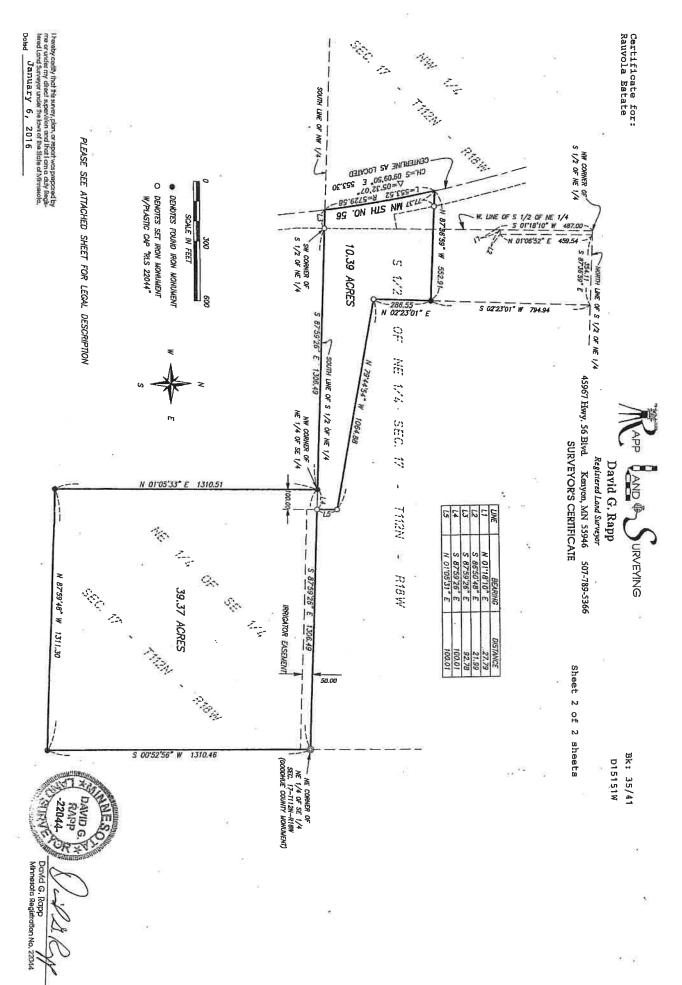
			1.00.1
SITE ADDRESS, CITY, AND STATE			ZIP CODE:
TBD Highway 36			
LEGAL DESCRIPTION:			
	DE 1/4 of SE	1/4	Attached V
PID#: ZONING DISTRICT LOT AREA (SFIA		ST	RUCTURE DIMENSIONS (if applicable)
R41,017.0800 R-1 50 A	teres		56 x 74
APPLICANT OR AUTHORIZED AGENT'S NAME		Terms a laborate trans-	
Daniel Elioff Jennifer	El:097-950	77/0 E012	
APPLICANTS ADDRESS:	Eliott (De	TEI EPHONE:	V O I I I I I I I I I I I I I I I I I I
206 12th St		1	
		-	
farmington MN 55024			
		L	
PROPERTY OWNER'S NAME:			
Same as Above 🗸			
PROPERTY OWNER'S ADDRESS:		TELEPHONE:	
		EMAIL:	
CONTACT FOR PROJECT INFORMATION:			
Same as Above			
ADDRESS:		TELEPHONE:	
		EMAIL:	
	CURRENT OR PREVIOUS US	35:	
VARIANCE REQUESTED TO: (check all that apply)	17	0 1	
☐Road Right-Of-Way Setbacks ☐% Lot Coverage	PROPOSEDUSE:	and	
Property Line Sethacks PRIntf Sothacks		L	
Property Line Setbacks  500 ft of feed bot.	Home stea		DATE FILED:
☐ Height Limits ☐ Shoreland Setbacks	BOILDING AFFEICATION FEI	(Inled)	DATE FILED.
I at Mighth 8 for Assa			
Lot Width &/or Area Other (specify)			
Subdivision Regulations 1000 ff sot back of first lot	1		
at 1000 H SOT BANK OF FACE 10.			
TOWNSHIP SIGNATURE:			
By signing this form, the Township acknowledges they are aware of the In no way does signing this application indicate the Township's posit			Attached [
TOWNSHIP OFFICAL'S SIGNATURE	TOWNSHIP OFFICAL'S PRIN		DATE
<u></u>			
by signing below, the applicant acknowledges:  The undersigned is the owner or authorized agent of the o  The information presented is true and correct to the best o  If I am unable to be present at the hearing where my reque  Additional information or applications may be required	f my knowledge.		of Decision via mail.
est and a second			
plicant's Signature: D_ Elly		Date:	9-27-18
1 ~			
nt name: Dan Eliott		(owner or autho	orized agent)

REQUEST SUMMARY
Please cite the Ordinance Article(s) and Section(s) you are requesting a variance from:
Article: 13 Section: Name: Feed 104
Article: 22 Section: Name: 1/4 1/4 Dens. ty
SUPPORTING INFORMATION & JUSTIFICATION You, or your agent, bear the burden of providing information to convince the Board to rule in your favor. Please provide answers to the following questions in the spaces below or in an attached document. You may also attach any additional supporting documentation you desire the board to review.
Discuss your current use of the property and the reason for your variance request:  Current use is recreation. Leason for variance is to build house in a more positical location.
Describe the effects on the property if the variance is not granted:  The Cost of building increases by ~ 40k or more, would  Need to Shut down Snowmobile trail that runs through  property
Describe any unique physical limitations that exist on your property, not generally found on others, which prevent you from complying with the provisions of the current ordinance:  There are 2 bogs that need to be crossed to access the back 40 acres. Each one would need culverts and ~ 100 Ft of bridge
Discuss alternatives you considered that comply with existing standards. If compliant alternatives exist, provide your reasoning for rejecting them:  Trying to purchase more land. Before we bought current property we discussed varioness and were under the impression stanton would be more strict. Brying more land would cause us to be unable to build.
Discuss alternatives you considered that would require a lesser variance. If you rejected such alternatives, provide your reasoning:  Asking neighbors to land swap. Would loose access  to other parts of property.
In your opinion, do you think the granting of your variance request would alter the "essential character" of the neighborhood/area?:  The area we have chosen to build, in our opinion is the least impactful on the essential character of the area.

# Rauvola Sec. 17-112-18







stanton Township

# Goodhue County Land Use Management

Goodhue County Government Center | 509 West Fifth Street | Red Wing, Minnesota 55066

Lisa M. Hanni, L.S. Director

Building | Planning | Zoning Telephone: 651.385.3104 Fax: 651.385.3106



County Surveyor / Recorder

Environmental Health | Land Surveying | GIS Telephone: 651.385.3223

Fax: 651.385.3098

**To:** Board of Adjustment **From:** Land Use Management **Meeting Date:** October 22, 2018 **Report date:** October 12, 2018

**PUBLIC HEARING:** Kevin Riester (owner). Request for Variance to Non-Agricultural Uses Associated with Agri-tourism performance standards requiring inside activities be concluded by 10:00 PM to allow a proposed Wedding Barn Event Center to operate until 11:30 PM. Parcel 34.002.0900. 29065 Flower Valley RD Red Wing, MN 55066. Part of the E½ of the SW ¼ of Sect 02 Twp 112 Range 14 in Hay Creek Township. A2 Zoned District.

#### **Application Information:**

Applicants: Kevin Riester (owner)

Address of zoning request: 29065 Flower Valley RD, Red Wing, MN 55066

Parcel(s): 34.002.0900 and 34.002.0905

Abbreviated Legal Description: Part of the E 1/2 of the SW 1/4 of Sect 02 Wp 112 Range 14 in

Hay Creek Township

Township Information: Hay Creek Township endorsed acknowledgment of the applicant's

request.

**Zoning District: A2 (General Agriculture District)** 

#### **Attachments and Links:**

Application and submitted project summary

Site Map

Goodhue County Zoning Ordinance:

http://www.co.goodhue.mn.us/DocumentCenter/View/2428

#### **Background:**

The applicant (Kevin Riester) renovated a barn and shed on his property to host his wedding. He has since utilized the facilities to host weddings and events for friends and family on a limited basis for the last 7 years. The applicant has applied for a CUP to allow him to host 1 event per weekend from May through October with a proposed maximum occupancy of 300 people. The CUP request will be heard by the Planning Advisory Commission on October 15, 2018.

The Goodhue County Zoning Ordinance (GCZO) Article 11, Section 30 stipulates inside activities must conclude by 10:00 PM for Non-Agricultural Uses Associated with Agri-tourism. The applicant desires a variance to allow inside activities to conclude no later than 11:30 PM on Saturday evenings from May to October to allow his proposed Wedding Barn Event Center to be operationally competitive with similar existing facilities within the County.

#### **Variance Standards:**

Variances shall only be permitted when they are in harmony with the general purposes and intent of the Goodhue County Zoning Ordinance and when consistent with the adopted comprehensive plan. Variances may be granted when the applicant establishes "practical difficulties" exist in complying with the existing official controls. Practical difficulties mean the applicant proposes to use the property in a reasonable manner not permitted by an official control, the plight of the landowner is due to circumstances unique to the property not created by the landowner, and the variance, if granted, will not alter the essential character of the locality. Economic considerations alone do not constitute practical difficulties.

#### **Draft Findings of Fact:**

#### 1) Harmony with the general purposes and intent of the official control:

- The purpose and intent of the GCZO Article 11, Section 30 is to provide the opportunity for the establishment of non-agricultural uses in agricultural districts that are compatible with the rural character of the area while protecting existing neighboring development from potential negative impacts.
- This property has operated as a Wedding venue in the past hosting 2 events per year since the barn was repurposed.

#### 2) The variances request is consistent with the adopted Comprehensive Plan:

- The Goodhue County Comprehensive Plan supports agricultural tourism opportunities that encourage diversification of the rural economy. Furthermore, the Plan supports businesses and uses that, when sited in compatible areas, would not be extraneous nuisances to adjacent landowners.
- Noise generated during events is planned to be confined to the shed and barn to minimize impacts to neighboring properties. The nearest residence is located approximately 550 feet east of the site (Audrey Stumpf).
- The applicant has hosted similar weddings and events for the past 7 years. Goodhue County has not received any official complaints regarding the applicant's previously hosted events.
- Given the applicants nuisance mitigation measures, the applicant's request appears unlikely to be an extraneous nuisance to adjacent landowners.
- 3) There are "practical difficulties" in complying with the official control (the applicant proposes to use the property in a reasonable manner not permitted by an official control, the plight of the landowner is due to circumstances unique to the property not created by the landowner, and the variance, if granted, will not alter the essential character of the locality):
  - Adaptive re-use of an existing barn and associated existing structures to accommodate wedding and/or social events is a reasonable use of the property.
  - Wedding event facilities customarily offer guests the opportunity to conclude later than 10:00 PM. The variance would allow the applicant's proposed Wedding Barn Event Center to offer hours that are competitive with similar event facilities currently operating within Goodhue County.
  - Adjacent land uses include undeveloped woodlands, low-density residential and rowcrop agriculture. The request for variance appears unlikely to alter the essential character of the locality.

- 4) No variance may be granted that would allow any use that is not allowed in the zoning district in which the subject property is located.
- Non-Agricultural uses associated with Agri-Tourism are permissible as Conditionally Permitted Uses in the A2 District.

The draft Findings of Fact shall be amended to reflect concerns conveyed at the Board of Adjustment meeting and public hearing.

The Board should specify the facts and reasons that are the basis of the Board's determination. In granting a variance, the Board of Adjustment may impose conditions directly related to, and bearing a rough proportionality with, the impact(s) created by the variance.

#### **Staff Recommendation:**

- adopt the staff report into the record;
- adopt the findings of fact;
- accept the application, testimony, exhibits, and other evidence presented into the record; and

**Approve** the variance request to Non-Agricultural Uses Associated with Agri-tourism performance standards requiring inside activities be concluded by 10:00 PM to allow a proposed Wedding Barn Event Center to operate until 11:30 PM.

Parcels 34.002.0900 and 34.002.0905. Located at 29065 Flower Valley RD, Red Wing, MN 55066.

Part of the E½ of the SW ¼ of Sect 02 Twp 112 Range 14, in Hay Creek Township.



## **Board of Adjustment**

Public Hearing October 22, 2018

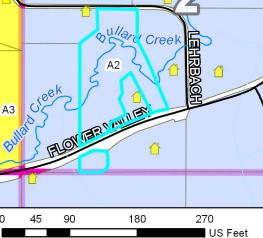
Kevin Riester A2 Zoned District

Parcel # 34.002.0900 E½ SW¼ of S 2 T112 R14 in Hay CreekTownship

Variance request to allow Wedding Barn Event Center hours until 11:30 PM

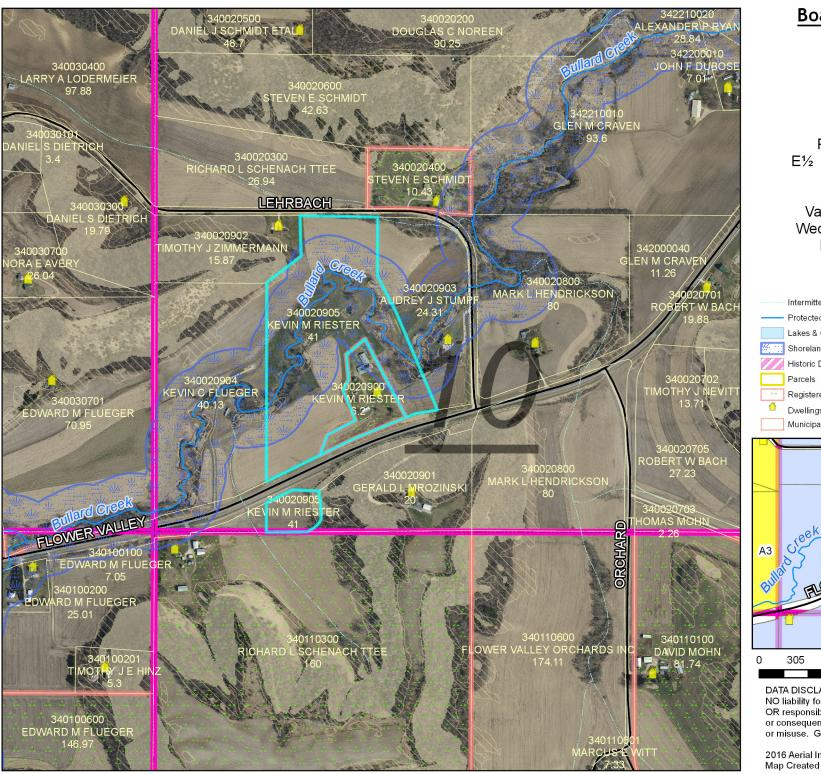
#### Legend





DATA DISCLAIMER: Goodhue County assumes NO liability for the accuracy or completeness of this map OR responsibility for any associated direct, indirect, or consequential damages that may result from its use or misuse. Goodhue County Copyright 2018.

2016 Aerial Imagery Map Created October, 2018 by Ryan Bechel



## **Board of Adjustment**

Public Hearing October 22, 2018

Kevin Riester A2 Zoned District

Parcel # 34.002.0900 E½ SW¼ of S 2 T112 R14 in Hay CreekTownship

Variance request to allow Wedding Barn Event Center hours until 11:30 PM

#### Legend





DATA DISCLAIMER: Goodhue County assumes NO liability for the accuracy or completeness of this map OR responsibility for any associated direct, indirect, or consequential damages that may result from its use or misuse. Goodhue County Copyright 2018.

2016 Aerial Imagery Map Created October, 2018 by Ryan Bechel

### APPLICATION FOR

# **Variance**

Print name: KEVIN RIESTER

For Staff Use only	
VARIANCE NUMBER	
\$350 RECEIPT#	DATE

SITE ADDRESS, CITY, AND STATE					ZIP CODE
29065 FLOWE	R VALLEY	TRL, RED I	WINK WY		55066
PID#: 2	ONING DISTRICT LOT AREA ISF	FACRES)   LOT DIMENSIONS:		STRUCTUREDIA	Attached = Attached = MENSIONS (if applicable)
340020900	6			100'×40'	sHEQ 40'x60'B
APPLICANT OR AUTHORIZED AGENT'S NAME					
KEVIN RIESTE	R				
29065 FLOWER	VALLOY TRE				
RED WING, MI					
12617	23066				
PROPERTY OWNER'S NAME:					J
ame as Above					
PROPERTY OWNER'S ADDRESS			TELEPHONE:		
			EMAIL:		
CONTACT FOR PROJECT INFORMATION					
ame as Above					
ADDRESS			TELEPHONE		
			EMAIL.		
			LWAIL		
VARIANCE REQUESTED TO: (	thack all that apply)	CURRENT OR PREVIOUS U			
Road Right-Of-Way Setbacks		STORAGE	SHED + BA	RN	
		PROPOSEDUSE:			
Property Line Setbacks	☐Bluff Setbacks	EVENT			
Height Limits	Shoreland Setbacks	BUILDING APPLICATION PE	EXISTING		FILED:
Lot Width &/or Area	Mother (specify)	STRUCTO		~ /	11.718
Subdivision Regulations					
TOWNSHIP SIGNATURE By signing this form, the Township act	enoulodaes they are aware of	the Applicant's variance			
no way does signing this application	n indicate the Township's posi	ition on the variance requ	iest.		Attached
TOWNSHIP OFFICAL'S SIGNATURE	() 0	TOWNSHIP OFFICAL'S PRIM	~ 1 - 1 K		DATE
1100g Dan		11/100/141	- Schilling	<del>\</del>	9-12-18
signing below, the applicant ac The undersigned is the owner		owner of this property.	_	)	
The information presented is to	rue and correct to the best o	of my knowledge.			
If I am unable to be present at t Additional information or app	he hearing where my requi lications may be required	est is acted upon, I agr	ee to accept the Not	ice of Decision	on via certified mail.
					3
licant's Signature:	The		Data	9/11	/18
			17816	/	/

\_\_\_\_ (owner or authorized agent)

Hease cite the Ordin	IARY							
	iance Article(s) ai	nd Section(s) you	a are requesti	ng a varianci	efrom:			
11 Sec.	tion 30 No	ame:						
1 1 1 1 1 1 1 1 1 1 1 1 1 1 1 1 1 1 1	tion	ame						
TUPPORTING IN You, or your agent, b the following question documentation you o	ear the burden of ons in the spaces b	f providing inforr below or in an att	mation to conv					ers to
Discuss your current	t use of the prope	erty and the reaso	on for your va	iriance reque	est:			
CURRENTI			-	-		RAGE	AND	
A COUPL	EVEN	TS EN	ب ب	AR.	I JUS	T WANT	TO	60
THROUGH								
NO ISSUE	5 10	THE FU	TURE.	BASIC	ALLY	WE AR	E LOC	KING
Describe the effects	on the property i	of the variance is	not granted:	e even	, , , , , , , , , , , , , , , , , , ,	457 011	11	. >0 bu
	HOSTE							7
YEARS, WE								
FNOT		> THE				ME NO	2 LD C	, hiTua
TO USE	THE PA	ICILITY F	or so	robbe	1.			
Describe any unique				ty, not gener	ally found on	others, which pre	event you fro	m
complying with the	provisions of the			71001	T45	Pager	7 ~ Y A	20
BUILDING		SET	C et al.				EVEN	
5012011 0	7 11-0		<u> </u>		40 ESC		EVEN	) / 1
Discuss alternatives	you considered !	that comply with	existing stan	idards. If con	npliant alterna	tives exist, provi	de your reaso	ning
air rejecting them:								
air rejecting them:								
air rejecting them:								% 
nar rejecting them:								
Discuss alternatives	you considered	that would requi	re a lesser vai	riance. If you	ı rejected such	alternatives, pro	vide your	
Discuss alternatives	you considered (	that would requi	re a lesser vai	riance. If you	rejected such	alternatives, pro	vide your	
Discuss alternatives	you considered	that would requi	re a lesser vai	riance. If you	ı rejected such	alternatives, pro	vide your	
Air rejecting them:  Liscuss alternatives reasoning:	you considered (	that would requi	re a lesser vai	riance. If you	rejected such	alternatives, pro	vide your	
Discuss alternatives								
Piscuss alternatives reasoning:  In your opinion, do neighborhood/area?	you think the gra	anting of your va	riance reques	st would alte	r the "essentia	character" of the	2	
Discuss alternatives easoning: ta your opinion, do reighborhood/area?	you think the gra : ! OT TH	anting of your va	rriance reques	st would alte	r the "essentia ご い い	character" of the	a THÉ	

THANKS

NEIGHBORS.