

BOARD OF COMMISSIONERS AGENDA

COUNTY BOARD ROOM
GOVERNMENT CENTER, RED WING

JULY 7, 2020 9:00 A.M.

VIRTUAL MEETING NOTICE

"Due to concerns surrounding the spread of COVID-19, it has been determined that in-person meetings or meetings conducted under Minn. Stat. 13D.02 a are not practical or prudent. Therefore, meetings that are governed by the Open Meeting Law will temporarily be conducted by telephone or other electronic means pursuant to Minn. Stat. 13D.021."

"The Goodhue County Board of Commissioners will be conducting a County Board Meeting pursuant to this section on July 7, 2020 at 9:00 a.m. in the County Board Room. The County Administrator and/or County Attorney will be present at the meeting location. All County Commissioners attending will appear by telephone or other electronic means. The public may monitor the meeting from a remote site by logging into https://global.gotomeeting.com/join/558677213 or calling 1 877 309 2073 beginning at 8:50 a.m. or any time during the meeting." Access Code: 558-677-213

Pledge of Allegiance

Disclosures of Interest

Review and approve the previous board meeting minutes.

Documents:

June 16, 2020.pdf

Review and approve the county board agenda

Review and approve the following items on the consent agenda:

Approve Award of HSIP Chevron Sign Contract S.P. 025-070-013.
 Documents:

Award HSIP Chevrons SP 025-070-013.pdf

2. Approve Final of 2020 Traffic Marking Contract.

Documents:

Final 2020 Traffic Marking.pdf

3. Approve 2019-2020 New Liquor License Applications

Documents:

2019-20 New Liquor Applications.pdf

4. Approve Renewal of 3.2% Malt Liquor License 2020-2021.

Documents:

Renewal 3.2 Malt Liquor Licenses.pdf

Finance Director's Report

1. Final Approval of Property Tax Abatement of Penalty Program Applicants.

Documents:

Final Approval of Property Tax Abatement of Penalty Program Applicants 7-7 (002).pdf

2. Finance Director Report: CARES Act - Elections

Documents:

CARES Act - Elections.pdf

Land Use Management Director's Report

 CONSIDER: CUP Request for Commercial/Industrial Use Primarily Intended to Serve the Ag. Community

Request for CUP, submitted by Carl Fox (Applicant) and Aaron Witmer (Owner), to operate a milker equipment parts and equipment storage, repair and sales business in the A-3, Urban Fringe District. Parcel 47.030.1600. TBD HWY 58 BLVD, Zumbrota, MN 55992. Part of the E ½ of the NW ¼ of Section 30 TWP 110 Range 15 in Zumbrota Township.

Documents:

CBPacket_Fox.pdf

2. CONSIDER: CUP Request for Feedlot Expansion (Dicke)

Request for CUP, submitted by Dale Dicke (owner/operator), for expansion of an existing Feedlot above 500 Animal Units and construction of an animal waste storage pit exceeding 500,000 gallons.

Documents:

CBPacket_Dicke.pdf

3. County Ditch 1 Update

Documents:

Ditch1-July2020.pdf

Human Resource Director's Report

1. July 7, 2020 Personnel Committee Report.
Personnel Committee Packet

Sheriff's Reports

1. COPS Grant Award

Documents:

COPS Grant Award.pdf

For Your Information

1. Project Status Report.

Documents:

Project Status Report 07Jul20.pdf

2. Personnel Committee Minutes, June 16, 2020.

Documents:

Minutes 06.16.2020 Personnel Committee.pdf

3. June Staffing Report.

Documents:

June Staffing Report.pdf

County Board Committee Reports

New and Old Business

Review & Approve County Claims

Documents:

County Claims 7-7-20.pdf

ADJOURN

BOARD OF COMMISSIONERS' PROCEEDINGS, GOODHUE COUNTY, MN JUNE 16, 2020

The Goodhue County Board of Commissioners met on Tuesday, June 16, 2020, at 9:00 a.m. by virtual meeting with the County Administrator appearing from the County Board Room of the Government Center, Red Wing, MN with Commissioners Anderson, Majerus, Nesseth, Drotos and Flanders all present and appearing by virtual meeting.

C/Drotos asked if there were any disclosures of interest. There were none.

- Moved by C/Nesseth, seconded by C/Anderson, and carried to approve the June 2, 2020, County Board Minutes.
- Moved by C/Flanders, seconded by C/Nesseth, and carried to approve the June 16, 2020, County Board Agenda.
- Moved by C/Nesseth, seconded by C/Majerus, and carried to approve the following items on the consent agenda as amended:

C/Nesseth requested to discuss item #5. Approve Solid Waste Hauler Agreements.

- 1. Approve the 2020 Boat & Water Safety Grant Agreement.
- 2. Approve the SEMNECB 911 grant allocation for the GIS update.
- 3. Approve HSIP Lighting Project Agreement with Goodhue County Co-op Electric.
- 4. Approve SCORE Grant Agreement with MPCA.
- 5.
- 6. Approve WSB Consultants to Design Realignment Project.

Approve Solid Waste Hauler Agreements. C/Nesseth commented that he was pleased to see that the "Incidental Waste" language was added. County Engineer, Greg Isakson, commented that it made sense.

Moved by C/Anderson, seconded by C/Flanders, and carried to approve the Solid Waste Hauler Agreements.

LANDUSE MANAGEMENT DIRECTOR'S REPORT

Board of Adjustment Appointments. Staff recommended the board appoint Denny Tebbe to the open Commissioner District 5 Board of Adjustment vacancy. Mr. Tebbe would finish the previous member's appointment for 2020 and will begin his first three year term January 1, 2021. Commissioner District 4 (Jason Majerus) also has a vacant position, however, there was no recommendation at this time.

Moved by C/Nesseth, seconded by C/Majerus, and carried to approve to appoint Denny Tebbe to Commissioner District 5 Board of Adjustment vacancy to finish the present member's term for 2020, then begin his first of three year term January 1, 2021.

HUMAN RESOURCE DIRECTOR'S REPORT

Personnel Committee Report. The Personnel Committee met on Tuesday, June 16 with the following items on the agenda:

Court Services Director Request for Pay Grade Reconsideration. The Personnel Committee recommended this item be tabled for further discussion.

Request to fill Veteran's Service Office Administrative Assistant Position. The Personnel Committee recommended this item be tabled for further discussion.

Request to Hire Zoning Administrative Assistant Position. The Personnel Committee recommended this item be tabled for further discussion.

Request to Hire Temporary Elections Employee. The Personnel Committee did not have time to address this issue, however, recommended this issue be addressed by the full board.

Moved by C/Anderson, seconded by C/Drotos, and carried to approve to hire a temporary Elections employee.

C/Anderson questioned why the Veteran's Service and Zoning position were tabled and what the time line was for bringing them forward. C/Drotos commented that the Personnel Committee had discussions regarding hiring an

BOARD OF COMMISSIONERS' PROCEEDINGS, GOODHUE COUNTY, MN JUNE 16, 2020

assistant CVSO rather than an assistant in that position.

COMMITTEE REPORTS:

C/Drotos	•
C/Nesseth	•
C/Anderson	• County Based Purchasing Working Group will meet to discuss how to proceed. Encouraged residents to register to vote by mail.
C/Majerus	•
C/Flanders	Workforce Development Joint Powers Update.
Administrator Arneson	•

New Business

C/Anderson made a motion to bring the two personnel items, County Veteran's Service Position and the Zoning Administrative Assistant Position, be addressed at the next county board meeting. C/Flanders seconded the motion.

Moved by C/Anderson, seconded by C/Flanders, and carried (4:1:0) with C/Majerus dissenting to approve to address the County Veteran's Service Position and the Zoning Administrative Assistant Position at the next County Board Meeting.

C/Anderson believed the board and staff should adopt and implement a thorough examination of the county's mission, vision and policy; and respond with an action plan to ensure that the county is not unintentionally perpetuating inequities in the county. C/Anderson purposed the county board work with staff to address the actions needed to ensure Goodhue County expeditiously evaluates and addresses inequities within the entire organization.

The board discussed the issue and there was consensus to support C/Anderson's request. The county policy committee would be reviewing the county policies in the next month. Administrator Arneson commented that he would discuss with the Management Team and identify a process along with options for the board to consider.

Review and Approve the County Claims

Moved by C/Anderson, seconded by C/Nesseth, and carried to approve to pay the County claims in the amount of 01-General Revenue \$780,335.45, 03-Public Works \$155,599.62, 11- Human Service Fund \$19,121.30, 21-ISTS \$00, 25- EDA \$16,167.00, 30-Capital Improvement \$00, 31-Capital Equipment \$00, 34-Capital Equipment \$98,343.90, 35-Debt Services \$00, 40-County Ditch \$00, 61-Waste Management \$12,564.99, 62-Recycling Center \$00, 63-HHW \$00, 72-Other Agency Funds \$1,490.50, 81-Settlement \$17,189,517.70, in the total amount of \$18,272,767.40.

Adjourn

Moved by C/Nesseth, seconded by C/Flanders, and carried to approve to adjourn the June 16, 2020, County Board Meeting.

BOARD OF COMMISSIONERS' PROCEEDINGS, GOODHUE COUNTY, MN JUNE 16, 2020

SCOTT O. ARNESON
COUNTY ADMINISTRATOR

PAUL DROTOS, CHAIRMAN BOARD OF COUNTY COMMISSIONERS

MINUTE

- 1. Approved the June 2, 2020 County Board Meeting Minutes. (Motion carried 5-0)
- 2. Approve the June 16, 2020 County Board Meeting Agenda. (Motion carried 5-0)
- 3. Approved the Consent Agenda as amended. (Motion carried 5-0)
- 4. Approved the solid waste haulers agreement. (Motion carried 5-0)
- 5. Approved the board of adjustment appointments. (Motion carried 5-0)
- 6. Approve to hire temporary elections staff. (Motion carried 5-0)
- 7. Approved to address the vacant Veteran's Service Office and Zoning Assistant Position at the next board meeting. (Motion carried 4-1-0)
- 8. Approved the county claims. (Motion carried 5-0)
- 9. Approved to adjourn the June 16, 2020 County Board Meeting. (Motion carried 5-0)



Jess Greenwood, P.E.



Deputy Director – Assistant Engineer Goodhue County Public Works Department

> 2140 Pioneer Road Red Wing, MN 55066 Office (651) 385.3025

TO: Honorable County Commissioners

Scott Arneson, County Administrator

FROM: Jess Greenwood, Deputy Director / Assistant Engineer

RE: 21 Jun 16 County Board Meeting - CONSENT AGENDA

Approve Award of HSIP S.P. 025-070-013

Date: 25 June 20

Summary

It is requested that the County Board approve the award of this Federal construction project.

Background

The bids for the above contract were opened on June 24th. The project SP 025-070-013 is a project for providing chevron signing on horizontal curves at several various locations throughout Goodhue County. Funding for this project is from the Federal Highway Safety Improvement Program (HSIP).

Three bids were received at the office of the Engineer and were opened and read aloud. Bid results were then checked for accuracy and correctness. During this process one of the bids contained an error that unbalanced that bid significantly and was cause to reject the bid. For that reason, only the two remaining bid results are being presented.

Alternatives

- Award this project to the lowest responsible bidder.
- ➤ Take no action and cancel the project.

Recommendations

It is the recommendation of staff that the County Board approve the award of the 2020 HSIP Project SP 025-070-013 to Safety Signs with the lowest responsible bid of \$31,007.00; additionally, staff is requesting change order authority not to exceed 10% over the approved bid.

Abstract of Bids - S.P. 025-070-013

Vendor	Bid Amount	% Over/Under
Safety Signs	\$31,007.00	31.19% under
JAAK LLC	\$52,998.00	17.62% over

BOARD OF COUNTY COMMISSIONERS GOODHUE COUNTY, MINNESOTA

Moved by	, seconded by	and carried to approve the award of bid
for S.P. 025-070	-013 2020 HSIP Chevron I:	nstallation to Safety Signs of Lakeville, MN
with the lowest	responsible bid of \$31,007	7.00 based on staff reports and findings of
fact; and to allo	w staff change order auth	ority not to exceed 10% above the approved
bid.	<u> </u>	

State of Minnesota County of Goodhue

 Flanders
 Yes
 No

 Anderson
 Yes
 No

 Majerus
 Yes
 No

 Drotos
 Yes
 No

 Nesseth
 Yes
 No

I, Scott Arneson, duly appointed, qualified and County Administrator of the County of Goodhue, State of Minnesota, do hereby certify that I have compared the foregoing copy of a resolution with the original minutes of the proceedings of the Board of County Commissioners, Goodhue County, Minnesota at their session held on the 7th day of July, 2020, now on file in my office, and have found the same to be a true and correct copy thereof.

Witness my hand and official seal at Red Wing, Minnesota this 7th day of July, 2020.

Scott Arneson County Administrator

Greg Isakson, P.E.



Public Works Director / County Engineer Goodhue County Public Works Department

> 2140 Pioneer Road Red Wing, MN 55066 Office (651) 385-3025

TO: Honorable County Commissioners

Scott Arneson, County Administrator

FROM: Greg Isakson, Goodhue County Public Works Director

RE: 07 Jul 20 County Board Meeting – CONSENT AGENDA

Final 2020 Traffic Marking Contract

DATE: 25 Jun 20

Summary

It is requested that the County Board approve the attached resolution to accept and approve final payment of the 2020 Traffic Marking Contract.

Background

This contract was for approximately 273 miles of traffic marking on various CSAHs and CRs. The contractor for this project was Traffic Marking Service, Inc. of Maple Lake, MN. The original contract amount was \$222,244.01. Final contract amount is \$193,134.19. Final payment to the contractor is \$9,656.71. Completed contract amount is 86.9% of the original contract amount.

<u>Alternatives</u>

None.

Recommendation

It is the recommendation of staff that the County Board approves the attached resolution and finalizes this contract.

BOARD OF COUNTY COMMISSIONERS GOODHUE COUNTY, MINNESOTA

Date: 07 Jul 2020

WHEREAS, Contract No. C.P. 025-920-001 2020 Traffic Marking has in all things been completed, and the County Board being fully advised in the premises; and,

WHEREAS, documentation for the project has been finalized, and final payment to the contractor, Traffic Marking Service, Inc. is \$9,656.71.

NOW, THEREFORE, BE IT RESOLVED, that the Goodhue County Board of Commissioners does hereby accept said completed project for and in behalf of the County of Goodhue and authorize final payment as specified herein.

	e of Minnesonty of Goodh		
Flanders Anderson Majerus Drotos Nesseth	Yes Yes Yes Yes	No No No No	I, Scott Arneson, duly appointed, qualified and County Administrator of the County of Goodhue, State of Minnesota, do hereby certify that I have compared the foregoing copy of a resolution with the original minutes of the proceedings of the Board of County Commissioners, Goodhue County, Minnesota at their session held on the 7 th day of July 2020, now on file in my office, and have found the same to be a true and correct copy thereof.
			Witness my hand and official seal at Red Wing, Minnesota, on this 7^{th} day of July 2020.
			Scott Arneson County Administrator

Brian J. Anderson



Director of Finance & Tax Payer Services Goodhue County Finance & Taxpayer Services

> Brian.Anderson@co.goodhue.mn.us 509 W. Fifth St Red Wing, MN 55066 Phone (651) 385-3043 Fax (651) 267-4878

To: Board of Commissioners

From: Brian Anderson, Finance Director

Date: July 7, 2020

RE: New Liquor License Applications

We request the County Board of Commissioners approve these applications for Liquor Licenses for the following establishments, contingent upon approval from the Township, County Sheriff, County Attorney, and State Liquor Control Commissioner. These establishments are under new ownership, requiring new Liquor License Applications.

Establishment:

1. Lake City Golf Course

33587 Lakeview Dr Lake City, MN 55041 <u>Liquor License:</u> On Sale & Sunday

2. Hay Creek Campground 31655 Hwy 58 Blvd Red Wing, MN 55066 On Sale & Sunday

Licenses run from December 1, 2019 thru November 30, 2020.

GOODHUE COUNTY BOARD OF COMMISSIONERS



Brian J. Anderson
Director of Finance and Tax Payer Services
Goodhue County Finance & Taxpayer Services

Brian.anderson@co.goodhue.mn.us 509 W. Fifth St. Red Wing, MN 55066 Office (651) 385.3040

To: County Board of Commissioners

From: Brian J. Anderson, Finance Director

Date: July 7, 2020

RE: Renewal of 3.2% Malt Liquor License 2020-2021

The following business has applied for renewal of its 3.2% Malt Liquor License which presently expired June 30, 2020. Approval of the County Board is requested. License will be issued pending approval and review of the application by the County Sheriff and County Attorney.

Applicant Establishment Township

Patrick O'Neill Hay Creek Valley Campground – Off Sale Hay Creek Township

31655 Hwy 58 Blvd Red Wing, MN 55066

License will run from July 8, 2020 through June 30, 2021





County Auditor/Treasurer Goodhue County Finance & Taxpayer Services

> Brian.Anderson@co.goodhue.mn.us 509 W. Fifth Street Red Wing, MN 55066 Phone (651) 385-3043

TO: County Board of Commissioners

FROM: Brian J. Anderson, Director of Finance and Tax Payer Services

SUBJECT: Final Approval of the Property Tax Abatement of Penalty Program Applicants

DATE: July 7th, 2020

BACKGROUND:

In the wake of COVID-19, many businesses and residents have been financially affected by the Governor's Stay at Home order while others have not. In order to provide some economic relief, counties around the State have approved their own version of abating late penalties for those people and/or properties impacted by COVID-19. Based upon the discussion with the Board at their Budget Committee meeting on April 28th, Board meeting on May 5th, and Budget Committee meeting May 6th, the Board approved the Property Tax Abatement of Penalty Program for abating late penalties for qualified individuals and then asked for the qualified applications to come before the County Board for final approval.

DISCUSSION:

As discussed at their Budget Committee meeting on May 6th, the details of the Property Tax Abatement of Penalty Program provided a one-time property tax abatement of penalty <u>up to 0%</u> for those property taxes due May 15, 2020.

Recap of the Property Tax Abatement of Penalty Program:

Components of the Property Tax Abatement of Penalty program include:

- All property owners that are able to pay their property taxes on time by May 15th, 2020 are encouraged to do so as this program affects all taxing jurisdictions.
- All property taxes paid through escrow along with all utility and railroad type properties are
 exempt from receiving this property tax abatement penalty relief and are still expected to
 pay their taxes on May 15, 2020.

Application Process:

- Applications for Property Tax Abatement of Penalty must be received by Goodhue County by May 31st, 2020. https://www.co.goodhue.mn.us/DocumentCenter/View/19820
- Application must be submitted by email to <u>brian.anderson@co.goodhue.mn.us</u> or mailed to Goodhue County Taxpayer Services, 509 W 5th St, Red Wing, MN 55066
- Not all applicants may be approved for this program.

- Approved applicants shall receive a tax abatement of penalty through June 30th, 2020 at which time all first-half property taxes are due to be paid.
- Those applicants that are approved for this program shall receive some type of penalty relief up to 0% but not all applicants may receive a 0% penalty relief.
- First-half property taxes paid on July 1st, 2020 or after shall be subject to standard penalties.

Results of the Abatement Program:

There were 46 Goodhue County property owners that took advantage of the Abatement Program with 101 properties being approved. This resulted in \$564,727 worth of property tax payments possibly being delayed until June 30th without penalty, which equated to us receiving approximately 99% of our estimated tax collections. Additional statistics are outlined below:

# of Approved Ap	plic	ations:	46	# of Approved Parcels:				101
Jurisdiction's	Та	x Amount	% of Total		ISD's	Та	x Amount	% of Total
Belvidere Twp	\$	2,390	0.42%		252	\$	14,189	2.51%
Cannon Falls City	\$	11,313	2.00%		253	\$	4,382	0.78%
Cannon Falls Twp	\$	1,166	0.21%		255	\$	3,099	0.55%
Cherry Grove Tw	\$	3,011	0.53%		256	\$	468,197	82.91%
Goodhue City	\$	1,003	0.18%		258	\$	769	0.14%
Goodhue Twp	\$	989	0.18%		813	\$	7,454	1.32%
Hay Creek Twp	\$	6,125	1.08%		2172	\$	50,737	8.98%
Holden Twp	\$	2,889	0.51%		2805	\$	15,900	2.82%
Kenyon City	\$	39,216	6.94%		Total	\$	564,727	100.00%
Lake City	\$	2,266	0.40%					
Minneola Twp	\$	3,560	0.63%					
Pine Island City	\$	1,228	0.22%					
Pine Island Twp	\$	1,673	0.30%					
Red Wing City	\$	465,459	82.42%		% Penalty	Та	x Amount	% of Total
Roscoe Twp	\$	16,098	2.85%		0.00%	\$	451,018	79.86%
Stanton Twp	\$	1,710	0.30%		1%, 2%	\$	113,709	20.14%
Vasa Twp	\$	1,503	0.27%		Total	\$	564,727	100.00%
Wacouta Twp	\$	1,067	0.19%					
Wanamingo Twp	\$	2,061	0.36%					
Total	\$	564,727	100.00%					

The attached Property Tax Abatement of Penalty Ledger outlines the applicants name, parcel ID's, jurisdiction, the amount of property taxes, and the percent of penalty being abated. To protect the individual's privacy, I removed some details regarding their profession. However, main reasons the applicants applied for the abatement are as follows:

- Red Wing Mall (Commercial)
- (2) Hotels & a Bed & Breakfast
- (6) Agriculture business
- (2) Restaurants and (1) Bowling
- Specialty automotive & rec. sports
- (10) Residential hardship

- Dance, gymnastics, cleaning business, trucking, pilot, (7) other small business
- (3) Instructor or councilor
- (5) Rental properties
- (2) Theatres
- (1) Real Estate Investor/Builder

I had good discussions with several of the applicants and although we didn't know the true effects of COVID-19 or how the State was going to assist with their policies, many people were grateful for the program. There were some that stated it could have went longer into July or August (until the State opened back up to allow them to earn some revenue). Unfortunately, some people were confused as to when the property taxes were actually due as they were getting it confused with the Governor's extension of the State income tax that went into July. Depending on when the applications came in, I was able to respond within 24 hours but many times I responded by email within 8 hours so the individual was informed of my decision.

I did repeatedly send out updates to the other jurisdictions, administrators, and superintendents shortly after the program began and didn't hear of any issues. Should the Board consider a similar program for the second half taxes due on October 15th, it would be challenging go extend the length of the program being we would be nearing the end of the fiscal and calendar year. On a side note, Olmsted County offered a 0% penalty until July 15th with no application process and only received 85% of their tax collection, partially due to the Mayo Clinic taking advantage of their program. That type of reduction could lead to significant cash flow issues for some of our other taxing jurisdictions. I felt some other good attributes of Goodhue County's Abatement Program were:

- Ensure it's COVID related,
- Submit an application,
- Apply a cut-off date for the application, and
- Offer two variations of penalty with that being either full or partial abatement of penalty.

RECOMMENDATION:

The Finance Director is recommending approval of the applicants for the Property Tax Abatement of Penalty Program as outlined in the attachment.

			G	ioodhue Coun	ity				
		Pr	operty Tax A	Abatement of	Pena	Ity Ledge	r		
No.	Date Received	Applicants Name	Parcel I.D.'s	Jurisdiction	ISD	Tax Amount	Approved Y/N	% Penalty	Response Date
1	5/7/2020	Brian Hoven	40.016.0100	Roscoe Twp	2805	\$ 862	Yes	0.0%	5/8/2020
		Brian Hoven	40.010.1000	Roscoe Twp	2805	\$ 980	Yes	0.0%	5/8/2020
		Brian Hoven	40.010.0300	Roscoe Twp	2805	\$ 3,060	Yes	0.0%	5/8/2020
		Brian Hoven	40.009.0700	Roscoe Twp	2805	\$ 1,453	Yes	0.0%	5/8/2020
		Brian Hoven	40.003.1300	Roscoe Twp	2805	\$ 1,695	Yes	0.0%	5/8/2020
2	5/7/2020	Lisa Arends	43.135.0220	Wacouta Twp	256	\$ 922	Yes	0.0%	5/8/2020
		Lisa Arends	43.135.0230	Wacouta Twp	256	\$ 145	Yes	0.0%	5/8/2020
		Lisa Arends	55.535.0830	Red Wing City	256	\$ 661	Yes	0.0%	5/8/2020
		Lisa Arends	55.245.0090	Red Wing City	256	\$ 602	Yes	0.0%	5/8/2020
3	5/8/2020	Darren Vieths	33.011.0300	Goodhue Twp			No - Escrowed		5/8/2020
		Darren Vieths	33.011.0301	Goodhue Twp	253	\$ 989	Yes	0.0%	5/8/2020
				·					
4	5/8/2020	Michael & Sue Yanz	55.231.0010	Red Wing City	256	\$ 5,218	Yes	0.0%	5/8/2020
		Michael & Sue Yanz	55.231.0040	Red Wing City	256	\$ 12,028	Yes	0.0%	5/8/2020
_	= /0 /0000							2 22/	- / /
5	5/9/2020	Jack Schlichting & Heathe	41.025.0200	Stanton Twp	252	\$ 1,608	Yes	0.0%	5/11/2020
		Jack Schlichting & Heathe	41.025.0700	Stanton Twp	252	\$ 102	Yes	0.0%	5/11/2020
6	5/11/2020	PMC Associates, Inc.	55.910.0020	Red Wing City	256	\$ 67,006	Yes	1%, 2%	5/12/2020
		PMC Associates, Inc.	55.910.0040	Red Wing City	256	\$ 10,593	Yes	0.0%	5/12/2020
		PMC Associates, Inc.	55.910.0010	Red Wing City	256	\$ 8,536	Yes	0.0%	5/12/2020
7	E /11 /2020	CIR Roal Estato III C	EE 010 0030	Rod Wing City	256	\$ 51,969	Voc	0.09/	5/12/2020
/	5/11/2020	CJB Real Estate, LLC	55.910.0030 55.910.0031	Red Wing City Red Wing City	256 256	\$ 17,413	Yes Yes	0.0%	5/12/2020
		CJB Real Estate, LLC CJB Real Estate, LLC	55.910.0031	Red Wing City	256	\$ 17,413	Yes	0.0%	5/12/2020
		CJB Real Estate, LLC	33.910.0011	Red Willig City	230	φ 10, 444	163	0.076	3/12/2020
8	5/11/2020	Ryan Dahnert	66.375.0010	Kenyon City	2172		Yes	1%, 2%	5/12/2020
		Ryan Dahnert	66.375.0020	Kenyon City	2172		Yes	1%, 2%	5/12/2020
		Ryan Dahnert	66.375.0030	Kenyon City	2172		Yes	1%, 2%	5/12/2020
		Ryan Dahnert	66.375.0040	Kenyon City	2172	\$ 5,407	Yes	1%, 2%	5/12/2020
9	5/11/2020	Margo Rainwater	54.120.0190	Lake City	813	\$ 2,266	Yes	1%, 2%	5/12/2020
10	5/11/2020	Beverly Broen	55.625.0890	Red Wing City	256	\$ 1,975	Yes	1%, 2%	5/12/2020
10	3/11/2020	beverly block	33.023.0030	Red Willig City	230	\$ 1,975	163	170, 270	3/12/2020
11	5/12/2020	Shelley Endres	55.005.3280	Red Wing City	256	\$ 1,223	Yes	0.0%	5/12/2020
12	5/12/2020	Shelley Endres	55.450.0030	Red Wing City	258	\$ 769	Yes	0.0%	5/13/2020
13	5/12/2020	Shelley Endres	55.005.3450	Red Wing City	256	\$ 1,044	Yes	0.0%	5/13/2020
14	5/12/2020	Shelley Endres	55.050.0050	Red Wing City	256	\$ 803	Yes	0.0%	5/13/2020
15	5/12/2020	Chirag Patel	55.438.0020	Red Wing City	256	\$ 29,540	Yes	0.0%	5/13/2020
16	5/12/2020	Sarah Lundell	52.480.0500	Cannon Falls City	252	\$ 856	Yes	1%, 2%	5/13/2020
17	5/12/2020	Edwin Galaty	39.007.0100	Pine Island Twp	2805	\$ 1,673	Yes	0.0%	5/13/2020
18	5/12/2020	Edwin Galaty	68.260.0360	Pine Island City	255	\$ 1,228	Yes	0.0%	5/13/2020
19	5/12/2020	Jayesh Bhakta	55.445.0040	Red Wing City	256	\$ 15,369	Yes	0.0%	5/13/2020

20	5/13/2020	Donna Peters	42.014.0500	Vasa Twp	256	\$	1,503	Yes	0.0%	5/13/2020
21	5/13/2020	Kyley Lindholm	55.134.0010	Red Wing City	256	\$	7,049	Yes	0.0%	5/14/2020
		, ,		5 ,						
22	5/13/2020	BeNita Hove-Domke	55.020.0390	Red Wing City	256	\$	724	Yes	0.0%	5/14/2020
23	5/12/2020	Jerald & Peggy Olson	55.195.0130	Red Wing City	256	\$	1,888	Yes	0.0%	5/14/2020
24	5/14/2020	Virgil and Constance Dyke	40.011.0200	Roscoe Twp	2805		425	Yes	0.0%	5/14/2020
	5/14/2020	Virgil and Constance Dyke	40.011.0100	Roscoe Twp	2805		1,899	Yes	0.0%	5/14/2020
	5/14/2020	Virgil and Constance Dyke	40.011.0203	Roscoe Twp	2805		1,479	Yes	0.0%	5/14/2020
	5/14/2020	Virgil and Constance Dyke	40.011.0300	Roscoe Twp	2805		638	Yes	0.0%	5/14/2020
	5/14/2020	Virgil and Constance Dyke	40.021.0700	Roscoe Twp	2805	-	1,736	Yes	0.0%	5/14/2020
	5/14/2020	Virgil and Constance Dyke	40.021.0300	Roscoe Twp	255	\$	1,871	Yes	0.0%	5/14/2020
	5/14/2020	Virgil and Constance Dyke	38.019.0300	Minneola Twp	2172	-	752	Yes	0.0%	5/14/2020
	5/14/2020	Virgil and Constance Dyke	38.019.0500	Minneola Twp	2172	-	1,102	Yes	0.0%	5/14/2020
	5/14/2020	Virgil and Constance Dyke	38.020.0500	Minneola Twp	2172		585	Yes	0.0%	5/14/2020
	5/14/2020	Virgil and Constance Dyke	38.020.1100	Minneola Twp	2172	Ş	1,121	Yes	0.0%	5/14/2020
25	5/14/2020	Daniel & Mararet Greseth	44.012.0501	Wanamingo Twp	2172	\$	2,061	Yes	0.0%	5/14/2020
26	5/14/2020	David Baer	55.005.3440	Red Wing City	256	\$	3,987	Yes	0.0%	5/14/2020
	0, 1., 2020		33100313110	ried tring eity		Ť	3,307		0.070	3/1:/2020
27	5/14/2020	Edward P. Cavin	28.033.0500	Cannon Falls Twp	252	\$	1,166	Yes	0.0%	5/14/2020
28	5/14/2020	Mark Hokanson	55.150.0070	Red Wing City	256	\$	2,959	Yes	0.0%	5/14/2020
	5/14/2020	Mark Hokanson	55.175.1070	Red Wing City	256	\$	2,234	Yes	0.0%	5/14/2020
	5/14/2020	Mark Hokanson	55.150.0030	Red Wing City	256	\$	7,098	Yes	0.0%	5/14/2020
29	5/18/2020	Terry and Joni Westerber	55.420.1060	Red Wing City	256	\$	1,454	Yes	0.0%	5/18/2020
30	5/18/2020	Betty Ann Dicke	26.009.0400	Belvidere Twp	253	\$	2,390	Yes	1%, 2%	5/18/2020
31	E /19/2020	Doon Schutto	20.010.0600	Charny Crayo Two	2172	\$	2.011	Voc	0.0%	E /19/2020
31	5/18/2020	Dean Schutte	30.019.0600	Cherry Grove Twp	2172	۶	3,011	Yes	0.0%	5/18/2020
32	5/18/2020	Winston Kaehler	55.175.0370	Red Wing City	256	\$	1,562	Yes	0.0%	5/18/2020
33	5/18/2020	Shira Charpentier	55.713.0090	Red Wing City	256	\$	82	Yes	0.0%	5/18/2020
			55.713.0070	Red Wing City	256	\$	536	Yes	0.0%	5/18/2020
34	5/19/2020	Gregory Jablonske	55.853.0090	Red Wing City	256	\$	221	Yes	0.0%	5/19/2020
	5/19/2020	Gregory Jablonske	55.853.0080	Red Wing City	256	\$	221	Yes	0.0%	5/19/2020
	5/19/2020	Gregory Jablonske	55.853.0020	Red Wing City	256	\$	314	Yes	0.0%	5/19/2020
	5/19/2020	Gregory Jablonske	55.849.0190	Red Wing City	256	\$	399	Yes	0.0%	5/19/2020
35	5/19/2020	Gregory Jablonske	52.540.0010	Cannon Falls City	252	\$	452	Yes	0.0%	5/19/2020
	5/19/2020	Gregory Jablonske	52.540.0013	Cannon Falls City	252	\$	1,282	Yes	0.0%	5/19/2020
	5/19/2020	Gregory Jablonske	52.540.0014	Cannon Falls City	252	\$	138	Yes	0.0%	5/19/2020
	5/19/2020	Gregory Jablonske	52.540.0015	Cannon Falls City	252	\$	961	Yes	0.0%	5/19/2020
	5/19/2020	Gregory Jablonske	52.540.0016	Cannon Falls City	252	\$	818	Yes	0.0%	5/19/2020
36	5/20/2020	Mallary Anderson	55.535.0120	Red Wing City	256	\$	5,024	Yes	0.0%	5/20/2020
37	5/21/2020	Dan Turen	52.625.0020	Cannon Falls City	252	\$	6,806	Yes	0.0%	5/21/2020
31	3/ 21/ 2020	Duil Tulell	32.023.0020	Carmon Falls City	232	ڔ	0,000	162	0.076	3/21/2020
38	5/22/2020	Rene Ellis	55.490.0920	Red Wing City	256	\$	1,068	Yes	0.0%	5/22/2020

39	5/22/2020	John Wooden	34.005.0200	Hay Creek Twp	256	\$	488	Yes	0.0%	5/26/2020
29	5/22/2020	John Wooden	34.003.0200		256	\$	449	Yes	0.0%	5/26/2020
				Hay Creek Twp		-				
	5/22/2020	John Wooden	55.722.0320	Red Wing City	256	\$	26,977	Yes	0.0%	5/26/2020
	5/22/2020	John Wooden	55.835.1120	Red Wing City	256	\$	3,212	Yes	0.0%	5/26/2020
	5/22/2020	John Wooden	55.835.1130	Red Wing City	256	\$	1,294	Yes	0.0%	5/26/2020
	5/22/2020	John Wooden	55.835.1140	Red Wing City	256	\$	3,684	Yes	0.0%	5/26/2020
	5/22/2020	John Wooden	55.835.1150	Red Wing City	256	\$	313	Yes	0.0%	5/26/2020
	5/22/2020	John Wooden	55.835.1160	Red Wing City	256	\$	66	Yes	0.0%	5/26/2020
	5/22/2020	John Wooden	55.835.1170	Red Wing City	256	\$	4,267	Yes	0.0%	5/26/2020
	5/22/2020	John Wooden	55.835.1180	Red Wing City	256	\$	950	Yes	0.0%	5/26/2020
	5/22/2020	John Wooden	55.835.1190	Red Wing City	256	\$	38	Yes	0.0%	5/26/2020
	5/22/2020	John Wooden	55.865.0010	Red Wing City	256	\$	8,377	Yes	0.0%	5/26/2020
	5/22/2020	John Wooden	55.999.7223	Red Wing City	256	\$	953	Yes	0.0%	5/26/2020
40	5/26/2020	Lawrence Rother	35.027.0200	Holden Twp	2172	\$	2,889	Yes	0.0%	5/26/2020
41	5/26/2020	Joerg Beckert	55.005.4650	Red Wing City	256	\$	1,624	Yes	0.0%	5/27/2020
	5/26/2020	Joerg Beckert	55.005.4560	Red Wing City	256	\$	13,016	Yes	0.0%	5/27/2020
42	5/29/2020	John Jaeger	34.036.0802	Hay Creek Twp	813	\$	367	Yes	0.0%	5/29/2020
	5/29/2020	John Jaeger	34.035.0101	Hay Creek Twp	813	\$	503	Yes	0.0%	5/29/2020
	5/29/2020	John Jaeger	34.035.0102	Hay Creek Twp	813	\$	419	Yes	0.0%	5/29/2020
	5/29/2020	John Jaeger	34.035.0200	Hay Creek Twp	813	\$	2,410	Yes	0.0%	5/29/2020
	5/29/2020	John Jaeger	32.035.0401	Hay Creek Twp	813	\$	946	Yes	0.0%	5/29/2020
	5/29/2020	John Jaeger	34.035.0601	Hay Creek Twp	813	\$	543	Yes	0.0%	5/29/2020
	-, -, -			,,		Ė				
43	5/29/2020	Lori-Anne Harley	55.902.0030	Red Wing City	256	\$	35,110	Yes	0.0%	5/29/2020
	5/29/2020	Lori-Anne Harley	55.902.0040	Red Wing City	256	\$	35,362	Yes	0.0%	5/29/2020
	5/29/2020	Lori-Anne Harley	55.902.0050	Red Wing City	256	\$	47,917	Yes	0.0%	5/29/2020
	-, -5, -520					_	,5.2.		0.075	3, 23, 2320
44	5/29/2020	Jean Balcome-Dicke	64.440.0120	Goodhue City	253	\$	1,003	Yes	0.0%	5/29/2020
**	3,23,2020	Jean Bulcome Bloke	5	Social City	233	7	1,000	103	0.070	3, 23, 2320
45	5/29/2020	Stephen & Clarice Vagask	55.056.0010	Red Wing City	256	Ś	1,544	Yes	0.0%	6/1/2020
73	3/23/2020	Stephen & Clarice Vagask	33.030.0010	nea wing city	230	۲	1,344	103	0.070	0, 1, 2020
46	5/29/2020	Jeff Gagnier Ttee	55.020.2550	Red Wing City	256	\$	742	Yes	0.0%	6/1/2020
+0	3/ 23/ 2020	Jen Gagiller Hee	55.020.2550	THEU WITING CITY	230	۲	/42	103	0.070	0/ 1/ 2020



Goodhue County Finance & Taxpayer Services 509 W 5th St.

Red Wing, MN 55066

Phone (651) 385-3040 Fax (651) 267-4878

Office Hours: 8:00 am – 4:30 pm M-F

www.co.goodhue.mn.us

July 7, 2020

TO: Board of Commissioners

FROM: Kelly Bolin, Finance Controller

Brian Anderson, Finance Director

RE: CARES Act Funding - Elections

BACKGROUND

On March 27, 2020, the President signed the CARES (Coronavirus Aid, Relief and Economic Security) Act into law. This relief package provided \$2 billion in financial aid to those affected by the COVID-19 pandemic. Included in this \$2 billion was \$150 million in aid for state and local governments. The Minnesota Secretary of State (OSS) received approximately \$8 million of aid; of that amount, the OSS has made approximately \$5 million available to Counties to help cover additional election-related expenses.

This aid must be shared with the County's various municipalities in a "fair, equitable and mutually agreeable" manner, in a way that assists directly in covering costs and minimizes complexity and processing.

The authorized uses of this funding, as outlined in state law, include:

- Ensuring the health and safety of election officials and in-person voters, including the purchase and sanitation and disinfectant supplies
- Public outreach and preparations for implementing social distancing guidelines related to voting, including additional signs and staff
- Facilitation, support, and preparation for increased absentee voting, including voter education materials, printing and postage
- Preparation of training materials and administration of additional training of local election officials
- Preparation of new polling place locations

There will be increased costs for the fall primary and general elections due to the pandemic, including cleaning supplies, PPE (personal protective equipment), additional voting place supplies and additional absentee voting expenses.

• The OSS and the County are encouraging absentee voting to help reduce the number of voters at the polls on election day. Absentee ballot requests for the 2020 primary are over 1700; in the 2016

GOODHUE COUNTY BOARD OF COMMISSIONERS

- primary there were only 425 absentee ballots in total. The cost of mailing an absentee ballot (not including the ballot itself) is \$2.08.
- While the OSS will be supplying a very small amount of cleaning supplies and PPE (some masks and hand sanitizer), the County and/or individual polling locations are otherwise responsible for ensuring that voters and election judges are properly protected.
- Other additional expenses include containers for polling place PPE and cleaning supplies, additional polling place supplies (examples: pens, reusable plastic secrecy folders and labels, signage). To date, the County has spent over \$4,000 for PPE and other additional supplies for the primary election.

DISCUSSION

The County is eligible for a maximum of \$49,377.93 of this elections funding. The County expects to incur eligible expenses over this amount when considering both the 2020 primary and general elections.

With the addition of this CARES Act funding, there are now three potential sources available to help cover the additional costs related to the pandemic response:

- FEMA Disaster Recovery Grant
- CARES Act General
- CARES Act Election (new)

The FEMA grant is the most restrictive in terms of allowable expenses, and requires a 25% match of other funding. The CARES Act-Election is specific only to the 2020 elections. The CARES Act-General funding is the broadest available funding source, with the potential to cover certain budgeted salaries for dedicated pandemic-response staff and certain items now allowable under the FEMA grant. The CARES Act-General funding can also be used as the 25% match requirement for the FEMA grant. The County is planning to use all of these available sources, and will use the most restrictive/specific sources for each expense first.

As part of the application process for the CARES Act – Election funding, the OSS is requiring each county to do the following:

- Complete a one-page application with contact information and a spending estimate.
- Complete a certification stating that the County will comply with the requirement to share funds with the municipalities as directed
- Obtain a Board resolution authorizing acceptance of these CARES Act resources; this resolution is solely an acceptance of this specific federal funding (passed through the state) to cover expenses that have been or will be necessarily incurred, and is **not** a request for commitment of additional county levy dollars

ACTION REQUESTED

The Finance Department recommends that the Board accept (via resolution) the maximum amount (\$49,377.93) of CARES Act funding allocated to Goodhue County.

BOARD OF COUNTY COMMISSIONERS GOODHUE COUNTY, MINNESOTA

		,	GOODHUE COUNTY, MINNESOTA
Date: July	7, 2020		
WHEREA 19) pande		2020, the	President declared a national state of emergency due to the coronavirus (COVID-
			President signed H.R. 478 - the CARES Act (the Act) into law, making \$150 e and local governments; and
			the Secretary of State (OSS) received funding through the Act to "prevent, us, domestically or internationally, for the 2020 Federal election cycle"
	with state and fe		r 77, authorized distribution of these funds to local governments for use irements, for purposes of ensuring the health and safety of election officials and
	AS As determined \$49,377.93 of th		ocation formula used by OSS, Goodhue County would be eligible for a maximum and
			lections department has already begun incurring eligible expenses and has t of \$49,377.93 will be spent;
			SOLVED THAT, Goodhue County agrees to accept receipt of these funds. The le state and federal laws for spending and reporting of CARES act funds; and
			County authorizes the Auditor/Treasurer to serve as the fiscal agent for these enditures and allocations to cities and townships.
Sta	te of Minnesota		
	inty of Goodhu		
Flanders Majerus Drotos Nesseth Anderson	Yes Yes Yes Yes	No No No No No	I, Scott O. Arneson, duly appointed, County Administrator of the County of Goodhue, State of Minnesota, do hereby certify that I have compared the foregoing copy of a resolution with the original minutes of the proceedings of the Board of County Commissioners, Goodhue County, Minnesota at their session held on the 7 th day of July, 2020, now on file in my office, and have found the same to be a true and correct copy thereof.
			Witness my hand and official seal at Red Wing, Minnesota, this 7 th day of July, 2020.

Scott O. Arneson County Administrator

Goodhue County Land Use Management

Goodhue County Government Center | 509 West Fifth Street | Red Wing, Minnesota 55066

Lisa M. Hanni, L.S. Director

Building | Planning | Zoning Telephone: 651.385.3104 Fax: 651.385.3106



County Surveyor / Recorder

Environmental Health | Land Surveying | GIS Telephone: 651.385.3223

Fax: 651.385.3098

To: County Board

From: Land Use Management Meeting Date: July 7, 2020 Report date: June 29, 2020

CONSIDER: CUP for Commercial/Industrial Use Primarily Intended to Serve the Ag.

Community, Request for a Conditional Use Permit to operate a milking equipment parts and equipment storage, repair and sales business.

Application Information:

Applicant(s): Carl Fox (Applicant) and Aaron Witmer (Owner)

Address of zoning request: TBD HWY 58 BLVD, Zumbrota, MN 55992

Parcel Number: 47.030.1600

Short Legal Description: Part of the E ½ of the NW ¼ of Section 30 TWP 110 Range 15 in Zumbrota

Township

Zoning District: A-3 zoned district

Township Signature/Comments: Zumbrota Township sent an email to staff acknowledging the

Applicants' request.

Attachments and links:

Application Form

June 15, 2020 Planning Commission draft meeting minutes

Proposed Site Plan

Goodhue County Zoning Ordinance: http://www.co.goodhue.mn.us/DocumentCenter/View/2428

Project Summary:

Carl Fox is requesting a Conditional Use Permit to establish a milking equipment parts and equipment storage, repair and sales business in an existing structure on property owned by Aaron Witmer in Zumbrota Township.

All Commercial/Industrial uses primarily intended to serve the agriculture communities in Goodhue County are required to obtain a Conditional Use Permit.

PAC RECOMMENDATION:

The Planning Advisory Commission recommends the County Board

- adopt the staff report into the record;
- adopt the findings of fact;
- accept the application, testimony, exhibits, and other evidence presented into the record; and

APPROVE the request from Carl Fox for a CUP to establish a business primarily serving the ag. community.

Subject to the following conditions:

- 1. Activities shall be conducted according to submitted plans, specifications, and narrative unless modified by a condition of this CUP;
- 2. Primary hours of operation for the retail business shall be year-round, Monday through Friday, 8:00 AM to 5:00 PM;
- 3. On-street parking shall be prohibited;

- 4. On-street loading or off-loading shall be prohibited;
- 5. Compliance with all necessary State and Federal registrations, permits, licensing, and regulations;
- 6. Compliance with Goodhue County Zoning Ordinance including, but not limited to Article 23 A-3, Urban Fringe District; and
- 7. The Applicant should obtain a Building Permit approval from the Goodhue County Building Permits department prior to establishing the use.

Parcel # 47, 030, 1600

GOODHUE COUNTY CONDITIONAL/INTERIM USE PERMIT APPLICATION OF DISCONDING USE Management

PROPERTY OWNER INFORMATION		
ast Name Witmer	First Aaron	Email:
Street Address 39625 248+	h Aug	Phone
Goodhue	tate MN Zip 55027 Attach	
Mailing Address of Landowner: 39625	240th Ave, Goodhue 70th St. Mazeppa M	MN 55027
Site Address (if different than above): 200	Walnut St. Zumbas	to MN 5.599)
Lot Size 7.83 a.c. Structure	Dimensions (if applicable) 40×60	Pect.
Written justification for request including discus	Kequesting the us	existing nearby land uses will be minimized retail
We will be using an existing	ig building for wareho	use, retail, and office space.
the operations will not	i conflict with any near	by land uses.
DISCLAIMER AND PROPERTY OWNER	D CTONATURE	
AND THE RESERVE OF THE PARTY OF		
in applying for this variance is inaccurate or un	nvalid and void should the County determ	fanagement Department is accurate and true. I nine that information supplied by me, the applicant above mentioned agent to represent me and my
in applying for this variance is inaccurate or un oroperty in the above mentioned matter. Signature of Landowner:	nvalid and vold should the County determ true. I hereby give authorization for the a	nine that information supplied by me the applicant
in applying for this variance is inaccurate or un property in the above mentioned matter. Signature of Landowner:	nvalid and vold should the County determ true. I hereby give authorization for the a	nine that information supplied by me, the applicant above mentioned agent to represent me and my
in applying for this variance is inaccurate or un property in the above mentioned matter. Gignature of Landowner: Gignature of Agent Authorized by Agent: CANTON COWNSHIP INFORMATION	nvalid and void should the County determitive. I hereby give authorization for the and the standard of the sta	Date 5-25-20 If no please have township complete below:
in applying for this variance is inaccurate or un property in the above mentioned matter. Signature of Landowner: Signature of Agent Authorized by Agent: Cartownship Information By signing this form, the Township acknowledges in the application is rendered in application is rendered in the applying for this variance is inaccurate or unproperty in the above mentioned matter. Signature of Landowner:	Township Zoning Permit Attached?	Date 5-25-20 If no please have township complete below: quest stated above. In no way does signing
in applying for this variance is inaccurate or un property in the above mentioned matter. Signature of Landowner: Signature of Agent Authorized by Agent: Carthy TOWNSHIP INFORMATION	Township Zoning Permit Attached?	Date 5-25-20 If no please have township complete below: quest stated above. In no way does signing
in applying for this variance is inaccurate or un property in the above mentioned matter. Signature of Landowner: Signature of Agent Authorized by Agent: TOWNSHIP INFORMATION By signing this form, the Township acknow this application indicate the Township's of	Township Zoning Permit Attached? [wiedges being made aware of the reficial approval or denial of the requestions.]	Date 5-25-20 If no please have township complete below: quest stated above. In no way does signing st.
in applying for this variance is inaccurate or un or operty in the above mentioned matter. Signature of Landowner: Carpy Signature of Agent Authorized by Agent: Carpy TOWNSHIP INFORMATION By signing this form, the Township acknow this application indicate the Township's of Signature	Township Zoning Permit Attached? [wiedges being made aware of the reficial approval or denial of the requestions.]	Date 5-25-20 If no please have township complete below: quest stated above. In no way does signing st.
in applying for this variance is inaccurate or un or operty in the above mentioned matter. Signature of Landowner: Carpy Signature of Agent Authorized by Agent: Carpy TOWNSHIP INFORMATION By signing this form, the Township acknow this application indicate the Township's of Signature	Township Zoning Permit Attached? [wiedges being made aware of the reficial approval or denial of the requestrible.	Date 5-25-20 If no please have township complete below: quest stated above. In no way does signing st.
in applying for this variance is inaccurate or un or operty in the above mentioned matter. Signature of Landowner: County in the above mentioned matter. Signature of Agent Authorized by Agent: County Information By signing this form, the Township acknow this application indicate the Township's of Signature Comments: County Section County FEE \$	Township Zoning Permit Attached? [wiedges being made aware of the reficial approval or dehial of the requestion of the region of the reficial approval or dehial of the requestion of the reques	Date 5-25-20 If no please have township complete below: quest stated above. In no way does signing st. Date 5-27-20
actionwedge that this application is rendered it in applying for this variance is inaccurate or un property in the above mentioned matter. Signature of Landowner: County Section County Section County Section County FEE \$ Applicant requests a CUP/IUP pursuant to Article Applicant requests a CUP/IUP pursuant to Article Control of this specification is rendered it in application in application in application is rendered it in application in applic	Township Zoning Permit Attached? [wiedges being made aware of the reficial approval or dehial of the requestion of the region of the reficial approval or dehial of the requestion of the reques	Date 5-25-20 If no please have township complete below: quest stated above. In no way does signing st. Date 5-27-20
accommended that this application is rendered in in applying for this variance is inaccurate or un property in the above mentioned matter. Signature of Landowner: Comments: Comments: Comments: Comments:	Township Zoning Permit Attached? [wiedges being made aware of the reficial approval or dehial of the requestion of the region of the reficial approval or dehial of the requestion of the reques	Date 5-25-20 If no please have township complete below: quest stated above. In no way does signing st. Date 5-27-20

GOODHUE COUNTY CONDITIONAL/INTERIM USE PERMIT APPLICATION

PROJECT SUMMARY

Please provide answers to the following questions in the spaces below. If additional space is needed, you may provide an attached document.

1.	Description of purpose and planned scope of operations (including retail/wholesale activities). Ne will be using these building for storage and retail of milking
	equipment and dairy supplies.
	Planned use of existing buildings and proposed new structures associated with the proposal. Buildings will be used for warehouse space and a small store
CHICAGO I	Proposed number of non-resident employees.
	Proposed hours of operation (time of day, days of the week, time of year) including special events n within the normal operating schedule. Normal hours would be 8 to 5 monday to friday.
	occassionally costomers or employees will stop to pick up parts outside of normal hours Planned maximum capacity/occupancy.
	Traffic generation and congestion, loading and unloading areas, and site access. We will used the drive off of hwy 58 to access the buildings
eo	Hatched map. traffic will be about 5-10 vehicles per day
7.	Off-street parking provisions (number of spaces, location, and surface materials). Scarel parking area in front of building for 4 vehicles
8.	Proposed solid waste disposal provisions.
W	Proposed sanitary sewage disposal systems, potable water systems, and utility services. a are not proposing using any sewage or water system. Electricity is supplied by Excel energy

10. Existing and proposed exterior lighting.
Existing building has a light on the south and east sides
we will not be adding any more lights
11. Existing and proposed exterior signage.
Eucrently there is no signage we are proposing one lighted
4x6 sign along hwy 58 and a banner on the south side of the
12. Existing and proposed exterior storage.
None exist, we are proposing a pipe rack on the north side of
the building 4 ft. wide 20 ft. long 8 ft. high
13. Proposed safety and security measures.
we will not use any security system
14. Adequacy of accessibility for emergency services to the site. The property is easily accessed from 58 or walnut st.
15. Potential for generation of pairs, oder, or dust and proposed mitigation measures
15. Potential for generation of noise, odor, or dust and proposed mitigation measures. Generation of noise, dust, or odor will be very minimal
y start of the sta
16. Anticipated landscaping, grading, excavation, filling, and vegetation removal activities. We will be adding gravel to the drive way
We will be assertly give. To the city
17. Existing and proposed surface-water drainage provisions. Currently whater drains to a culvet under 58. we are not
proposing any changes
1 . 3
18. Description of food and liquor preparation, serving, and handling provisions. we will not be preparing or serving food atthis site
19. Provide any other such information you feel is essential to the review of your proposal.

To Whom this may concern;

I Aaron Witmer, owner of property at 206 Walnut St. Zumbrota, MN do hereby give permission for Milker Medic business to use the east driveway of my property at said address to access the premises adjacent at parcel no. 47.030. 1600 to the north to be used for their Milker Medic business.

Claron Westman 5-26-20

Aaron Witmer

PLANNING COMMISSION GOODHUE COUNTY, MN June 15, 2020 MEETING MINUTES DRAFT

- Adopt the findings of fact;
- Accept the application, testimony, exhibits and other evidence presented into the record;
 and

Recommend that the County Board of Commissioners **APPROVE** the CUP request submitted by Dale Dicke (owner/operator) to establish a 572.05 Animal Unit Feedlot with an animal waste storage pit of up to 606,129 gallons. Subject to the following conditions:

- 1. The Feedlot expansion shall be constructed according to submitted plans, specifications and narrative unless modified by a condition of this CUP.
- 2. Applicants shall obtain Building Permit approvals from the Goodhue County Land Use Management Department prior to establishing the new barn;
- 3. Compliance with Goodhue County Zoning Ordinance including, but not limited to, Article 21 (Agriculture Protection District) and Article 13 (Confined Feedlot Regulations);
- 4. Compliance with all necessary State and Federal registrations, permits, licensing and regulations.

Motion carried 6:0.

PUBLIC HEARING: CUP Request for Commercial/Industrial Use Primarily Intended to Serve the Ag. Community

Request for CUP, submitted by Carl Fox (Applicant) and Aaron Witmer (Owner), to operate a milker equipment parts and equipment storage, repair and sales business in the A-3, Urban Fringe District. Parcel 47.030.1600. TBD HWY 58 BLVD, Zumbrota, MN 55992. Part of the E ½ of the NW ¼ of Section 30 TWP 110 Range 15 in Zumbrota Township.

Bechel presented the staff report and attachments.

Chair Nesseth opened the Public Hearing

No one spoke for or against the request.

⁵After Chair Nesseth called three times for comments it was moved by Commissioner Pettit and seconded by Commissioner Fox to close the Public Hearing.

Motion carried 6:0

Commissioner Stenerson questioned whether the Hours of Operation stated in Condition 2 could be flexible for emergency repairs.

Staff stated that the Applicant noted on their application that occasionally customers or employees may be on site outside of the proposed hours of operation.

Commissioner Pettit suggested Condition 2 be modified to state "Primary hours of operation for the retail store..."

It was moved by Commissioner Pettit and seconded by Commissioner Fox to:

- Adopt the staff report into the record;
- Adopt the findings of fact:
- Accept the application, testimony, exhibits and other evidence presented into the record;
 and

PLANNING COMMISSION GOODHUE COUNTY, MN June 15, 2020 MEETING MINUTES DRAFT

Recommend the County Board of Commissioners **APPROVE** the request from Carl Fox (Applicant) and Aaron Witmer (Owner) for a CUP to establish a business primarily serving the ag. community. Subject to the following conditions:

- 1. Activities shall be conducted according to submitted plans, specifications and narrative unless modified by a condition of this CUP;
- 2. Primary hours of operation for the retail store shall be year-round, Monday through Friday, 8:00 AM to 5:00 PM;
- 3. On-street parking shall be prohibited;
- 4. On-street loading or off-loading shall be prohibited;
- 5. Compliance with all necessary State and Federal registrations, permits, licensing and regulations;
- 6. Compliance with Goodhue County Zoning Ordinance including, but not limited to Article 23 A-3, Urban Fringe District; and
- 7. The Applicant should obtain a Building Permit approval from the Goodhue County Building Permits department prior to establishing the use.

Motion Carried 6:0

<u>TABLED: Text Amendments to Articles 10 (Definitions), 11 (Performance Standards), 20 (Table of Uses), 22 (A2 Zoning District), 25 (B1 Zoning District), 27 (B2 Zoning District) and 28 (Industrial Zoning District)</u>

Consider proposed text amendments to Goodhue County Zoning Ordinance to allow "Exterior Storage Yards" as a permitted use in the B-1 (General Business District), B-2 (Highway Business), and Industrial Districts and to consider the use in the A-1 (Agriculture Protection), A-2 (General Agriculture), and A-3 (Urban Fringe) Districts.

Bechel presented the staff report and attachments.

Commissioner Nesseth questioned why exterior storage yards are needed as a use in Goodhue County.

Bechel stated that this request was initially brought to the Planning Commission by a property owner requesting the use in Commercial and the A-2 District. Staff has prepared an alternative proposal for the Commission to consider. He noted that the proposed use is similar to other permitted uses in the Business and Industrial Districts.

Commissioner Pettit stated that she is against the proposed use in the Agricultural Districts.

Commissioner Stenerson questioned about storing agricultural equipment on private property and whether that would be considered exterior storage.

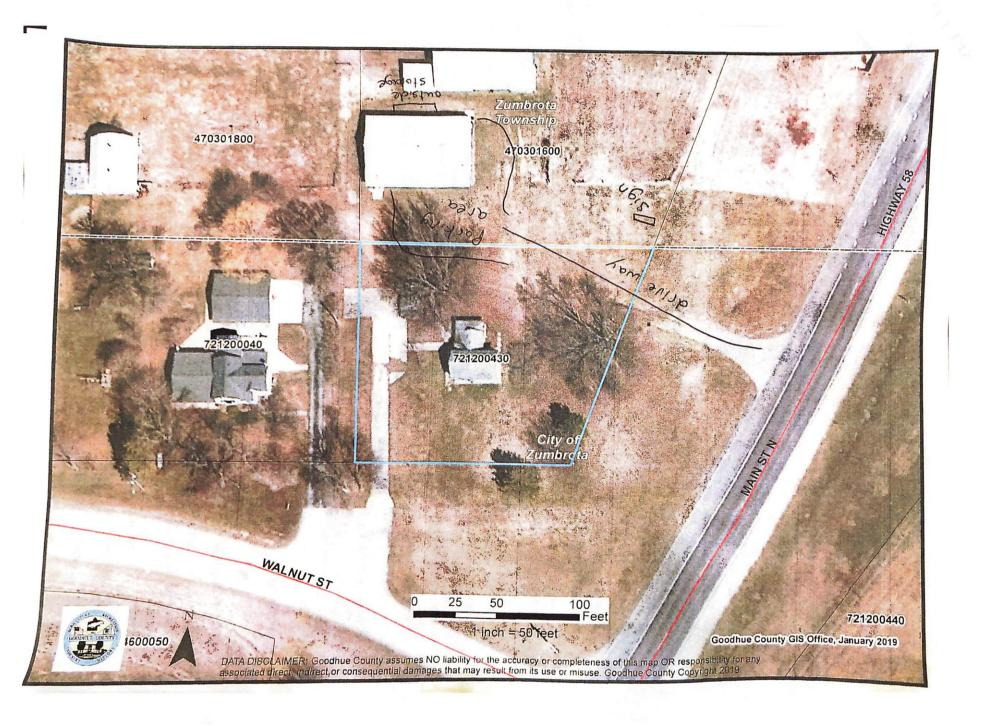
Staff noted that storage of agricultural equipment would not require an Exterior Storage Yard permit in an Agricultural Zone.

Hanni noted that the previous text amendment request by a property owner was denied at the last meeting and staff has proposed two options for a definition for Exterior Storage Yards.

Commissioner Stenerson stated that he agrees that the proposed Exterior Storage Yards use is not good for agricultural districts.

Commissioner Miller stated that he does not want this use permitted in agricultural districts.

Hanni clarified that the commissioners do not want to allow exterior storage yards in agricultural districts and that this would be outdoor storage, not storage in a barn or structure.



MAP 01: PROPERTY OVERVIEW



PLANNING COMMISSION


Public Hearing June 15, 2020

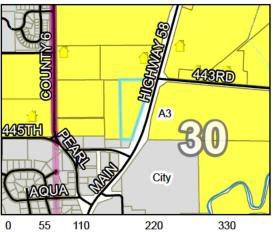
Carl Fox (Applicant) and Aaron Witmer (Owner) A-3 Zoned District

Part of the E 1/2 of the NW 1/4 of Section 30 TWP 110 Range 15 in Zumbrota Township

Request for CUP to operate a milk truck parts and equipment storage, repair and sales business

Legend





DATA DISCLAIMER: Goodhue County assumes NO liability for the accuracy or completeness of this map OR responsibility for any associated direct, indirect, or consequential damages that may result from its use or misuse. Goodhue County Copyright 2020. N

US Feet

2018 Aerial Imagery Map Created May, 2020 by LUM

Goodhue County Land Use Management

Goodhue County Government Center | 509 West Fifth Street | Red Wing, Minnesota 55066

Lisa M. Hanni, L.S. Director

Building | Planning | Zoning Telephone: 651.385.3104 Fax: 651.385.3106



County Surveyor / Recorder

Environmental Health | Land Surveying | GIS Telephone: 651.385.3223 Fax: 651.385.3098

To: County Board

From: Land Use Management Meeting Date: July 7, 2020 Report date: June 30, 2020

CONSIDER: CUP Request for Feedlot Expansion (Dicke)

Request for CUP, submitted by Dale Dicke (owner/operator), for expansion of an existing Feedlot above 500 Animal Units and construction of an animal waste storage pit exceeding 500,000 gallons.

Application Information:

Applicant: Dale Dicke (owner/operator)

Address of zoning request: 20699 County 52 BLVD, Goodhue, MN 55027

Parcel(s): 33.004.1400

Abbreviated Legal: The SE 1/4 of Section 4 TWP 111 Range 15 in Goodhue Township

Township Information: Goodhue Township confirmed acknowledgment of the Applicant's proposal via email sent on May 22, 2020. The Applicant has completed the Township Building Permit approval form which has been signed by Goodhue Township without comments/conditions.

Zoning District: A1 (Agriculture Protection District)

Attachments and links:

Application and submitted project summary (excerpt of submitted materials; full submittal available from LUM Department upon request)

June 15, 2020 DRAFT Planning Commission Meeting Minutes

Site Map(s)

Feedlot Officer Odor OFFSET calculations (Kelsey Petit)

Goodhue County Zoning Ordinance (GCZO):

http://www.co.goodhue.mn.us/DocumentCenter/View/2428

Background:

The Applicants are requesting Conditional Use Permit (CUP) approval to expand an existing Feedlot operation from 244 animal units to 572.05 animal units. The proposal includes construction of a new slat barn with a below-grade storage pit with a proposed maximum storage capacity of 606,129 gallons. The proposed barn and pit would be located on land currently occupied by open feeding pens and when finished would provide space for up to 300-head of beef cattle. The planned expansion will allow the family farming operation to increase labor and operational efficiencies as well as improve on-site manure management.

The property is currently a registered Feedlot in good standing. The Goodhue County Zoning Ordinance (GCZO) requires CUP approval for all Feedlots exceeding 500 Animal Units in the A1 District and any animal waste storage pits exceeding 500,000 gallons. The property does not currently operate under a Conditional Use Permit as there are less than 500 animal units on-site and the Applicant's utilize a solid manure pack system for managing wastes that does not include liquid storage.

Goodhue County Zoning Ordinance: Article 4 Conditional/Interim Uses

No CUP/IUP shall be recommended by the County Planning Commission unless said Commission specifies facts in their findings for each case which establish the proposed CUP/IUP will not be injurious to the use and enjoyment of other property in the immediate vicinity for the purposes already permitted, will not substantially diminish and impair property values within the immediate vicinity, will not impede the normal

and orderly development and improvement of surrounding vacant property for uses predominant to the area, that adequate measures have been, or will be, taken to provide utilities, access roads, drainage, and other necessary facilities, to provide sufficient off-street parking and loading space, to control offensive odor, fumes, dust, noise, and vibration so that none of these will constitute a nuisance, and to control lighted signs and other lights in such a manner that no disturbance to neighboring properties will result.

Project Summary:

Property Information:

- The farm is located on a 160-acre parcel (approximate). Dale Dicke's residence is located on the parcel.
- The property and all adjacent properties are zoned A1. Surrounding land uses are primarily agricultural (feedlots and row-crop agriculture). There is low to medium residential density in the immediate vicinity with 6 homes within a half-mile of the site.
- The barn would be accessed by existing driveways from County 52 BLVD (aggregate road) at the southern portion of the parcel. Emergency vehicle access appears adequate to service the property.
- Existing parking and unloading space would be available for the new barn.

Feedlot Facilities:

- The Applicants are proposing to construct a 70-foot x 120-foot cattle confined feeding barn with a proposed 52-foot x 140-foot below-grade concrete manure pit.
- The barn and manure storage areas have been designed by ProAg Engineering, a Minnesota licensed engineering firm.
- There are 7 existing sheltered livestock areas (including calf hutches) as well as multiple open-air feeding pens. One existing cattle barn is planned to be removed after completion of the proposed barn (as noted on attached maps). Additional facilities include feed and grain storage silos, bags, and bins, and multiple machinery storage/repair buildings.

Animal Units/Setbacks:

• The Applicants are proposing to register an additional 300 head of Beef Feeder cattle resulting in a total of 572.05 Animal Units as shown below. Dairy cattle, calf, and chicken numbers have also been slightly changed from the last registration (2017) to reflect current operations.

Animal Type	A.U. Factor	# of Animals	Animal Units
Dairy Cattle			
Heifer	0.7	20	14
Calf	0.2	125	25
Beef Cattle			
Slaughter Steer/Stock cow	1.0	200	200
Feeder Cattle	0.7	330	231
Cow and Calf Pair	1.2	85	102
Chickens	1		
Layers 5lbs. and over – dry manure system	.005	10	0.05

Total Animal Units 572.05

- Expansions on existing Feedlots are required to be setback at least 91% Odor Annoyance-Free Rating distance (as determined by the Odor OFFSET Evaluation Model) from existing dwellings. A 430-foot setback is required for the facility to meet a 91% Odor Annoyance-Free Rating.
- The nearest dwelling (owned by Audrey Hadler) is located 1,640 feet southwest of the proposed Feedlot expansion. At that distance, a 98% Odor Annoyance-Free Rating is achieved.

The Feedlot is over 2.5 miles the nearest city (Goodhue).

- There are currently 8 dwellings located in section 04. As an A1 zoned section, a maximum of 4 dwellings are allowed in the section. The sections east, south, and west of the site are also zoned A1 and have either met or exceeded their available dwelling density. The section north of the site is zoned A2 and has 4 dwellings where 12 are allowed (one per 1/4 1/4). Future development in section 33 of Featherstone Township would be difficult due to topographic and accessibility challenges.
- ProAg Engineering completed a desktop wetlands review and karst features inventory. No
 wetland features were noted within the project area and the nearest potential sinkhole is greater
 than 1,000 feet southwest of the site.
- The proposed Feedlot is sited to comply with all other setback standards of the GCZO including property lines, wells, septic systems, Shoreland, Floodplains, sinkholes, and Blufflands. The site is not located within an abandoned quarry.

Drainage/Landscaping:

- The site has minor topographic relief with slopes ranging from 3-6% in the project area. The facility would be sited on a lower portion of the site from the existing dwelling and some barns. Drainage for the property generally flows north via a series of existing in-field grassed waterways before finally out-letting into Hay Creek approximately 1 mile north of the farm.
- The plans call for a combination of silt fencing, bale check, and earthen dikes around the perimeter of the excavation to prevent stormwater erosion during the construction phase. A perimeter tile is proposed around the new barn that would be interconnected to an existing field tile drainage system to aid drainage around the structure and allow on-going monitoring of the manure pit.
- An NPDES permit is not required for this project as it will create less than one acre of impervious area. A Stormwater Pollution Prevention Plan (SWPPP) has been prepared by the engineer to prevent erosion on site.

Goodhue County Soil and Water Conservation District Technician/Water Planner Beau Kennedy offered the following comments regarding the proposal:

It is located in the Hay Creek watershed. The plan properly identifies stormwater BMPs to be implemented on site. These BMPs should be mentioned again at the preconstruction meeting to ensure installation and follow inspection procedures laid out in the attached document from the consultant. The project will provide additional manure storage to help with proper timing of application to utilize nutrients more efficiently.

Nutrient/Waste Management:

Animal waste will be collected via a manure containment pit beneath the new barn until it can later be field-applied as fertilizer. The pits are subject to MPCA inspection throughout the construction process to ensure structural integrity and conformance with approved engineered plans. The proposed pit would hold up to 606,129 gallons and provide 385 days worth of on-site storage capacity allowing the operation greater flexibility in determining when to land apply manure.

Manure Storage Area	Status	Туре	Length	Width	Depth	Capacity (Gallons)
New Slat Barn	Proposed	Concrete Pit	141.7'	52.0'	11'	606,129

- The manure pit has an "Operation, Inspection, and Maintenance Plan" which includes records retention and quarterly monitoring of liquid levels to ensure the pit is properly functioning.
- A preliminary Nutrient Management Plan has been submitted for review to the Goodhue County Feedlot Officer. The Applicants plan to field apply manure via "knife injection" during the early fall. Existing "manure pack" wastes are field applied using a solids spreader followed by tillage incorporation. A final review and approval of the Applicants' Nutrient Management Plan will be required before completion of the Feedlot Registration process.
- An Animal Mortality Plan is currently in place at the facility. The Applicants utilize composting as
 the primary method of disposal of deceased animals. The earthen bottom compost pile would be

- approximately 40-feet x 50-feet and will be sited off the northeast corner of the new barn.
- The barn will be "total confinement" to reduce off-site odor impacts. Additional odor control/reduction measures include prompt cleanup of feed spills and prevention of manure buildup around gates and feeders.
- It should be noted that any wastewater from showers, hand wash sink, bathrooms, or any other source of human sewage cannot be comingled and must be treated by a septic system permitted by Goodhue County Environmental Health. The existing dwelling is served by an individual septic system.

There is an existing well on the property approximately 500 feet from the proposed facilities. Wells are subject to permit approval and inspection from the Goodhue County Environmental Health Department.

County Feedlot Officer Comments:

Goodhue County Feedlot Office Kelsey Petit offered the following comments:

"The Dicke's will have enough land to apply the beef and dairy manure for this feedlot operation. They state in the manure management planner that they can apply on 489 acres and more if needed. The applicants are taking all protective measures to meet state and county requirements to provide sufficient protection of water resources."

PAC Findings of Fact:

- 1. The proposed Feedlot expansion and manure storage pit does not appear injurious to the use and enjoyment of properties in the immediate vicinity for uses already permitted, nor would it substantially diminish and impair property values in the immediate vicinity. The use is located in an A1 (Agriculture Protection) zone which is intended to allow for large-scale agricultural operations. Large separation distances and low residential density in the vicinity buffer the Feedlot from existing non-compatible uses in the surrounding area. The use appears harmonious with the established uses in the vicinity which include primarily cropland and animal agriculture operations.
- 2. The Feedlot expansion and liquid manure storage pit is not anticipated to impede the normal and orderly development or improvement of surrounding vacant property for uses predominant to the area. All dwellings not owned by the Applicant exceed the minimum setback standards required by ordinance. The expansion achieves a 98% Odor Annoyance Free Rating due to its configuration and distance from existing non-farm uses where 91% is the minimum allowed by ordinance. The proposal meets or exceeds all the other development standards of the Goodhue County Zoning Ordinance and appears compatible with adjacent land uses.
- 3. A review of the Applicant's submitted project summary indicates adequate utilities, access roads, drainage, and other necessary facilities are available to accommodate the proposed use.
- 4. The facility has existing means to provide sufficient off-street parking and loading space to serve the proposed use and meet the Goodhue County Zoning Ordinance's parking requirements.
- 5. The submitted plans detail adequate measures to prevent or control offensive odor, fumes, dust, noise, and vibration so that none of these will constitute a nuisance. The new barn and manure pit are "total confinement" and liquid manure is field applied via "knife injection" to minimize odor and fume impacts to surrounding landowners.

Staff Recommendation:

The Planning Advisory Commission recommends the County Board

- adopt the staff report into the record;
- adopt the findings of fact;
- accept the application, testimony, exhibits, and other evidence presented into the record; and

APPROVE the CUP request, submitted by Dale Dicke (owner/operator) to establish a 572.05 Animal Unit Feedlot with an animal waste storage pit of up to 606,129 gallons. Subject to the following conditions:

1. The Feedlot expansion shall be constructed according to submitted plans, specifications, and

- narrative unless modified by a condition of this CUP;
- 2. Applicants shall obtain Building Permit approvals from the Goodhue County Land Use Management Department prior to establishing the new barn;
- 3. Compliance with Goodhue County Zoning Ordinance including, but not limited to, Article 21 (Agriculture Protection District) and Article 13 (Confined Feedlot Regulations);
- 4. Compliance with all necessary State and Federal registrations, permits, licensing, and regulations.

PLANNING COMMISSION GOODHUE COUNTY, MN June 15, 2020 MEETING MINUTES DRAFT

The meeting of the Goodhue County Planning Advisory Commission was called to order at 6:00 PM by Land Use Director Lisa Hanni at the Goodhue County Government Center, Basement IT Conference Room in Red Wing.

Roll Call

Commissioners Present virtually via GoToMeeting: Barney Nesseth, Richard Miller, Sarah Pettit, Howard Stenerson, Darwin Fox, and Tom Drazkowski

Commissioners Absent: Marc Huneke, Tom Gale, and Richard Nystuen

Staff Present: Land Use Director Lisa Hanni, Zoning Administrator Ryan Bechel, and Zoning Assistant Samantha Pierret

Commissioner Nesseth was appointed Chair Pro Tem for the meeting

1. Approval of Agenda

¹Motion by Commissioner Miller; seconded by Commissioner Drazkowski to approve the meeting agenda.

Motion carried 6:0.

2. Approval of Minutes

²Motion by Commissioner Miller; seconded by Commissioner Fox to approve the previous month's meeting minutes.

Motion carried 6:0.

3. Conflict/Disclosure of Interest

There were no reported conflicts/disclosures of interest.

4. Public Hearings

PUBLIC HEARING: CUP Request for Feedlot Expansion (Dicke)

Request for CUP, submitted by Dale Dicke (owner/operator), for expansion of an existing Feedlot above 500 Animal Units and construction of an animal waste storage pit exceeding 500,000 gallons. Parcel 33.004.1400. 20699 County 52 BLVD, Goodhue, MN 55027. The SE ½ of Section 4 TWP 111 Range 15 in Goodhue Township. A-1 Zoned District.

Bechel presented the staff report and attachments.

Chair Nesseth opened the Public Hearing.

No one spoke for or against the request.

After Chair Nesseth called three times for comments it was moved by Commissioner Stenerson and seconded by Commissioner Fox to close the Public Hearing.

Motion carried 6:0

⁴It was moved by Commissioner Pettit and seconded by Commissioner Stenerson for the Planning Advisory Commission to:

• Adopt the staff report into the record;

PLANNING COMMISSION GOODHUE COUNTY, MN June 15, 2020 MEETING MINUTES DRAFT

- Adopt the findings of fact;
- Accept the application, testimony, exhibits and other evidence presented into the record;
 and

Recommend that the County Board of Commissioners **APPROVE** the CUP request submitted by Dale Dicke (owner/operator) to establish a 572.05 Animal Unit Feedlot with an animal waste storage pit of up to 606,129 gallons. Subject to the following conditions:

- 1. The Feedlot expansion shall be constructed according to submitted plans, specifications, and narrative unless modified by a condition of this CUP.
- 2. Applicants shall obtain Building Permit approvals from the Goodhue County Land Use Management Department prior to establishing the new barn;
- 3. Compliance with Goodhue County Zoning Ordinance including, but not limited to, Article 21 (Agriculture Protection District) and Article 13 (Confined Feedlot Regulations);
- 4. Compliance with all necessary State and Federal registrations, permits, licensing, and regulations.

Motion carried 6:0.

PUBLIC HEARING: CUP Request for Commercial/Industrial Use Primarily Intended to Serve the Ag. Community

Request for CUP, submitted by Carl Fox (Applicant) and Aaron Witmer (Owner), to operate a milker equipment parts and equipment storage, repair, and sales business in the A-3, Urban Fringe District. Parcel 47.030.1600. TBD HWY 58 BLVD, Zumbrota, MN 55992. Part of the E ½ of the NW ¼ of Section 30 TWP 110 Range 15 in Zumbrota Township.

Bechel presented the staff report and attachments.

Chair Nesseth opened the Public Hearing

No one spoke for or against the request.

⁵After Chair Nesseth called three times for comments it was moved by Commissioner Pettit and seconded by Commissioner Fox to close the Public Hearing.

Motion carried 6:0

Commissioner Stenerson questioned whether the Hours of Operation stated in Condition 2 could be flexible for emergency repairs.

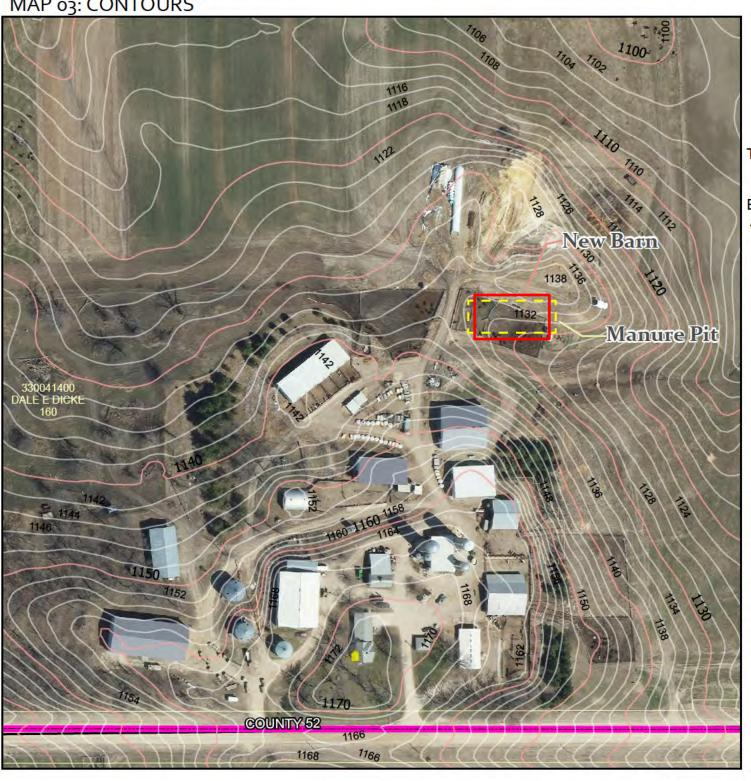
Staff stated that the Applicant noted on their application that occasionally customers or employees may be on-site outside of the proposed hours of operation.

Commissioner Pettit suggested Condition 2 be modified to state "Primary hours of operation for the retail store..."

It was moved by Commissioner Pettit and seconded by Commissioner Fox to:

- Adopt the staff report into the record;
- Adopt the findings of fact:
- Accept the application, testimony, exhibits and other evidence presented into the record;
 and

MAP 03: CONTOURS



PLANNING COMMISSION

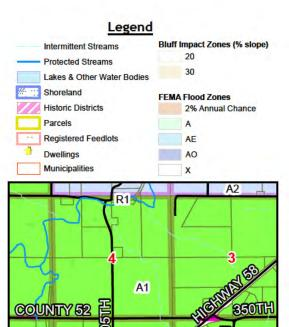
Public Hearing June 15, 2020

Dale Dicke (Owner/Operator)

A-1 Zoned District

The SE 1/4 of Section 4 TWP 111 Range 15 in Goodhue Township

Expansion of an existing Feedlot above 500 Animal Units and construction of an animal waste storage pit over 500,000 gallons



DATA DISCLAIMER: Goodhue County assumes NO liability for the accuracy or completeness of this map OR responsibility for any associated direct, indirect, or consequential damages that may result from its use or misuse. Goodhue County Copyright 2020.

220

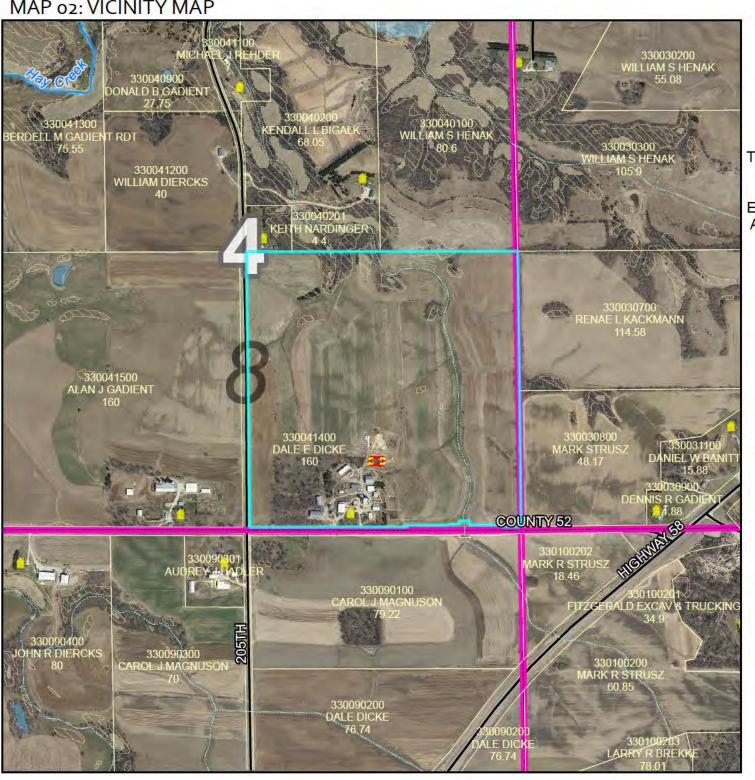
330 **US Feet**

2018 Aerial Imagery Map Created June, 2020 by LUM

110

55

MAP 02: VICINITY MAP



PLANNING COMMISSION

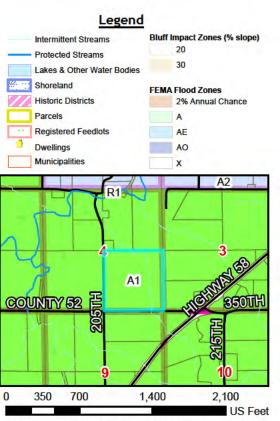
Public Hearing June 15, 2020

Dale Dicke (Owner/Operator)

A-1 Zoned District

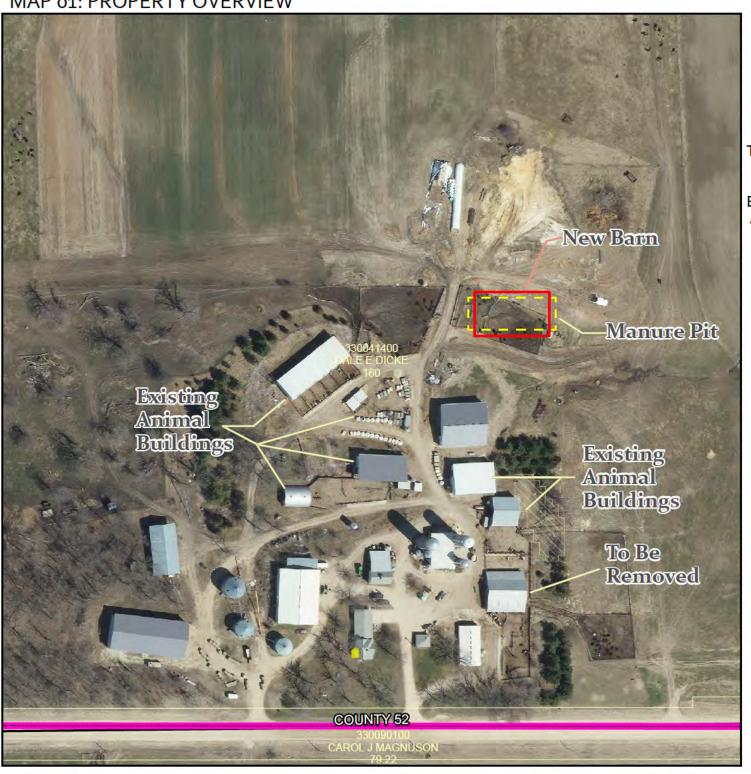
The SE 1/4 of Section 4 TWP 111 Range 15 in Goodhue Township

Expansion of an existing Feedlot above 500 Animal Units and construction of an animal waste storage pit over 500,000 gallons



DATA DISCLAIMER: Goodhue County assumes NO liability for the accuracy or completeness of this map OR responsibility for any associated direct, indirect, or consequential damages that may result from its use or misuse. Goodhue County Copyright 2020.

2018 Aerial Imagery Map Created June, 2020 by LUM MAP 01: PROPERTY OVERVIEW



PLANNING COMMISSION

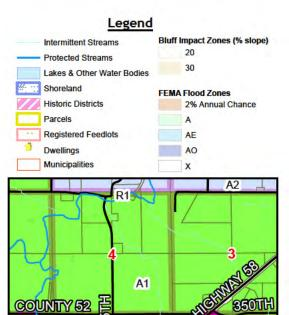
Public Hearing June 15, 2020

Dale Dicke (Owner/Operator)

A-1 Zoned District

The SE 1/4 of Section 4 TWP 111 Range 15 in Goodhue Township

Expansion of an existing Feedlot above 500 Animal Units and construction of an animal waste storage pit over 500,000 gallons



DATA DISCLAIMER: Goodhue County assumes NO liability for the accuracy or completeness of this map OR responsibility for any associated direct, indirect, or consequential damages that may result from its use or misuse. Goodhue County Copyright 2020.

220

2018 Aerial Imagery Map Created June, 2020 by LUM

110

55



330 **US Feet**













Odors From Feedlots Setback Estimation Tool

Farm Name	Dale Dicke and Sons		
Address or County	Goodhue County		
Evaluator	K. Petit CFO		
Date	6/3/2020		

Clear All

OFFSET Ver 2.0 University of Minnesota
021Q50

OFFSET	-
Annoyance-free	
91%	Ī

Source Edge to Nearest Neighbor (ft) 430
Source Edge to Property Line (ft) 600

Building Sources

Building Type		Width (ft)	Length (ft)	# of Similar Sources	Total Area (sqft)	Control Technology	% air treated
Dairy - free stall	~	70	120	1	8400	None	
None	~				0	None	
None	~				0	None	
None	-				0	None	
None	~	1			0	None	
None					0	None	
None	V 1				0	Biofilter	

AREA SOURCES

Source Description		Shape		Width (ft) (or Dia)	Length (ft)	Area (sqft)	Control Te	chnology
Steel or concrete tank	-	Rectangle	•	52	140	7280	None	-
None	-	Rectangle	-			0	None	-
None	-	Rectangle	•			0	None	-
None	-	Rectangle	-			0	None	-
None	-	Rectangle	-			0	None	
None	-	Rectangle	-			0	None	
None	-	Rectangle	-			0	None	-

Building Source	S
Add Source Typ	9
Name of Source	
Odor Flux (ou/s/m2)	
H2S Flux (ug/s/m2)	
NH3 Flux (ug/s/m2)	
Documentation	
Add a Control Ted	hnology
	Jilliology
	omiology
	imology
Name of technology Odor reduction (%) H2S reduction (%)	simology
Name of technology Odor reduction (%)	Simology
Name of technology Odor reduction (%) H2S reduction (%)	Jimology

Area Sources	
Add a Source T	ype
Name of Source	
Odor Flux (ou/s/m2)	
H2S Flux (ug/s/m2)	
NH3 Flux (ug/s/m2)	
Documentation	
The state of the s	nnology
Documentation	nnology
Documentation Add Control Tech	nnology
Add Control Tech	nnology
Add Control Tech Name of technology Odor reduction (%)	nnology

Odors From Feedlots Setback Estimation Tool

Clear All

OFFSET Ver 2.0 University of Minnesota

OFFSET Annoyance-free 98%

Source Edge to Nearest Neighbor (ft) 1640
Source Edge to Property Line (ft) 600

Building Sources

Building Type		Width (ft)	Length (ft) # of Similar Sources		Total Area (sqft)	Control Technology	% air treated
Dairy - free stall	-	70	120	1	8400	None	
None	-				0	None	
None	-				0	None	
None	V,				0	None	
None	-				0	None	
None	*				0	None	
None	~				0	Biofilter	

AREA SOURCES

Source Description		Shape		Width (ft) (or Dia)	Length (ft)	Area (sqft)	Control Technology	
Steel or concrete tank	-	Rectangle	-	52	140	7280	None	
None	-	Rectangle	-			0	None	
None	•	Rectangle	•			0	None	
None	-	Rectangle	-			.0	None	
None	-	Rectangle	-			0	None	
None	-	Rectangle	-			0	None	
None	-	Rectangle	-			0	None	

Add Source Type	
riad comico ijpo	
Name of Source	
Odor Flux (ou/s/m2)	
H2S Flux (ug/s/m2)	
NH3 Flux (ug/s/m2)	
Documentation	_
Add a Control Technology	
Add a Control Technology Name of technology	
Name of technology	
Name of technology Odor reduction (%)	

Area Sources	
Add a Source	Туре
Name of Source	
Odor Flux (ou/s/m2)	
H2S Flux (ug/s/m2)	
NH3 Flux (ug/s/m2)	
Documentation	
Documentation Add Control Tec	hnology
	hnology
Add Control Tec	hnology
Add Control Tec	hnology
Add Control Tec Name of technology Odor reduction (%)	hnology

RECEIVED

MAY 2 2 2020

Land Use Management

GOODHUE COUNTY CONDITIONAL/INTERIM USE PERMIT APPLICATION

Parcel # 330041406		Permit#720.002
PROPERTY OWNER INFORMATION		
Last Name Dicke	First Dale	Email:
Street Address 20699 (a 52	- Blod	Phone (
A		egal Description as Exhibit "A"
Authorized Agent	Phone	
Mailing Address of Landowner: Same	4	
Mailing Address of Agent:		
PROJECT INFORMATION		
Site Address (if different than above):	70110	a de ver d'accesses
Lot Size 160 acres Structure	Dimensions (if applicable) /UX ()	0 Building 0/ 52 x 140 cen
	Cathe Carrier	15 Dilling
Written justification for request including discus	ssion of how any potential conflicts with exis	sting nearby land uses will be minimized
In applying for this variance is inaccurate or un	supplied to Goodhue County Land Use Man	e that information supplied by me, the applicant
property in the above mentioned matter.	9.	C 14 2 2
Signature of Landowner: Dale	dicke	Date 5-18-2026
Signature of Agent Authorized by Agent:		
TOWNSHIP INFORMATION	Township Zoning Permit Attached?	If no please have township complete below:
By signing this form, the Township acknown this application indicate the Township's of		
Signature	Title	Date
Comments:		
COUNTY SECTION COUNTY FEE S	8350 RECEIPT #17263 (DATE PAID 5122120
Applicant requests a CUP/IUP pursuant to Artic		
What is the formal wording of the request?		
Shoreland Lake/Stream Name	2	oning District
Date Received Date of Publ	c Hearing DNR Notice _	City Notice
Action Taken:Approve Deny (Conditions:	

GOODHUE COUNTY CONDITIONAL/INTERIM USE PERMIT APPLICATION

PROJECT SUMMARY

Please provide answers to the following questions in the spaces below. If additional space is needed, you may provide an attached document.

1. Ca	Description of purpose and planned scope of operations (including retail/wholesale activities). ttle Feeding Operation from baby calves to market ready animals- sold to packing Company.
	Planned use of existing buildings and proposed new structures associated with the proposal. tilize older buildings for feed storage, and utilize new cattle feeding facility
to	o create labor efficiency as well as fully contain manure from the cattle in this facility
3.	Proposed number of non-resident employees.
4. —	Proposed hours of operation (time of day, days of the week, time of year) including special events not within the normal operating schedule. Normal operating schedule of a cattle farm.
5. —	Planned maximum capacity/occupancy
6.	Traffic generation and congestion, loading and unloading areas, and site access. No changes from current activity on our farm.
7.	Off-street parking provisions (number of spaces, location, and surface materials).
8.	Proposed solid waste disposal provisions. cattle slatted barn with a fully enclosed pit.
9.	Proposed sanitary sewage disposal systems, potable water systems, and utility services.

10. Existing and proposed exterior lighting.
11. Existing and proposed exterior signage. na
12. Existing and proposed exterior storage.
13. Proposed safety and security measures.
14. Adequacy of accessibility for emergency services to the site.
15. Potential for generation of noise, odor, or dust and proposed mitigation measures. No increase from current generation in any of these categories.
16. Anticipated landscaping, grading, excavation, filling, and vegetation removal activities. Excavate to pour cement for a pit.
17. Existing and proposed surface-water drainage provisions.
18. Description of food and liquor preparation, serving, and handling provisions.
19. Provide any other such information you feel is essential to the review of your proposal.

GOODHUE COUNTY Goodhue Township/County Zoning Application	PERMIT #_ Parcel #_ 3 3 06 4 14 00
APPLICANT INFORMATION Last Name Dicke Street Address 20099 Lo 52 Blwd City Goodhule State MM	Phone (
Township (Scoodholl 111 N PROJECT INFORMATION Site Address 2069 to 52 Blod Zoning District Lot Size 160 exercs Type of Project Caddle building Proposed Use Structure Type Frame As Oldy. Shoreland? YES	Range ISW Section 4 Structure Dimensions Pif - 52 x 140 Ag - cattle Feeding NO Replacement? YES \(\square\) NO \(\square\)
Lake/Stream Name Lake/Stream ID #	
DISCLAIMER AND SIGNATURE I hereby apply for a zoning permit and I acknowledge that the information conformance with the ordinances and codes of Goodhue County. The apple held responsible as representative of this project for any violation of co. County. This permit may be suspended or revoked if the permit has been or in violation of any ordinance or regulation of Goodhue County. All provious military with whether specified herein or not. Signature TOWNSHIP APPROVALS I hereby certify that the above described project has been approved by the Township Codes and Ordinances If constructed as indicated.	licant also understands by signing this application he / she could impliance with all applicable laws and ordinances of Goodhue issued in error or on the basis of incorrect information supplied isions of law and ordinances governing this type of work will be Date 5/22/2 3
Signature Brinda L. Hinsch	Title Clerk Date 4-15-20
Signature	Title Date
COUNTY APPROVALS	
Environmental Health Signature Application is Hereby [] GRANTED []DENIED to	Date ons and all other supporting data, unless specified hereinafter in
By order of Zoning Administrator/Planner:	Date
Additional Comments	

Zoning Permits will expire within one year of permit date approval

New Address:

GOODHUE SWCD 104 EAST 3RD AVENUE - PO Box 335 GOODHUE, MN 55027 651-923-5286 Ext 4

Feedlot registration form

Feedlot Program

Doc Type: Feedlo! Registration

Instructions: Minn. R. ch. 7020 requires most owners of livestock operations to provide information requested in this form to the Minnesota Pollution Control Agency (MPCA) at least once in a four-year cycle, unless a permit application has been made. Feedlots with a National Pollutant Discharge Elimination System (NPDES) or State Disposal System (SDS) permit cannot use this form to document change of name or ownership.

Facility name and a	dress 🖾 The Infor	mation below reflec	ts a change to the n	ame of ал existing re	gistered facility.
Facility name:	le Dicke	- Son's			049-73273
Facility Address: 20	699 CO 52	Bluck		-	33-004-140
city: Goodfue			State: M		55027
Phone:	Email:				· ·
Ownership informati	on 🛭 The information	on below reflects a	change of ownership	of an existing regist	ered facility
Feedlot owner	Şame as feedlot name ar	nd address	Contact person		ot owner Information
Name: Dale, A		cre	-		
	52 Blul				
City: Goodhup		State: MW			
Phone:			Phone:		Zlp:
Email: _a					
Facility locational inf	ormation				
County: Goodhu		City/Town	John (Jord)	NA STATE OF THE ST	
Township	Range	Section	1 % Secti	on 1	4 of 4 Section
(26-71 or 101-168)	(1-51)	(1-36)	(NW, NE, SI	W, SE) (N	W, NE, SW, SE)
	151	ч	SE		W
Any surface waters or tile i	ntakes within 1,000 fee	et of the facility? (If	Yes, Indicate types belo	ow)	Yes No
☐ Lake/Pond larger th	an 25 acres 🗌 Wetlar	nd 🔲 Dralnage dite	h River/Stream/	Creek Tile Intake	
Is any part of the facility wi	thin 300 feet of a river/	stream?			☐ Yes ☑ No
Any part of the facility local Any part of the facility local	ed within a delineated ed within designated s	11000 piain (100 yea horeland?	r flood)'?		Yes No
Any part of the facility withi	n 300 feet of a known	sinkhole?			☐ Yes 🛱 No ☐ Yes 🔯 No
					SHARRISH SHOW SHOWS
Facility operations inf	Offication (indicate	components that a	re currently part of y	our livestock or poul	
Animals on pasture for pa		en i mierrinaciono			Yes No
Open lots (dirt, concrete, or Buildings that are designe	ilner) that are designed	as animai noiding	areas		Yes No
If yes to either above, v			ung areas		Yes No
animal holding area to	a well?(Including unused	or unsealed wells)	75 feet		
A liquid manure storage st	ruclure				☐ Yes ☑ No
A manure stockpile (solid r					Yes No
If yes to either above, w	hat is the shortest dist	ance from a			
manure storage area to			feet		
If you closed a liquid manu			ckpile since your las	\\	W: 1000 E
Date closed:	☐ Liquid ☐ Solid s	storage torage	Date closed:	H;	lquid storage Solid storage
				⊔`	Juliu atorage

If you currently do not maintain animals at the site, list the date that you last had animals (mm/dd/yyyy):

Enter in column C the maximum number of animals that you have maintained (standing herd or flock size) at the facility at any given time in the past five years.

Then calculate the animal units in column D by multiplying the value in column C by the value in column B.

Α	В	С	D
Animal type	Animal unit factor	Maximum number (head) maintained at anytime in past 5 years	Animal Units (B x C)
Dairy - mature cow (milked or dry) over 1,000 lbs.	1.4		
Dairy - mature cow (milked or dry) under 1,000 lbs.	1.0		
Dairy - helfer	0.7	20	14
Dairy - calf	0.2	125	25
Beef - slaughter steer or stock cow	1.0	200	200
Beef - feeder cattle (stocker or backgrounding) or helfer	0.7	330	231
Beef - cow and calf pair	1.2	85	102
Beef - calf	0.2		
Veal - calf	0.2		
Swine – over 300 pounds	0.4		
Swine - between 55 and 300 pounds	0.3		
Swine – under 55 pounds (and separated from sow)	0.05		
Horse	1.0		
Sheep or lamb	0.1		
Chickens – all sizes with liquid manure system	0.033		
Chickens – broiler 5 lbs. and over – dry manure system	0.005		
Chickens - broiler under 5 lbs dry manure system	0.003		
Chickens - layers 5 lbs, and over - dry manure system	0.005	01	105
Chickens – layers under 5 lbs. – dry manure system	0.003		
Turkeys - over 5 lbs.	0.018		
Turkeys – under 5 lbs.	0.005		
Ducks – dry manure system	0.01		
Ducks – liquid manure system	0.01		
Other animals (not listed above – specify in space below):		***	
			Total AU

Signature (person completing the form) and Submittal			
Print name: Alun Dicke	Title:_		
Signature: alam Die	Date:	4-15-19	



Goodhue County Soil & Water Conservation District

104 East 3rd Avenue P.O. Box 335 Goodhue, MN 55027

Phone: 651-923-5286 Ext. 3 FAX: 651-923-5304 www.goodhueswed.org

NOTICE OF CONSTRUCTION OR EXPANSION

Of An Animal Feedlot or Manure Storage Area

Part 1. All Facilities: Notice to County, Town and City Authorities

An owner of an animal feedlot or manure storage area (facility) proposing to construct a new or expand an existing facility of any animal unit capacity shall complete Part 4 of this form and submit a copy to all local units of government that may have zoning authority over the project (e.g., if the project is located in a town, submit the form to the town and the county).

Construction or expansion may begin upon receiving written or verbal approval from all authorities list in Parts 1 and 2 of this form. If the owner is not contacted by all authorities listed in Parts 1 and 2, construction may begin 30 days after completion of this notice.

Part 2. Less than 300 Animal Units: Notice to MPCA or Delegated County

An owner of a facility who is proposing to construct a new or expand an existing facility to a capacity of fewer than 300 animal units, shall complete Part 4 of this form and submit a copy to the MPCA or delegated county feedlot officer. Notification under this section is complete if the owner has submitted plans and specifications for a new or modified liquid manure storage area in accordance with Minn. Rule 7020.2100, subpart 4. Construction or expansion may begin upon receiving written or verbal approval from <u>all</u> authorities list in Parts 1 and 2 of this form. If the owner is not contacted by all authorities listed in Parts 1 and 2, construction may begin 30 days after completion of this notice.

Part 3. 500 or More Animal Units: Notice to residents and property owners within 5000 feet

A. <u>Notice Methods.</u> An owner proposing to construct a new or expand an existing facility of 500 or more animal units (after construction or expansion), shall no later than ten business days after a permit application is submitted to the MPCA or delegated county, provide notice to each resident and each owner of real property within 5,000 feet of the perimeter of the proposed facility. This notice must be completed by one of the following methods:

Newspaper notice. Publish in a newspaper of general circulation within the affected area a notification containing the information in Part 4 of this form;

Written notice. Send a written notice to each resident and owner of real property containing the information in Part 4 of this form, delivered by first class mail or in person; or

Conditional use permit notice. Provide equal or greater notification required as part of obtaining a county conditional use permit.

B. <u>Permit Application Requirements</u>. An owner proposing to construct a new or expand an existing facility with a capacity of 500 or more animal units, shall complete Parts 4 and 5 of this form and submit a copy to the MPCA or delegated county feedlot officer with a permit application.

C. Extensions for Construction Short-Form and Interim Permits. An owner issued a construction short form or interim permit for a facility that will have a capacity of 500 or more animal units, and the owner requests an extension to the permit, must complete the notice requirements in Parts 4, 5 and 6 of this form, as applicable.

Construction Short Form Permits. If the work for which a construction short-form permit was issued is not complete upon expiration of the permit, the expiration date of the permit may be extended by no more than 24 months provided the owner is currently eligible for the same permit and the owner completes the notification requirements under Minn. R. 7020.2000, subp. 4. Animal Feedlot Rules Chapter 7020

Interim Permits. If the pollution hazard for which an interim permit was issued is not corrected upon expiration of the permit, the expiration date may be extended by no more than 90 days if the facility is currently eligible for the same permit and the owner completes the notification facility is currently eligible for the same permit and the owner completes the notification requirements under Minn. R. 7020.2000, subp 4.

	Part 4. All Facilities: Required Notice Information						
	Name of owner(s) or legal name of facility: Deal & Dicke						
	Location: Goodhue Goodhue 4 SE SW County Township Section 4 Sec. 4 of 4						
	Type (species) of livestock: Tinishing Cattle Total animal units:						
	Type(s) of confinement buildings, lots and animal holding areas: Confinement building your tots,						
	Type(s) of manure storage areas: Cenent Pit, Per Pack						
	List the local authorities that have been notified in accordance with Part 1 of this form: County: Township: City:						
	Part 5. 500 or More Animal Units: Owner's Certification (Complete if required in Part 3)						
	I hereby certify that I am an owner of the facility described in Part 4 of this form and that I have completed, or will complete, the notice requirements of Minn. R. 7020.2000, subp. 4. I have attached the information described below that documents that I have taken the necessary steps to complete the (circle one: newspaper notice, written notice, conditional use permit notice) notice method no later than ten business days after my permit application is submitted to the MPCA or delegated county. I also certify that the information provided in this form is, to the best of my knowledge and belief, true, accurate and complete.						
	Describe the attached documentation:						
\rightarrow	Part 6. Signature of owner: Date: apr. 130,2020						
	Part 7. 500 or More Animal Units: Permit Extension Information (Complete if required in Part 3.C.)						
	Permit Number: Date on which the original permit was issued: List the new proposed date of completion:						
	For office use only: Date received: Notes:						
	Return this notification form to: Goodhue SWCD 104 East 3 rd Ave. P.O. Box 335 Goodhue MN 55027						

Animal Mortality Plan

Purpose Stat. § 3:	: This Animal Mortality 5.82 and Minn. R. chs.	Plan is for th	e handling (1719,4600 (of dead animal and 7011.121	s in accordan 5. :	ce with State	requirements, i	nduding Minn.
Facility n	V /	Dick	e 4	Sons	F6			
Owner/O	perator name: <u>Ho</u>	CON & C	Ha !) iche		Feedlot per	mit no.	
secondar; requireme	y method of disposal of ents for each managem	dead animal: ent option are	s at your fee a described o	diot. The legal on the followin	methods of d	isposal are lis e make sure i	ted below and the locations of	the minimum buriel sites
of animal s	phic loss: A catastro mortalities shall be repo Safety Duty Officer at 80	rted within 2	4 hours after	the event star	ado, floods or ted. Notificali	loss of power ons should in	that results in clude the Minne	a mass amount isota Department
	Animal type	Pri	mary metho	d	Seconda	ry method	Catas	strophic loss
Catt	le.	Comp	100		Rende			
	- Control				0.000		Minneso	ta Duty Officer:
			April 200000				1-80	0-422-0798
	second page of	f this form for to and follo	or the dead	animal dispo	osal options ments for th	identified abi	ove for my op:	eration. I
	Specie:	5			1		Exempt by	ŭ.
	Davidson		Bury	Incinerate				Ø.
2	Poultry		Ø	Image: Control of the				
	Swine		M	Ø	Feedlot registration no. Feedlot permit no. The identifying the animal type, the primary method and the gal methods of disposal are listed below and the minimum fing page. Please make sure the locallons of burial sites, dicated on the site sketch of your facility included with the made, floods or loss of power that results in a mass amount tarted. Notifications should include the Minnesota Department Secondary method Catastrophic loss Minnesota Duty Officer: 1-800-422-0798 Indunderstand the minimum requirements listed on the posal options identified above for my operation. I irements for the proper disposal of dead animals. Misthod Exempt by			
	Cattle Horses		Ø	Ø	-			
	Sheep/Goats		Ø	Ø				
	Household pets				-			
	Wild snimals	11140					Ø	

Animal carcasses should be disposed of as soon as possible, within 48-72 hours. Any vehicles transporting carcasses must be: leak proof, covered, inspected, and permitted by the Minnesota Board of Animal Health (If owner is transporting his own dead animals a permit is not required).

If composting cattle, horses, or game/exotic animals, contact the Minnesota Board of Animal Health at 651-296-2942 or 800-627-3529.

Game farm/Exotic animals

V

Bury

Operators choosing to bury animals must select sites very carefully due to the high risk of ground-water contamination. Buried carcasses must:

Stay five (5) feet above seasonal high water table.

Stay 1000' away from lakes and 300' away from rivers, streams, ditches, etc.

 Be covered immediately with enough soil to keep scavengers out (Minnesota Board of Animal Health guidelines indicate three (3) feet is sufficient).

Not be placed in sandy or gravelly soil types.

Maintain at least ten (10) feet vertical separation between dead animals and bedrock.

Compost

The composting process must, at a minimum, meet the following:

 The owner of the compost facility shall have a written protocol for the operation containing at least the minimum steps listed below and instructing all employees to follow the protocol.

Mortalilies must be processed daily.

 A base of litter is required. The carcasses or discarded animal parts and litter plus bulking agent are added in layers so that the carbon to nitrogen ratio is in the range of 15:1 to 35:1 (optimal 23:1).

The carcasses or discarded animal parts must be kept six (6) inches from the edges and sealed with litter each day.

- The temperature must be taken and recorded on site daily. The compost temperature mustiresch a minimum of 130
 degrees Fahrenhelt. Approximately seven (7) to ten (10) days are needed in each heat cycle to process the carcasses
 and kill the pathogens. The temperature drop indicates the time to mix and move the compost. A minimum of two (2)
 heat cycles is required.
- The finished compost must not contain visible pieces of soft tissue and must be handled, stored, and used according
 to all other applicable rules.

In addition, composting facilities must be:

Built on an impervious*, weight-bearing pad that is large enough to allow equipment to maneuver.

Covered with a roof to prevent excessive moisture on the composting material, but if sawdust or other water-repelling
material is used as the bulking agent, a roof may not be necessary.

Built of rot-resistant meterial that is strong enough to withstand the force exerted by equipment.

 Large enough to handle each day's normal mortality through the endpoint of the composting which consists of a minimum of two (2) heat cycles.

Incinerate

incinerator must be:

Capable of producing emissions not to exceed 20 percent opacity.

Fitted with an afterburner that maintains flue gases at 1,200 degrees Fahrenheit for at least 0.3 seconds.

Ash from the incinerator must be handled in such a manner as to prevent particulate matter from becoming airborne.

in addition, it is recommended that the incinerator is large enough to handle each day's mortallies.

Render

Carcasses left at an off-site pickup point must be:

- Kept in an animal-proof, enclosed area.
- At least 200 yards from a neighbor's buildings.

Picked up within 72 hours.

If the enclosed area is refrigerated to less than 45 degrees Fahrenheit, the carcasses must be picked up within seven
 (7) days.

Alternative methods

Alternative methods of mortality disposal including, but not limited to, pet food processing, for farm consumption, lactic fermentation, extrusion, and experimental composting, require a permit from the Minnesota Board of Animal Health, For more information on alternative methods of carcass disposal, contact the Board of Animal Health at 651-296-2942.

^{*}For the purpose of compost pad construction, Class V gravel material is not considered to be impervious.

Manure Storage, Handling, and Testing Information



Facility Name: Dale Dicke and son's	NPDES or SDS Permit?	No	Permit Number:
Owner/Operator Name:	Date Last Revised:		Registration Number: 049-73273

Version 8.1	2 1 0011	Inchigan	2/2/20
VEISION D. I.	Lasti	Duaneo.	2/2/2/1

Manure Sources	Manure Source #1	Manure Source #2	Manure Source #3	Manure Source #4
Description of Manure Source Group sources with similar nutrient content if they have identical animal type, water usage, feed rations, and manure storage	Weaned milt shed #2	120 head barn	Dairy Heifers	weaned milt shed #1
Livestock Information				
Predominate Animal Type (Contributing to Manure Source)	Beef Feeder (High Energy)	Beef Feeder (High Energy)	Dairy Heifer	Beef Feeder (High Energy)
Average Animal Weight	250 lbs	450 lbs	700 lbs	250 lbs
Animal Number	60	120	20	60
Length of Time Livestock Spend In Facility	365 days/yr	365 days/yr	200 days/yr	365 days/yr
Additional Animal Type (Contributing to Manure Source)				
Average Animal Weight	lbs	lbs	lbs	Ibs
Animal Number				
Length of Time Livestock Spend In Facility	days/yr	days/yr	days/yr	days/yr
Storage Information				
Storage Type	Manure Pack	manure pack	Manure Pack	manure pack
Capacity	45 tons	400 tons	30 tons	45 tons
Storage Length	4 months	4 months	6 months	4 months
Application Methods				
Commercial Applicator (Yes/No or Name)	no	No	No	no
Spreader Type	Solids Spreader	Solids Spreader	Solids Spreader	Solids Spreader
How Volume/Tonnage Determined per Load	Spreader Volume	Spreader Volume	Spreader Volume	Spreader Volume
How Application Rate is Calibrated	Acres Covered by One Load	Acres Covered by One Load	Acres Covered by One Load	Acres Covered by One Load
Manure Analysis - Existing facilities should	use actual manure test results			
Sampling Frequency	every 2 years	Every 2 Years	Every 2 Years	Every 2 Years
Sampling Methods	Sample from Spreader Load	Sample from Spreader Load	Sample from Spreader Load	Sample from Spreader Load
Date Last Analyzed		01.17.19	01/17/19	01.17.19
Basis for N,P, & K Values Below	Estimate	Estimate	Last Year's Sample	Estimate
Total N - (do not enter lab estimated availability)	11 lbs/ton	11 lbs/ton	15 lbs/ton	11 lbs/ton
Total P ₂ O ₅ - (do not enter lab estimated availability)	7 lbs/ton	7 lbs/ton	8 lbs/ton	7 lbs/ton
Total K ₂ O - (do not enter lab estimated availability)	11 ibs/ton	11 lbs/ton	10 lbs/ton	11 lbs/ton
Annual Generation - Existing facilities shoul	d use actual production values			
Total Manure Produced per Year (Estimated)	86 tons	309 tons	32 tons	86 tons
Total Manure Produced per Year (Actual)	120 tons	320 tons	60 tons	120 tons
Annual N Produced	1,320 lbs	3,520 lbs	900 lbs	1,320 lbs
Annual P ₂ O ₅ Produced	840 lbs	2,240 lbs	480 lbs	840 lbs
Annual K₂O Produced	1,320 lbs	3,520 lbs	600 lbs	1,320 lbs

Average Book Values							
N	11						
P ₂ O ₅	7						
K ₂ O	11						

Average Book Values							
Average B N P ₂ O ₅ K ₂ O	11						
Average Book N P ₂ O ₅ K ₂ O	7						
K₂O	11						

Average Book Values							
N	10						
P ₂ O ₅	3						
K₂O	7						

Average Book Values								
N	11							
P ₂ O ₅	7							
K ₂ O	11							

Manure Storage, Handling, and Testing Information

Facility Name: Dale Dicke and son's	NPDES Permit Coverage? No	Permit Number:
Owner/Operator Name:	Date Last Revised:	Registration Number: 049-73273

Manure Sources	Manure Source #5	Manure Source #6	Manure Source #7	Manure Source #8
Description of Manure Source Group sources with similar nutrient content if they have identical animal type, water usage, feed rations, and manure storage	Calf barn and hutches	New Slat barn/Pit Barn		
Livestock Information				
Predominate Animal Type (Contributing to Manure Source)	Dairy Calf	Beef Feeder (High Energy)		
Average Animal Weight	150 lbs	1,000 lbs	lbs	bs
Animal Number	160	300		
Length of Time Livestock Spend In Facility Additional Animal Type (Contributing to Manure Source)	365 days/yr	365 days/yr	days/yr	days/yr
Average Animal Weight	Ibs	Ibs	lbs	Ibs
Animal Number	~	11.		
Length of Time Livestock Spend In Facility	days/yr	days/yr	days/yr	days/yr
Storage Information				
Storage Type	Manure Pack	Underfloor Concrete Pit		
Capacity	60 tons	700,000 gals		
Storage Length	4 months	12 months		
Application Methods				
Commercial Applicator (Yes/No or Name)	No	No		
Spreader Type	Solids Spreader	Liquid Tanker		
How Volume/Tonnage Determined per Load	Spreader Volume	Spreader Volume		
How Application Rate is Calibrated	Acres Covered by One Load	Acres covered by one load		
Manure Analysis - Existing facilities should	use actual manure test results			
Sampling Frequency	Every Year	Every year		
Sampling Methods	Sample from Spreader Load	Estimate (New Structure)		
Date Last Analyzed				
Basis for N,P, & K Values Below	Book Value	Estimate		
Total N - (do not enter lab estimated availability)	10 lbs/ton	54 lbs/1000 gal		
Total P ₂ O ₅ - (do not enter lab estimated availability)	3 lbs/ton	21 lbs/1000 gal	-	
Total K ₂ O - (do not enter lab estimated availability)	5 lbs/ton	29 lbs/1000 gal		
Annual Generation - Existing facilities shou	ld use actual production values			
Total Manure Produced per Year (Estimated)	134 tons	642,732 gals		
Total Manure Produced per Year (Actual)	100 tons	gals		
Annual N Produced	1,000 lbs	34,708 lbs	lbs	Ibs
Annual P ₂ O ₅ Produced	300 lbs	13,658 lbs	lbs	lbs
Annual K ₂ O Produced	500 lbs	18,639 lbs	lbs	lbs

Average Book Values							
N	10						
P ₂ O ₅	3						
K₂O	5						

Average Book Values						
N	29					
P ₂ O ₅	18					
K₂O	26					

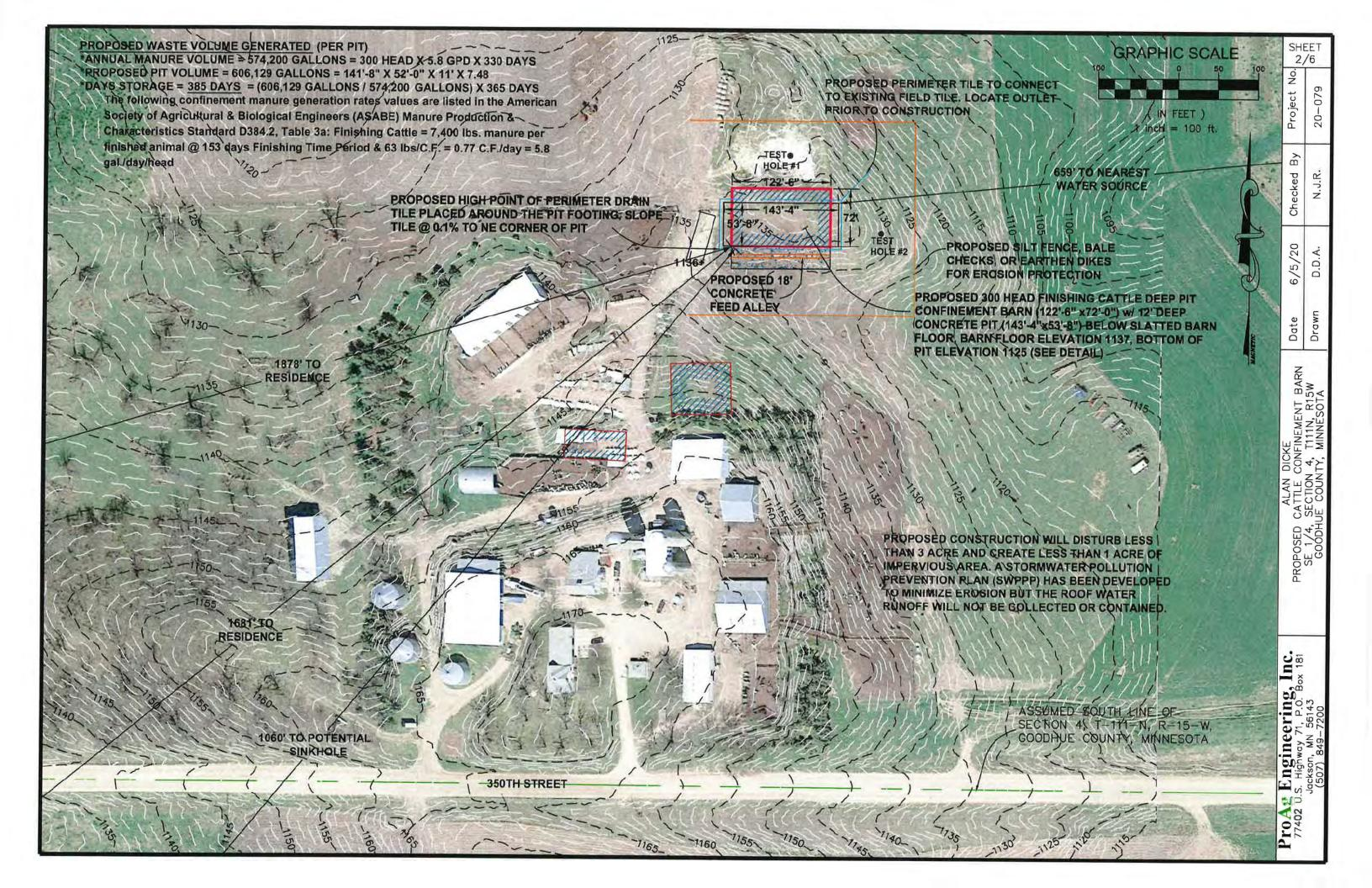
Average Book Values							
N							
P ₂ O ₅							
K₂O							

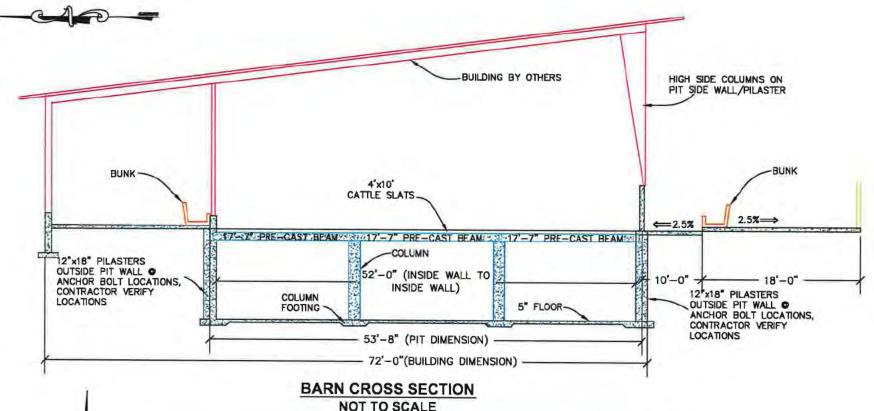
Average Book Values								
N								
P ₂ O ₅								
K₂O								

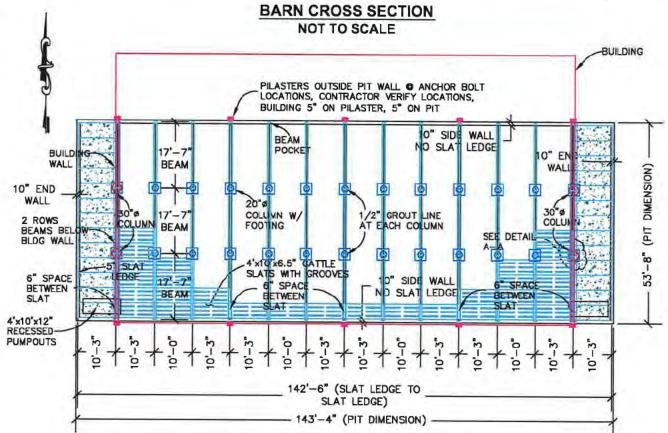
General Field Information (Fields 1-35)

1000	MINNESOTA POLLUTION
	CONTROL AGENCY

			General Field Information (Fields 1-33																			
Unique Field ID Attach Aerial Photo or Map With Location Description (twp-rng-sec)		Sensitive Features (Identify on Aerial Photo or Sketch) ***Insert a check mark by double-clicking the appropriate cells*** (Test required once ever														Winter						
	eage			Stream							Duale	Quarry				il Test	reiy 4 yrs)	2uc	Anticipated Manure Application Timing		licat Id In plica	fo
	Field Acreage	Tile Intakes	Drainage Ditch	Lake, River, St	Intermittent Stream (If farmed call MPCA)	Wetland (non-farmed)	Coarse-Textured Soil (soil type ends in "sand")	Floodplain	Public Well Management Area	Shallow Bedrock	Sinkhole	Well, Mine, or	Other Conduit to Water	Year of Soil Test (red if outdated)	Field	phorus (P) Average opm)	Organic Matter	lrrigation?	NOTE: NPDES & SDS permitted sites cannot apply liquid manure in the winter (unless emergency)	Distar from F to Wat	ield	Field Slope
Example	80	~		***Yo	u mus	doub	le-click	cells	to inse	rt a ch	eck m	ark***		2005	30	Olsen	Med/High	No	Late Fall	800	ft	3%
80 N	19		4		V									2017	54	Bray	Med/High	No	Winter	3555	ft	2%
80 S	32		V		V		1							2017	64	Bray	Med/High	No	Summer			
80 E	8		~		V) Total							2017	15	Bray	Med/High	No	Late Fall			
Home East 1	15				~		3777							2017				No	Early Fall			
Home West	7				~		1					1		2017				No	Winter	3273	ft	6%
Home North	25		1		~		j I			7				2017				No	Spring & Fall			
Home Strips	20				~		5						== 1	2017				No	Spring & Fall			
Rueter East	28				~									2017	61	Bray	Med/High	No	Late Fall			
Rueter West	28				~									2017	76	Bray	Med/High	No	Late Fall			
Rueter Middle	60				~									2017	44	Bray	Med/High	No	Late Fall			
Orville Augustine #1	10				~									2019	17	Bray	Med/High	No	Late Fall		H	
Bobs #1	16				~									2019	16	Bray	Med/High	No	Late Fall			
Home east 2	17				~									2017				No	Late Fall			
Co. 3 valley	15			~	~									2017				No	Late Fall		1-1	
Orville Augustine #2	75				V									2019	15	Bray	Med/High	No	Late Fall			
Orville Augustine #3	40				V		ÌШ	7					- (2019	15	Bray	Med/High	No	Winter	3113	ft	6%
Bobs #2	16				~		1							2019			-	No	Late Fall			
80 N #2	19				~								1 = 6	2017	40	Bray	Med/High	No	Late Fall			
diercks trailer 40	40				~									2017	jaci,			No	Late Fall			
											-											
																		= 1				
					111										4 1							
		-																				1
							1 -1															
												-	-					-				-
								-				-									-	-
						4		-	4			_	-									

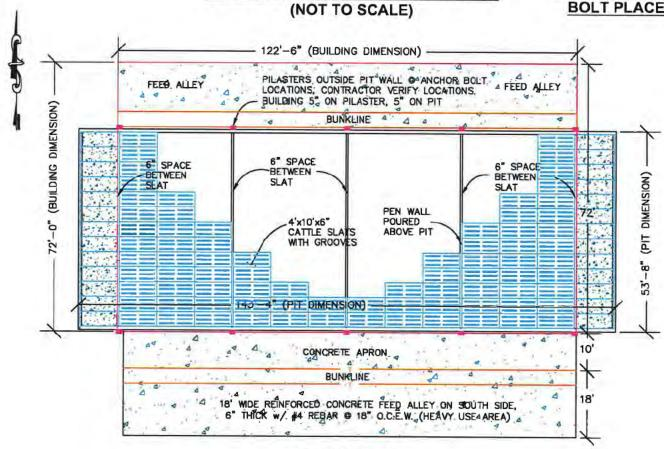






PIT FLOOR PLAN
(OUTSIDE DIMENSIONS 143'-4" x 53'-8")
(NOT TO SCALE)

NOTE-SEE BUILDING PLANS FOR ANCHOR
BOLT PLACEMENT/PILASTER LOCATIONS



FLOOR PLAN
(BUILDING DIMENSIONS 122'-6"x72'-0")
(PIT DIMENIONS 143'-4"x53'-8")
(NOT TO SCALE)

ProAg Engineering, In 77402 U.S. Highway 71, P.O. Box	ıc.
	181
Jackson, MN 56143	
(507) 849-7200	

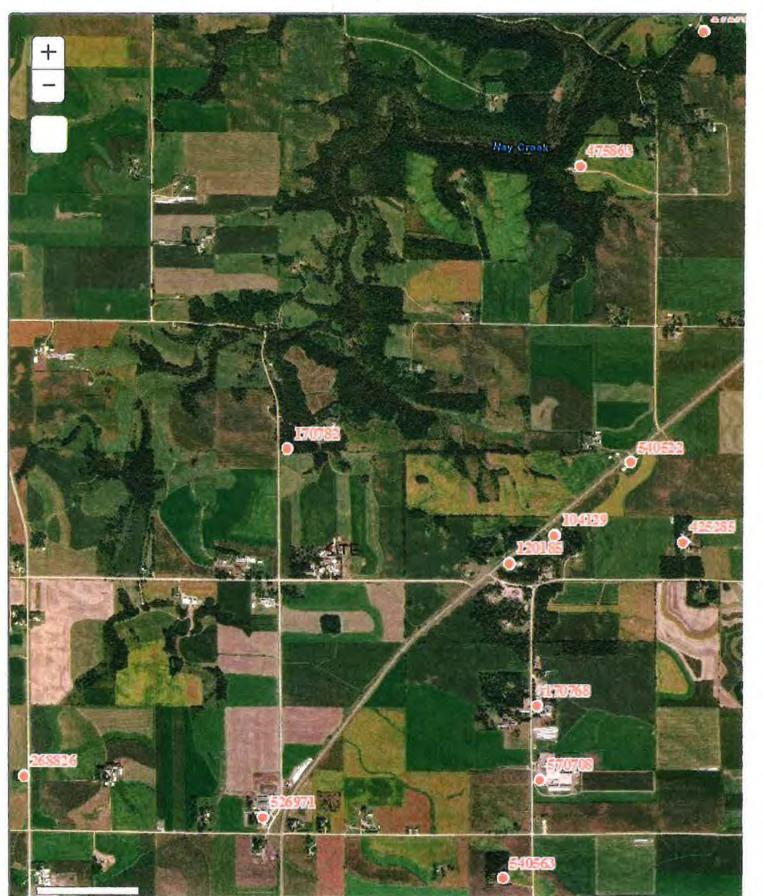
ALAN DICKE
PROPOSED CATTLE CONFINEMENT BARN
SE 1/4, SECTION 4, T-111-N, R-15-W
GOODHUE COUNTY, MINNESOTA

Date	6/5/20	Checked By	Project No.	Ų,
Drawn	D.D.A.	N.J.R.	20-079	6



Minnesota Well Index

Basel Major



Minnesota Unique Well Number

170782

County Goodhue

Quad ID 69A

Quad Goodhue

MINNESOTA DEPARTMENT OF HEALTH WELL AND BORING REPORT

Minnesota Statutes Chapter 1031

Entry Date

11/04/1987 02/14/2014

Update Date Received Date

Well Name GADIENT,	111	vnship Range	Dir Sect W 4	ACCC	CDC	Well Depth 335 ft.	Depth Completed 335 ft.	12/21/1	Vell Completed 979		
Elevation Address	1105 E	Clev. Method	7.5 minute to	pographic map	(+/- 5 teet)		specified Rotary	Drill Fluid			
C/W	2447	MASTEL AN COL	DITTE AND			Use domestic		man.	Status	Active	
C/W	34470 205TH AV GOODHUE MN				Well Hydrofractured? Yes No From To						
Stratigraphy	Informat	ion					ep down	Joint Above/Below	Welded 1 ft.		
Geological M		From	To (ft.)	Color	Hardness	Casing Diameter	Weight	ABOVE/BEIOW	Hole Diamete	P	
SOIL		0	3	BROWN	MEDIUM		ft. lbs./ft.		12 in. To	45 ft.	
SANDROCK		3	45	YELLOW	SOFT	8 in. To 45	ft. lbs./ft.		8 in, To	301 ft.	
LIMEROCK		45	280	YELLOW	HARD				4 in. To	335 ft.	
SANDROCK		280	335	GRAY	MEDIUM						
						Open Hole Fro	om 301 ft.	To 335	ft.		
						Screen?	Туре	Make	161		
						Static Water Level					
							d surface	Measure	12/21/1979		
						Pumping Level (bel	ow land surface)		A		
						150 ft.	hrs. Pumping at	15 g	g.p.m.		
						Wellhead Completi	on				
						Pitless adapter manufa	cturer		Iodel		
						Casing Protecti	on X 12 in.	above grade			
						At-grade (Environmental Wells and Borings ONLY) Grouting Information Well Grouted? X Yes No Not Specified					
						neat cement	9.5	Cubic yards	From T. 0 ft. 30		
								,			
						Nearest Known Sou 5280 feet Well disinfected upon	South Direction on completion?	Yes	Barny No	ard Type	
						Pump Manufacturer's name Model Number 4 Length of drop pipe	FAIRBANKS C10015 HP 1	Vo	12/21/1979 It 230 Typ Submers	ible	
						Abandoned			71 222		
							y not in use and not sealed w	ell(s)?	☐ Yes	☐ No	
						Variance	d from the MINI & Alice	ь Г	7 v. (
						Miscellaneous	d from the MDH for this well	1	Yes	No	
							eter Sandstone	Aquifer	Iordan		
						O.A.	lan Sandstone	Depth to Be		ft	
Remarks						The state of the s	Minnesota Geological Su				
Kemarks							Digitized - scale 1:24,000				
							- NAD83, Zone 15, Meters	X 5301			
						Angled Drill Hole	cation Information	from In	put Date 05/	28/1996	
						Augica Drin Hole					
						Well Contractor					
						Maher Well Co.		19301	RANISAT	ГЕ, Ј.	
						Licensee Business	Lic. o	r Reg. No.	Name of Dr		
Minneset	a Wall t	ndev Denort			17	0782			Drintad -	n 06/04/2020	
vanniesoti	a vv cli i	ndex Report								HE-01205-15	

Minnesota Unique Well Number

County Goodhue Quad Goodhue 120185

Quad ID 69A

MINNESOTA DEPARTMENT OF HEALTH WELL AND BORING REPORT

Minnesota Statutes Chapter 1031

Entry Date Update Date 11/04/1987 12/20/1994

Received Date

Well Name Township	Range Dir Section Subsec	rtion	Well Depth		Depth Completed	Data V	Vell Complete	d
•	15 W 3 CDDB		281 ft.		81 ft.	12/12/	-	a
Elevation 1155 Elev. Meth	od 7.5 minute topographic map	(+/- 5 feet)	Drill Method	Non-specif	fied Rotary	Drill Fluid		
Address			Use dome	estic			Status	Active
C/W GOODHUE MN	N 55027		Well Hydrof	ractured?	Yes No	From	To	
			Casing Typ	e Step dow	m	Joint	Welded	
Stratigraphy Information			Drive Shoe	? Yes .	No _	Above/Below	0 ft.	
Geological Material	From To (ft.) Color	Hardness	Casing Dian	neter Wei	ight		Hole Diame	ter
CLAY	0 90		4 in, To	230 ft.	lbs./ft.		4 in. To	281 ft.
LIMEROCK	90 112		8 in. To	20 ft.	lbs./ft.			
SANDROCK	112 127							
LIMEROCK WITH SAND	127 215							
SANDROCK	215 230		Open Hole	From	230 ft.	To 281	ı ft.	
SANDROCK	230 281		Screen?		Type	Make	1 11,	
			Static Wate	r Level				
			Pumping L	evel (below lan	d surface)			
			Wellhead C	Completion er manufacturer			Model	
			Casing	Protection	12 in.	above grade	/loue1	
			Grouting In				lo Not	Specified
			Material		Amo 3		_	Го
			f	own Source of eet ected upon com	Contamination Direction	Yes	□ No	Туре
			Pump Manufacture	X Not I		te Installed		
			Model Numb	ber	HP 0	Vo	alt	
			Length of dr	op pipe	ft Capacity	g.p.	Тур	
			Abandoned					
			Does propert	ty have any not in	use and not sealed w	ell(s)?	Yes	No
			Variance Was a varian	ice granted from t	he MDH for this well	? [Yes	☐ No
			Miscellaneo	us				
			First Bedrock	I I WILL DO	Chien Group	Aquifer		
			Last Strat	Jordan Sar		Depth to Be	drock 90	ft
Remarks			Located by Locate Metho		esota Geological St	-	dalaa milaa	
			System	Digitiz	zed - scale 1:24,000 83, Zone 15, Meters	or larger (Digi) X 5315		21082
			-	ber Verification	Information			21082 1/01/1990
			Angled Dril			.,,,,,,,,,,,,,,,,,,,,,,,,,,,,,,,,,,,,,,		
			Well Contra	actor				
			Cannon W			25249	SCHRAN	
			Licensee F	Business	Lic. o	r Reg. No.	Name of D	miller
Minnesota Well Index R	leport	120	185				Printed	on 06/04/2020 HE-01205-15
								0.203-13

Minnesota Unique Well Number

526971

County Goodhue Quad Goodhue

MINNESOTA DEPARTMENT OF HEALTH WELL AND BORING REPORT

Minnesota Statutes Chapter 1031

Entry Date

09/16/1993

Update Date 02/14/2014 Received Date

		Qua	ad ID 69	В		Minnesota S	statutes Chap	ter 1031		Received Da	te	
Well Name SCHRIMPF Elevation		Fownship 111 Elev. Me	Range 15	Dir Sect W 9	ion Subse CDDE	DD	Well Depth 380 ft. Drill Method		epth Completed	06/15/1		
Address					, , , , ,		Use dome		cu Rotary	Drill Fluid Foa	Status	Active
C/W	Н	WY 58 BL (GOODHU	JE MN 5502	27		Well Hydrofra		Yes No			Active
							Casing Type			From Joint	Welded	
Stratigraphy		nation					Drive Shoe?	Yes X	No 🗌	Above/Below	0 ft.	
Geological M	faterial		From	To (ft.)	Color	Hardness	Casing Diame	eter Weig	jht		Hole Diamet	er
CLAY LIME			0	54	YELLOW	SOFT	4 in, To	325 ft.	lbs./ft.		12 in. To	54 ft.
SANDROCK			54 290	290 310	YELLOW BROWN	HARD SOFT	8 in. To	54 ft.	lbs./ft.		8 in To	325 ft.
SANDROCK			310	380	GRAY	MEDIUM					4 in. To	380 ft.
							-					
							Open Hole Screen?		25 ft. Гуре	To 380	ft.	
							Screen		Туре	Make		
							Static Water 100 ft.	Level land surface	e	Measure	06/15/1993	
							Pumping Lev	vel (below land	l surface)			
							180 ft.	hrs.	Pumping at	50 g	g.p.m.	
							Wellhead Co	_				
							Pitless adapter	manufacturer Protection	WHITEWA	ATER M . above grade	Model SU4X6	5.5
							At-grade	e (Environmen	al Wells and Bor	ings ONLY)		
							Grouting Inf	ormation	Well Grouted?	X Yes N	lo Not S	pecified
							Material		Amo		From T	
							neat cement		8	Cubic yards	0 ft. 32	25 ft.
							<u>100</u> fe		Contamination t Direction eletion?	Sep Yes	otic tank/drain f	i cld Type
							Pump Manufacturer's			te Installed	06/21/1993	
							Model Numbe	G.	RUNDFOS HP <u>5</u>	. Vo	lt <u>230</u>	
							Length of drop	F7770 F			Typ Submers	sible
							Abandoned				71 2000	
							Does property Variance	have any not in t	ise and not sealed w	rell(s)?	Yes	☐ No
								e granted from th	e MDH for this wel	1?	Yes	□ No
							Miscellaneou	s				
							First Bedrock	Prairie Du (Chien Group	Aquifer	Jordan	
							Last Strat Located by	Jordan Sand		Depth to Be	drock 54	ft
Remarks							Locate Method		ota Geological S d - scale 1:24,00		tiging Table)	
							System		, Zone 15, Meters	X 5300	_ ,	9464
							Unique Numbe		Informatio	n from In	put Date 05/	28/1996
							Angled Drill	Hole				
							Well Contrac	tor				
							Kimmes-Ba			19521	MILLER	, M.
							Licensee Bu	siness	Lic. o	r Reg. No.	Name of Di	riller
Minnesot	a Wel	I Index	Report			520	6971				Printed o	on 06/04/2020
												HE-01205-15

STORMWATER POLLUTION PREVENTION PLAN (SWPPP)

*These are recommendations and are not intended to meet the requirements of a site specific SWPPP for an NPDES Storm Water Discharge Permit.

Description of the site:

The site is currently cropland. The project consists of construction of a cattle confinement operation with a deep pit. After construction, the area surrounding pit will be planted to grass.

Construction Sequence and Best Management Practices (BMP's)

- 1. The construction site shall be planted to grass (or cover crop) prior to commencement of construction. See Grass Seeding Guidelines.
- 2. Areas not to be disturbed during construction shall be staked and marked. Considerable rain water and sediment can be trapped on areas planted to grass and not compacted by construction traffic.
- 3. Install silt fence as shown on the site plan as needed to prevent erosion.
- 4. All drive entrances shall be protected with rock. Install road culvert(s) as per highway department specifications.
- 5. Build a berm to prevent field water from entering the construction site. Make berm 18-24" high with 3:1 side slopes. Use loose top soil from the barn area. A berm is an alternative to using silt fence. The loose soil will absorb a lot of water. Construct the berm on the contour with no channel on the up-hill side of the berm.
- Temporary stockpiles shall have silt fence or other effective sediment controls and cannot be placed in stormwater conveyances, ditches or grass waterways.
- 7. Dewatering of pits and basins shall be done in a manner that does not cause nuisance conditions or discharge onto down-slope property. Rain and ground water in pit excavations shall not be allowed to flow direct into open tile, unless the tile inlet has silt fence or other protection or the perimeter tile is installed and covered with pea rock or crushed rock.
- 8. After backfilling and final grading is done, those areas shall be planted to grass. Slopes steeper than 5:1 shall be mulched. All seeding and mulching operations shall commence within 1 week after completion of each portion of the construction or as soon as soil conditions permit. See Grass Seeding Guidelines.
- 9. After berms are removed and backfill around barns is re-graded (the following spring) those areas shall be re-seeded to grass.
- 10. Final stabilization is achieved when soils have been stabilized by a uniform perennial vegetative cover over at least 70% of the pervious area, and all drainage ditches and grass waterways have been stabilized, then the silt fence may be removed.
- 11. The Owner shall keep the plans and records on file for a minimum of six (6) years.

Maintenance of BMP's

- 1. Owner shall inspect all BMP's weekly and within 24 hours after each rain event of 1/2" or more in 24 hours.
- 2. Silt shall be removed from behind silt fences within 24 hours of when the depth reaches 1/3 the height of the fence.
- 3. Mud and crushed rock are tracked onto public roads, it shall be removed within 24 hours.
- 4. If sediment escapes the site, off-site accumulations must be removed in a manner and frequency sufficient to minimize off-site impacts.

Assignment of Responsibilities for Execution of the SWPPP

Page - 1

STORMWATER POLLUTION PREVENTION PLAN (SWPPP)

- Owner shall be responsible for execution, inspection, record keeping and up-dating The SWPPP as required in Appendix C of the NPDES Feedlot Permit. See form for the Storm Water Pollution Prevention Plan Record.
- 2. Owner shall inspect all BMP's <u>weekly</u> and within <u>24 hours after each rain event</u> of 1/2" or more in 24 hours and supervise proper maintenance of erosion and sediment control practices.
- Earthwork Contractor shall be responsible for implement, manage and maintain both temporary and permanent erosion and sediment control BMP's (except seeding) until final grading has been completed on site.
- 4. Owner shall be responsible for seedbed preparation, planting and mulching operations prescribed by the SWPPP.
- 5. Changes to the SWPPP shall be approved and recorded by Owner prior to implementation.

Grass Seeding Guidelines

All inplace topsoil shall be salvaged to the maximum extent possible. It is ideal to place 6 inches of top soil in areas to be seeded. Harrowing before and packing with roller after planting will help germination, make the ground smoother and easier to mow. Seeding mixture and rates are recommendations based on DOT specs. Fertilizer is important for quick growth. Mixtures 250 and 280 can be mowed.

Temporary seeding: Fertilizer 10-10-20 at 200 lbs/acre.

- Oats at 100 lbs/ac for spring/summer seeding of areas that will be left undisturbed for 21 days or more.
- Winter wheat at 100 lbs/ac for fall seeding of areas that will be disturbed again in the spring, such as backfill around barns.

Turf and agricultural grasses: Fertilizer 20-10-20 at 350 lbs/acre. General Roadside mix.

I Roadside mix.	o ibs/acre.	
Brome grass, smooth	9.8 lbs/ac	14.0%
Bluegrass, Kentucky "Certified Park"	20.3	29.0
Bluegrass, Canada	9.8	14.0
Switch grass	2.1	3.0
Wheat-grass, slender	2.8	4.0
Rye-grass, perennial	14.7	21.0
Timothy	2.1	3.0
Redtop	2.1	3.0
Alfalfa, creeping	4.2	6.0
White clover	2.1	3.0
Total		
	70 lb/ac	
Agricultural Roadside mix.		
Alfalfa, creeping	15 lb/ac	30.0%
Brome grass, smooth	10	20.0
Redtop	3	6.0
Rye-grass, perennial	15	30.0
Switch grass	2	4.0
Timothy	2	4.0
Wheat-grass, slender	3	6.0
Total	50 lb/ac	

Page - 2

OPERATION, INSPECTION AND MAINTENANCE PLAN

NEED FOR OPERATION, INSPECTION AND MAINTENANCE PLAN

Although this Waste Storage Structure has been designed in accordance with MPCA recommendations and its based upon the best available technical knowledge, it must be recognized that any Waste Storage Structure needs to be properly maintained, including periodic inspection. You, the Owner, are responsible for this Waste Storage Structure. The following guidelines for safe operation and maintenance are recommended.

- (1) routine inspections, maintenance and record keeping to be completed to identify and document damage to the liner.
- (2) methods to be used to repair areas of damaged liner;
- (3) methods used to monitor the liquid level in the basin to evaluate proper operation and adequate available storage capacity; and
- (4) routine inspections of perimeter tile line outlets and inspection manholes to ensure proper operation of the system.

Annually, the liquid will be mixed and removed for land application. Liquid level in the pit(s) shall be monitored quarterly (4 times per year) and after any water line breaks or abnormal additions to the pit. The level shall be measured using a rod or wood stick and the depth recorded.

SEMI-ANNUAL INSPECTION OF LIQUID STORAGE AND HANDLING SYSTEMS

Establish a time each spring and fall for a thorough inspection of the liquid storage and handling systems. DO NOT ENTER COVERED PITS & TANKS.

All concrete storage tanks and reception pits shall be inspected to evaluate the outside of structures for cracks and deterioration of concrete. Any cracks showing discharge of liquid shall be inspected by an engineer and repairs done as prescribed by the engineer.

Maintain the following in proper working order:

- 1) Finish earthwork around the structure should be designed to carry runoff away from the foundation. Rainwater diversions to direct 'clean' water away and 'dirty' water into storage facilities. Grass should be established in those areas not covered by concrete and gravel.
- 2) Childproof covers must be placed upon the pumpouts. Open pumpouts should never be left unattended.
- 3) Warning signs shall be posted to prevent children and others from using the pit other than the intended use.
- 4) Animal wastes shall be handled and utilized as specified in the Manure Management Plan.
- 5) The Waste Storage Structure requires continuous ventilation to safely remove poisonous and noxious gases. Manure agitation will release large amounts of gas and may create a hazardous situation. Ensure that the ventilation fans are operating before agitation and, if possible, evacuate the building.
- Manure pits that contain bearing divider walls should be emptied using a modified pumping plan. All manure sections should be partially emptied to prevent possible divider wall failure. Removal of about 3' of manure is recommended from each section before complete emptying of any one section is
- 7) No person should enter a Waste Storage Structure without proper training and without wearing a selfcontained breathing device. A second person should remain outside of the structure and should have an immediate means of removing the person inside the structure in an emergency.
- 8) Regular quarterly inspections should be made of the structure and its surroundings for leaks, concrete deterioration and pumpout cover conditions. Inspection of the slats for signs of deterioration is advised.
- 9) Concrete should be inspected for large cracks and exposed reinforcing steel. Joints should be checked for unusual openings.
- 10) Concrete surfaces should be quarterly inspected for erosion, scaling and exposed reinforcing steel

- 11) Perimeter tile, sump pumps, sampling ports and rodent guards at outlets.
- 12) The structure walls are designed to resist earth loads only. Do not operate any equipment on this
- 13) The beam and flooring system is designed for animal loads only. Do not operate any equipment on this surface.
- 14) If, during the inspection, serious defects are discovered, remedial actions may be required. The County Feedlot Officer and Engineer should be contacted and possible the MPCA.

RECORDS

Record the inspections, evaluations and maintenance done in a spiral bound notebook. Also take and date pictures before and after any maintenance work is done on cover and liquid storage and handling facilities.

PERIMETER TILE MONITORING AND CONTINGENCY PLAN

INSPECT PERIMETER TILE AT LEAST ONE WEEK BEFORE EMPTYING STORAGE

All below ground waste storage structures require perimeter tile to relieve the hydrostatic pressures which would otherwise damage the sides of the concrete tanks and manure storage pits under barns. There is a serious problem if the water level in the sump or inspection port is above the pit floor.

It is very important that the ground water level be lowered prior to emptying the manure storage pit. It may take a week or more for the system to lower the ground water pressure once the problem has been corrected.

BASE LINE SAMPLING

It is recommended that base line sampling be done before manure is put in the storage facility to document any pre-existing contamination that may be in the soil. This is especially important if the site is in an old barnyard area or has received heavy applications of manure for many years.

Base line samples should be collected at least two (2) times prior to the addition of manure into the waste storage structure. If there is no flow from the tile, sampling shall begin as soon as water is available for sampling. Each 'base line' sampling event shall be scheduled at least two (2) weeks apart.

- 1. The Owner shall contract with an independent laboratory to collect and analyze the samples. The laboratory must be certified. The laboratory report shall include: Chain of custody record, date, parameter, method used, results, units.
- 2. The water quality parameters to be monitored are:

Total Kieldahl Nitrogen Nitrate Nitrogen Nitrite Nitrogen Ammonium Nitrogen Chloride

Dissolved Oxygen

Sulfate Total Phosphorus

Fecal Coliform

Temperature Specific Conductivity Flow (as determined by time to fill 5 gallon pail)

CHANGE IN TILE WATER COLOR OR ODOR

If visual observation of the tile water indicates a change in color or odor, then a more urgent response is necessary. A change in color or odor may be caused by either soil and/or manure water. If this should occur, immediately stop all discharge to field tile. Notify the MPCA or Engineer immediately.

Install a sump pump and discharge the tile water onto a vegetated filter strip area. If necessary, plug the line going to field tile with bentonite 'chips'. Bentonite chips may be obtained from your well driller.

Goodhue County Land Use Management

Goodhue County Government Center | 509 West Fifth Street | Red Wing, Minnesota 55066

Building | Planning | Zoning Telephone: 651.385.3104

Fax: 651.385.3106



Environmental Health | Land Surveying | GIS Telephone: 651.385.3223

Fax: 651.385.3098

TO: Goodhue County Board of Commissioners

FROM: Lisa M. Hanni, LUM Director / County Surveyor / County Recorder

DATE: July 7, 2020 County Board meeting

RE: County Ditch 1 Update

For Your Information:

Staff received the attached Engineer's Report from Houston Engineering, Inc. (HEI).

As staff, we feel it is important that the County Board and the potential affected landowners attend an informational meeting to discuss the process and timeline moving forward. Kale Van Bruggen from Rinke Noonan, and Chris Otterness from HEI would be available to answer questions at the meeting.

We will check with their calendars for possible dates at the end of July.



Technical Memorandum

To: Lisa Hanni, Goodhue County

From: Chris Otterness, P.E.

Cc: Kale Van Bruggen, Rinke Noonan

Subject: Goodhue County Ditch 1 Record Investigation and Ditch Inspection

Date: June 26, 2020

INTRODUCTION

Houston Engineering (HEI) has contracted with Goodhue County to prepare an inspection report for the open channel portion of County Ditch 1 (CD 1) located in Township 109N, Range 18W, Sections 28, 29, 32, 33 in southwest Goodhue county. CD 1 was established in the 1950s and has only undergone minor repairs since, and in recent years, Goodhue County has received complaints from landowners about the condition of the ditch.

For this study, HEI was first asked to review the historic records and documents for completeness and determine if the As-Constructed and Subsequently Improved Condition (ACSIC) can be established from the available documentation.

Once we completed our review of the historic documents, we used LiDAR topography, drone aerial video footage, and field survey provided by the County to perform a ditch inspection meeting the requirements of M.S. 103E.705. Subd. 1.

This technical memorandum summarizes findings from both tasks and provides recommendations for the Goodhue County Board on undertaking a repair or improvement proceeding on the open channel portion of County Ditch 1.

HISTORIC DOCUMENT REVIEW

METHODS

Goodhue County provided copies of historic documents relating to the establishment and upkeep of County Ditch 1. The County also provided aerial drone LiDAR and videography taken in 2019 and field survey data from 2019 that included spot elevations of the channel centerline and structures within the ditch right-of-way.





The goal of our assessment was to determine if the available information can be used to establish the ACSIC, which is the basis for determining what constitutes a repair to the system and other regulatory requirements.

The four components necessary to establish the ACSIC for a ditch system are the alignment, grade (profile), cross-section, and right-of-way.

FINDINGS

Sources used to establish the ditch alignment included the 1954 Final Engineer's Report, aerial photography, and spot elevations from 2019 field survey provided by Goodhue County. Our review found adequate information to establish the channel alignment, right-of-way, and cross-section but additional information and investigation will be necessary to determine the ACSIC grade if a repair of the open ditch portions of the system is to be ordered.

The Engineer's Report, dated April 15, 1954, establishes the alignment of the open channel portion of CD 1, and the 2019 survey verified that no changes have been made to the ditch alignment.

The ditch right-of-way is described as being 50 feet wide in Exhibit 8 of the Final Engineer's report.

The ACSIC cross-section is 10-feet wide from Station 0+00 (downstream end) to Station 30+00 and 4-feet wide from Station 30+00 to Station 114+84 (upstream end). The 1954 Engineer's Report states the bottom width of the ditch was designed 6-feet wide from Station 0+00 to 30+00. However, a 1961 Improvement proceeding coincident with the installation of Private Ditch 42 widened the bottom to 10 feet with 2:1 side slopes. The 4-foot width from Station 30+00 to the upstream end of the ditch was included in the 1954 Engineer's Report and no subsequent improvements have been made.

Field survey, including obtaining soil borings, will be necessary to establish the ACSIC grade before a repair may be ordered. While a design ditch bottom profile was provided in the Final Engineer's Report, the profile was based on an assumed datum, and no as-built survey for the ditch system was located during the review of historic documents. Common engineering practice is to use profile drawings from the original design and test pits or borings to verify the ACSIC using a datum adjustment to NAVD88 elevations. This method should be applied for Goodhue CD 1 when additional field survey is obtained.

DITCH INSPECTION REPORT

METHODS

After reviewing the historic documents, we conducted an inspection of the existing Goodhue County Ditch 1 open channel system in accordance with the requirements of M.S. 103 E.705 Subd. 1. Two





necessary components of a repair report include a determination of the need of the repair and a determination of the extents of the required repair. These determinations can be evaluated through surveys of the public drainage system.

To document the current conditions of CD 1, Goodhue County completed aerial and field survey of the open channel part of the system. In fall 2019, Goodhue County contracted with a drone operator to record LiDAR topography and video survey of the system. The County also obtained field GPS survey of the ditch alignment and culverts, crossings, and tile outlets along the length of the system.

OBSERVATIONS

Sediment, deadfalls, and other vegetative debris is prevalent through the system, particular in the lower portions of the Main Trunk (see **Photos 1 and 2**). Several bank locations have experienced sloughing, causing the top of the open channel to widen (see **Photos 3 and 4**). This is likely brought about by the meandering of the channel bottom. Throughout the system, the channel bottom is unstable, with the channel thalweg (bottom) migrating within the ditch right-of-way. The channel instability is present throughout the system and most pronounced upstream of the Station 30+00 field crossing where the ditch bottom narrows.

With the relatively minimal clearing done over the ditch's lifespan, vegetation growth is relatively thick along the banks of the entire system. Trees are absent from the banks of the majority of the system, but wooded growth is thick from the field crossing at Station 30+00 upstream to approximately Station 40+00.

At the time of the drone video survey, there were several large blockages that caused water to pool for several hundred feet upstream, including ones located at approximately Station 42+00 and Station 80+00.

According to the 1954 Engineer's Report, 10 culverts were installed on the open channel portion of the ditch at the time of establishment. Based on the field survey and drone video inspection, two of the culverts are in noticeable disrepair. The 54" CMP field crossing at Station 30+00 appears to be close to the bottom of the open channel, but the corrugated metal pipe is bent and damaged (see **Photo 5**). The 54" CMP at Station 60+72 (20th Avenue) appears to be a foot or more above the current channel grade (see **Photo 6**)

The outlet of the system is at County Road 13, where two concrete box culverts convey the flow from the ditch. One of the box culverts appears to be substantially blocked with sediment (see **Photo 7**).

CONCLUSION

Goodhue County Ditch 1 is in disrepair due to vegetative growth, flow impediments, and channel instability. We recommend the Drainage Authority initiate a repair proceeding to restore the function





and capacity of CD 1. Prior to initiating a repair, the Drainage Authority should consider initiation of a redetermination of benefits, since the area determined to benefit from the original construction of the ditch does not include a substantial drainage area flowing into CD 1, including a majority of the area along and serviced by the private lateral ditch.

We do not see a compelling reason for the landowners to petition to improve the CD 1 Main Trunk open channel. Once repaired, the Main Trunk open channel should provide sufficient capacity for existing land use. However, a landowner informational meting to review our findings should be held before a repair is ordered to avoid duplicating drainage system costs should an improvement petition be advanced by landowners.

The scope of this inspection report did not include any of the CD 1 lateral tiles. Future inspection of the lateral tiles should include televising of portions of the tile to identify the source of failures (as necessary) and to verify the overall condition of the tile. This should also be accompanied by a quantification of the existing capacity of these tiles, which may better inform a decision for landowners on whether to petition for improvement to one or more of these tiles in the future.



PHOTOS



Photo 1: Vegetative debris has accumulated near downstream end of CD 1.





Photo 2: Vegetative debris that has accumulated upstream of Station 30+00 culvert.





Photo 3: The banks of the ditch are sloughing, likely due to the meandering ditch channel.





Photo 4: The banks of the 10-foot wide section are sloughing, likely due to channel meandering.





Photo 5: The CMP culvert at Station 30+00 is in disrepair.



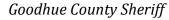
Photo 6: The CMP culvert at Station 60+72 appears perched above the channel bottom.





Photo 7: One of the two box culverts at the outlet is blocked by sediment.

Marty Kelly





430 West 6th Street Red Wing, MN 55066 Office (651) 267.2600 Dispatch (651) 385.3155

Date: June 30, 2020

To: Goodhue County Board of Commissioners

From: Sheriff Marty Kelly

Subject: COPS Grant

Report Summary

On Tuesday March 3, 2020, Goodhue County Commissioners approved Goodhue County Sheriff's Office to apply for a Community Oriented Policing Services grant to obtain a Patrol Deputy who would primarily focus on Community Policing.

On Monday June 29, 2020, The Goodhue County Sheriff's Office received notification from the U.S. Department of Justice, Office of Community Oriented Policing Services (COPS Office) that we were selected and awarded the grant of \$125,000.00. This grant covers 75% of salary and benefits up to a maximum of \$125,000.00 over three years.

Background

Now more than ever, it is imperative that the Goodhue County Sheriff's Office focus on Community Policing efforts throughout Goodhue County. This position would be a Patrol Deputy, assigned to the Patrol division, with a primary focus on community policing programs and relationship building within our communities. This position would be responsible for implementing a citizen's academy, a safety camp for children, car seat inspections, forming a community engagement team, a police chaplain liaison and a member of the Minnesota Crime Prevention Association. This position would also plan and participate in coffee with a deputy, National Night Out, Special Olympic events such as Tip a Cop and Polar Plunge, kid's fishing contest, TRIAD, Goodhue County Fair, community events, crime prevention meetings with local businesses and churches along with attending career expos.

This grant indicates the position has to be a new hire and a commitment to a four-year position. The official start date of the grant would be July 1, 2020. I have attached a chart, which shows the added expenses and funding options below.

OFFICE OF THE GOODHUE COUNTY SHERIFF

COPS GRANT (Community Oriented Policing Services)

Salary & Benefits												
Salary & Belletits		2020		2021		2022		2023		2024		l Year
	Sept-Dec		la	Jan - Dec		Jan - Dec		Jan - Dec		Jan - Aug		Total
Hourly Rate Adjustment		cpt bec	_	2.50%		2.25%		2.50%	_	2.50%		- Ctui
Step Increase				4.98%		4.87%		1.85%		4.53%		
Health Insurance Increase				5%		5%		5%		5%		
Vacation hours per month		6		6		8		8		8		
Sick hours per month		8		8		8		8		8		
Holiday hours per year		56		96		96		96		96		
Hrly Rate	\$	26.04	\$	27.99	\$	30.01	\$	32.25	\$			
Hours	Υ	698	_	2,093	Υ	2,093	۲	2,093	7	1,395		
Base Salary	\$	18,176	\$		\$	62,811	\$	67,499	\$	48,197	\$2	255,266
Medicare (1.45%)	\$	264	\$	849	\$	911	\$	979	\$	699	\$	3,701
Health Insurance (family coverage)	\$	8,006	\$	25,080	\$	26,194	-	27,364	\$	19,061	-	105,705
Life Insurance	\$	21	\$	62	\$	62	\$	62	\$	41	\$	249
Vacation	\$	625	\$	2,015	\$	2,881	\$	3,096	\$	2,211	\$	10,828
Sick	\$	833	\$	2,687	\$	2,881	\$	3,096	\$	2,211	\$	11,708
Retirement (17.70%)	\$	3,217	\$	10,369	\$	11,118	\$	11,947	\$	8,531	-	45,182
Holiday Pay	\$	1,458	\$	2,687	\$	2,881	\$	3,096	\$	3,317	-	13,439
Subtotal	\$	32,600	_	102,333		109,739	_	17,140	\$	84,268		146,080
Grant Responsibility Subtotal		24,450		76,750		23,800	. ب	17,140	٠	04,200	-	125,000
County Responsibility Subtotal		8,150		25,583	-	85,939	¢ 1	.17,140	¢	84,268		321,080
county responsibility subtotul	7	0,130	۲	23,303	7	03,333	γ.	.17,110	Υ	01,200	7.	,,,,,,
Equipment - Grant doesn't cover these	proj	posed amo	unts	s and they	/ ar	e not incl	ude	d in the 2	020) budget		
Deputy psych eval/drug screen/phy		900									\$	900
Initial Uniforms	\$	2,500									\$	2,500
Initial Gear	\$	850									\$	850
Uniform Allowance			\$	935	\$	935	\$	935			\$	2,805
Defibrillator	\$	1,400									\$	1,400
Glock	\$	550									\$	550
Rifle	\$	1,200									\$	1,200
Taser	\$	1,150									\$	1,150
MDT	\$	5,000									\$	5,000
Squad	\$	53,500									\$	53,500
Fuel/Squad Maintenance/Overtime		??????									\$	-
Other Expense Subtotal	\$	67,050	\$	935	\$	935	\$	935			_	69,855
		Grant	Res	sponsibil	itv	Grand To	otal	4 years			\$1	125,000
				ponsibil								390,935
		•		•	•			nd Total			-	15,935

The County responsibility in 2020, which is \$8,150 for salary & benefits and \$67,050 for equipment is unbudgeted. The remaining years can be worked into future budgets. Since the 2020 County responsibility expenses are unbudgeted, I have listed funding options below.

Funding Options:

Option 1: Salary & Benefit Savings

As of 5/31/2020, we were under budget in salary and benefits by \$57,000 year-to-date in the Sheriff budget. We could use some of those funds to help finance the initial cost of equipment, salary and benefits for this first year.

Option 2: ADC Savings

Due to COVID-19 and the changes made in the ADC, we are assuming the savings in the ADC budget will be approximately \$540,000.

Option 3: General Fund-Fund Balance

In 2019, The Sheriff's Office was under budget by \$623,370.00, which went back in to the General Fund. We could request to use funds from the General Fund to help finance the initial cost of equipment, salary and benefits for this first year.

We recognize that the timing of this award may not be the best due to the COVID pandemic. We also recognize that declining the grant could affect future federal grant applications. Thank you for your consideration regarding this matter.

Recommendation

The Goodhue County Sheriff's Office is requesting approval to accept the awarded grant and seek board direction for funding options since this is an addition to our 2020 budget.

Goodhue County Public Works Project Status Report for July 07, 2020

ROUTE	TYPE OF WORK/PROJECT LOCATION	CURRENT STATUS
	Bidding	
Various	HSIP: Chevron Installation	Project currently advertised with a bid letting on June 24 th @ 2:00 P.M.
	Road Construction	
Twp.	2019 Box Culverts Belle Creek, Featherstone, Florence, Belvidere, & Zumbrota	Project awarded to Fitzgerald Excavating and Trucking, Inc of Goodhue, MN. All boxes have been installed and construction has been completed. Project needs to be finaled.
Various	2020 Bituminous Paving CSAH 14, CSAH 64, Kenyon Shop Parking Lot	Construction scheduled to begin late July.
CSAH 21	Concrete Paving RW High School – TH 61	Construction began May13th. Mainline concrete pavement has been placed. Edge Drain work is completed. Aggregate shouldering is currently in progress. Bituminous shoulder paving to begin the week of June 29 th . All work anticipated to be completed by July 11 th .
Various	2020 Aggregate Surfacing	Construction completed. Project needs to be finaled.
Various	2020 Seal Coat	Seal coat operations are completed. Fog sealing began June 25 th .
Various	2020 Traffic Marking	Construction complete. Need to final.
CSAH 6	Grading TH 58 – 435 th Street	Construction to begin mid-August after the fair.
CR 23	Cement Stabilized Full Depth Reclamation TH 56 – CSAH 1	Construction anticipated to begin early July.
	Maintenance Department	
CR 45	Ditching & Culvert Replacement	Work in progress.
CR 47	Ditching & Culvert Replacement	Work in progress.

ROUTE	TYPE OF WORK/PROJECT LOCATION	CURRENT STATUS
Various	Crack Filling	Work in progress.
Various	Shoulder Reclamation	Work in progress.
Various	Mastic Cupping Repairs	Work in progress.
CSAH 64	Curb & Gutter Repairs	Work completed.
Various	Ditch Mowing	Top cut in progress.
	Planning & Studies	
St Paul - Chicago	Great River Rail Commission	Agenda item to change name at 08 Aug 19 Board meeting. Working on a second train between the Twin Cities and Chicago. River route remains the preferred alternative. Commission will continue both its public rail advocacy and to comment on MnDOT's river route process.
Red Rock Corridor	Commuter Rail Planning (RRC Commission)	The Commission determined Bus Rapid Transit to be the best alternative and has adopted the Final Report. An implementation plan for a future extension of the Bus Rapid Transit (BRT) line to Hastings is in various stages of planning.
Zip Rail Rochester – Twin Cities	High Speed Rail Planning (OCRRA & Mn/DOT)	MnDOT announced their project is "shelved" and no further public work is to be done. A Tier 1 EIS was not completed. A private firm analyzed the feasibility of a zip rail along the same alignment, but their work was non-public and no communication has been made by them for some time.
TH 63	Mississippi River Bridge @ Red Wing (Mn/DOT)	Construction is underway, traffic is using the new bridge and demolition of the old bridge has begun. Completion is slated for 2020.



PERSONNEL COMMITTEE MINUTES JUNE 16, 2020 8:00 AM VIRTUAL MEETING VIA GO TO MEETING

<u>Staff Present:</u> Commissioner Paul Drotos, Commissioner Barney Nesseth, Scott Arneson, Melissa Cushing, Jessica Ahlbrecht, Lisa Hanni, Ryan Bechel, Nathan Pelz, Weston Wyatt, Kelly Bolin, Lisa Hanni, Mark Jaeger, Brian Anderson.

VIRTUAL MEETING NOTICE "Due to concerns surrounding the spread of COVID-19, it has been determined that in-person meetings or meetings conducted under Minn. Stat. 13D.02 are not practical or prudent. Therefore, meetings that are governed by Open Meeting Law will temporarily be conducted by telephone or other electronic means pursuant to Minn. Stat. 13D.021." "The Goodhue County Personnel Committee will be conducting a meeting pursuant to this section on June 16, 2020 at 8:00 a.m. The Personnel Committee members and presenters attending will appear by telephone or other electronic means. The public may monitor the meeting from a remote site by logging into HTTPS://GLOBAL.GOTOMEETING.COM/JOIN/418159109 or calling 1 866 899 4679 beginning at 7:50 a.m. or any time during the meeting." Access code: 9418-159-109.

COURT SERVICES: Request for Reconsideration Director Pay Grade.

Commissioner Drotos asked Melissa Cushing (HR Director) about role of Board in hiring and setting salary. Melissa went on to explain background on salaries for court services staff which was previously set by the First Judicial District. In 2019, the First Judicial District relinquished their responsibility to set wages and for supervision of court services staff. In order for the County to set wages, all jobs had to have job descriptions written so the positions could be evaluated and then assigned a grade on the County's wage table.

Commissioner Drotos asked how many other counties were impacted in this change from reporting to a judicial district to reporting to the county. Mark Jaeger answered indicating many counties statewide are impacted.

When the judicial district transferred the wage setting expectations to the County, some employees pay was frozen. County Administrator Scott Arneson reminded that there have been conversations about the County scale in general. If we re-evaluated the scale itself, issues would be resolved. Commissioner Drotos would like Administrator Arneson to revisit the evaluation of the pay scale. At the onset of the pandemic gave direction to halt the process, but with the Board's direction we can begin again and it will take a few months. Drotos questions the timing in light of pandemic.

Commissioner Nesseth expressed interest in finding a compromise and would like to know how other County's pay scales compare to ours. Commissioner Drotos indicated it may be best to re-evaluate after the peacetime emergency ends.

Nesseth moved to table the issue. Drotos seconded the motion to table.

VETERAN'S SERVICE: Request to Fill Veteran's Service Office Administrative Assistant position.

LAND USE MANAGEMENT: Request to Fill Administrative Assistant position.

This request is a carryover from the previous Personnel Committee. Nathan Pelz put forth a request to backfill the Administrative Assistant position. Commissioner Nesseth moved to combine this request with Lisa Hanni's request to fill an Administrative Assistant position (previously a Zoning Assistant position).

J. Ahlbrecht 1 of 1 June 16, 2020



PERSONNEL COMMITTEE MINUTES JUNE 16, 2020 8:00 A.M. ADMINISTRATIVE CONFERENCE ROOM GOVERNMENT CENTER

Commissioner Drotos asked what duties are performed by the Administrative Assistant and Ms. Hanni indicated the person supports the Survey office as well as back-up for passport processing in the Recorder's office. Commissioner Drotos asked about workloads and Ms. Hanni indicated the workload is steady. Ms. Hanni stated that if an Assistant CVSO was hired (rather than an Administrative Assistant), the Veterans Services office would be closed on days when annual training is conducted; the office could remain open if an Administrative Assistant was hired since there is not the same annual training requirement.

Commissioner Nesseth moved to table Veteran's Service request (agenda item # 3) and Land Use Management request (agenda item #4) as well as to move Finance request to hire (agenda item #5) directly to the Board in the interest of time. Commissioner Drotos seconded the motion and closed the meeting.

Melissa Cushing Goodhue County Human Resource Director Goodhue County



melissa.cushing@co.goodhue.mn.us 509 W. Fifth St. Red Wing, MN 55066 Office (651) 385.3031 Fax -- (651) 267.4872

TO: Goodhue County Commissioners

FROM: Melissa Cushing, Human Resource Director

DATE: 07/02/2020

RE: 2020 Staffing Report – June

Following the updated hiring policy, below are new hires for the month of June:

The following temporary, seasonal "Summer Help" and "Intern" employees commenced employment as well:

- 1. Maddie Sutherland, 06/01/2020
- 2. Andrew Taube, 06/05/2020
- 3. Tariq Islam, 06/08/2020
- 4. Ember Griebling, 06/29/2020

The following is a summary of the claims to be reviewed and approved at the July 07, 2020 board meeting:

		_	
01	General Fund	\$	446,036.72
03	Public Works	\$	635,322.91
11	Human Service Fund	\$	144,816.67
12	GC Family Services Collaborative	\$	-
21	ISTS	\$	-
25	EDA	\$	-
30	Capital Improvement	\$	-
31	Capital Equipment	\$	-
34	Capital Equipment	\$	10,686.59
35	Debt Service	\$	500.00
40	County Ditch	\$	-
61	Waste Management	\$	48,970.52
62	Recycling Center	\$	-
63	HHW	\$	-
72	Other Agency	\$	313,851.14
81	Settlement	\$	4,836.30
	Totals	\$	1,605,020.85

GROSS PAYROLL (including Employer Related Tax Payments)

Period Ending		Paid Date	Amount
5/29/2020		6/11/2020	\$ 1,042,745.61
6/12/2020		6/25/2020	\$ 1,080,644.22
Checks (WFXX,WFXX-ACH)		\$ 859,752.54	
EFT (Manual Warrants)		\$ 745,268.31	
	Total:	\$ 1,605,020.85	

11:57:16AM

Goodhue County

WARRANT REGISTER



Page 1

Manual Warrants

			<u>Description</u>		Account Number	Invoice #	PO#
Warr # Vendor # Vendor Name		<u>Amount</u>	OBO#	On-Behalf-of-	<u>Nam</u> e	From Date	To Date
11954 4239 Southeast Service Cooperative							
		6,645.00	Retirees & COBRA	6/2020	01-000-000-9001-2020	200501190693	0
		198,203.00	Health Ins 6/2020		01-000-000-9002-2020	200501190693	0
		2,412.00	Health Ins 6/2020 S	6. Betcher	01-803-000-0000-6153	200501190693	0
		37,217.50	Health Ins 6/2020		03-000-000-9002-2020	200501190693	0
		119,711.00	Health Ins 6/2020		11-000-000-9002-2020	200501190693	0
		6,433.00	Health Ins 6/2020		61-000-000-9002-2020	200501190693	0
Warrant # 11954	Total	370,621.50	Date 6/1/2020				
Final	Total	370,621.50	6 1	ransactions			

11:57:16AM

Goodhue County



Warr #	<u>Vendor#</u>
--------	----------------

RECAP BY FUND	<u>FUND</u>	<u>AMOUNT</u>		<u>NAME</u>
	1	207,260.00		County General Revenue
	3	37,217.50		County Road and Bridge
	11	119,711.00		Health & Human Service Fund
	61	6,433.00		Waste Management Facilities
		370,621.50	TOTAL	

PONCELET 06/11/2020

8:16:29AM

Goodhue County WARRANT REGISTER



Page 1

Manual Warrants

			<u>Description</u>		Account Number	Invoice #	PO#
Warr # Vendor # Vendor Name 11953 11506 Alerus Financial	<u>.</u>	<u>Amount</u>	OBO#	On-Behalf-of-	<u>-Nam</u> e	From Date	To Date
	2	20,061.09	6/11/20 Payroll - Co	O HSA Contr	01-000-000-2504-2005		0
		3,399.02	6/11/20 Payroll - Co	O HSA Contr	03-000-000-2504-2005		0
	•	11,710.93	6/11/20 Payroll - Co	O HSA Contr	11-000-000-2504-2005		0
		323.08	6/11/20 Payroll - Co	O HSA Contr	61-000-000-2504-2005		0
Warrant # 11953	Total	35,494.12	Date 6/11/2020				
Fina	al Total	35,494.12	4 1	ransactions -			

PONCELET 06/11/2020

8:16:29AM

Goodhue County



Vendor#
Vendor#

RECAP BY FUND	<u>FUND</u>	<u>AMOUNT</u>	<u>NAME</u>
	1	20,061.09	County General Revenue
	3	3,399.02	County Road and Bridge
	11	11,710.93	Health & Human Service Fund
	61	323.08	Waste Management Facilities
		35.494.12 TOTAL	

Goodhue County

INTEGRATED FINANCIAL SYSTEMS

WARRANT REGISTER Auditor Warrants

Approved 06/12/2020 Pay Date 06/12/2020 Page 1

<i>\\\\\\\\\\\\\\\\\\\\\\\\\\\\\\\\\\\\\</i>	Vandar Nama			A	Description On Balant of N	Account Number	Invoice #	<u>PO # Tx</u>
	Vendor Name			<u>Amount</u>	OBO# On-Behalf-of-N	<u>ame</u>	From Date	To Date
10529	ADP, LLC			5,590.06	Payroll Proc 4/3-4/17/20	01-061-000-0000-6279	556907988	N
	Warrant #	451274	Total	5,590.06				
2687	ANCOM Technical C	Center		125.00	Rental Repeater:Radios 4/6-5/6	01-207-000-0000-6346	95394-13	N
	Warrant #	451275	Total	125.00				
10575	APG Media of So Mi	innocota IIC		167.00	HWW Ad	61-399-000-0000-6241	14024-0520	N.I
10373	Warrant #	451276	Total	167.00 167.00	TIWW Au	01-399-000-0000-0241	14024-0320	N
	vvariant #	431270	i otai	107.00				
13361	AVENU INSIGHTS 8	& ANALYTICS,	LLC	6,042.80	NRs Annual Support	03-330-000-0000-6268	INVB-013919	N
	Warrant #	451277	Total	6,042.80				
14225	Berge/Joshua			1,150.00	Permanent ROW 027-002	03-320-000-0000-6311	40-035-3300	N
14225	· ·			500.00	Temp Const Easmt 027-002	03-320-000-0000-6311	40-035-3300	N
	Warrant #	451278	Total	1,650.00				.,
11709	Bob the Bug Man, L	ıc		250.00	CVustom Program 6/5/20	01-001-102-0000-6283	123658	N
11790	Warrant #	451279	Total	250.00 250.00	GVustom i rogram 0/3/20	01-001-102-0000-0203	123030	N
	vvariant #	431273	i otai	200.00				
3592	Bruening Rock Prod	ucts, Inc		358.48	Shouldering #10	03-310-000-0000-6507	167410	N
3592				182.85	Culvert Ext #43	03-310-000-0000-6507	168492	N
3592				1,155.78	Surfacing #42	03-310-000-0000-6507	168492	N
3592				3,484.09	Surfacing #55	03-310-000-0000-6507	168492	N
3592				951.52	Shouldering #27	03-310-000-0000-6507	169469	Ν
3592				1,653.86	Shouldering #27	03-310-000-0000-6507	170303	Ν
3592				103.67	Surfacing #45	03-310-000-0000-6507	170303	N
	Warrant #	451280	Total	7,890.25				
7440	Cannon Falls Beaco	n		273.00	HWW Ad	61-399-000-0000-6241	1062	N
	Warrant #	451281	Total	273.00				
11439	Century Link			1.62	PRI 6/1-6/30/20	01-025-000-0000-6201	612 E31-0215	N
11439	Contary Link			1.62	PRI 6/1-6/30/20	01-025-000-0000-6201	612 E10-0569	N N
11439				0.25	PS/ALI 6/1-6/30/20	01-025-000-0000-6201	612 E31-0008	N N
11439				61.11	PS/ALI 6/1-6/30/20	01-063-000-0000-6201	612 E31-0008	N N
11439				398.42	PRI 6/1-6/30/20	01-063-000-0000-6201	612 E10-0569	N N
11439				398.42	PRI 6/1-6/30/20	01-063-000-0000-6201	612 E31-0215	N N
11439				66.00	Hader Circuit 5/2020	01-210-000-0000-6201	612 E31-8008	N N
11439				48.63	Sandhill twr 5/19-6/18/20	01-281-280-0000-6201	651 388-2865	N N
11439				33.27	PRI 6/1-6/30/20	11-420-600-0010-6201	612 E10-0569	N
11439				5.10	PS/ALI 6/1-6/30/20	11-420-600-0010-6201	612 E31-0008	N N
11400			Con		0.2010 Integrated Financial System		3.2 20. 0000	IN

Copyright 2010-2019 Integrated Financial Systems

Goodhue County



WARRANT REGISTER
Auditor Warrants

Approved 06/12/2020 Pay Date 06/12/2020

					Description	Account Number	Invoice #	<u>PO# Tx</u>
Vendor#	<u>Vendor Name</u>			<u>Amount</u>	<u>OBO#</u> (<u>On-Behalf-of-Name</u>	From Date	To Date
11439	Century Link			33.27	PRI 6/1-6/30/20	11-420-600-0010-6201	612 E31-0215	N
11439				10.55	PRI 6/1-6/30/20	11-420-640-0010-6201	612 E31-0215	N
11439				1.62	PS/ALI 6/1-6/30/20	11-420-640-0010-6201	612 E31-0008	N
11439				10.55	PRI 6/1-6/30/20	11-420-640-0010-6201	612 E10-0569	N
11439				42.19	PRI 6/1-6/30/20	11-430-700-0010-6201	612 E10-0569	N
11439				6.47	PS/ALI 6/1-6/30/20	11-430-700-0010-6201	612 E31-0008	N
11439				42.19	PRI 6/1-6/30/20	11-430-700-0010-6201	612 E31-0215	N
11439				11.36	PRI 6/1-6/30/20	11-479-478-0000-6201	612 E31-0215	N
11439				1.74	PS/ALI 6/1-6/30/20	11-479-478-0000-6201	612 E31-0008	N
11439				11.36	PRI 6/1-6/30/20	11-479-478-0000-6201	612 E10-0569	N
11439				4.23	PS/ALI 6/1-6/30/20	11-479-479-0000-6201	612 E31-0008	N
11439				27.59	PRI 6/1-6/30/20	11-479-479-0000-6201	612 E31-0215	N
11439				27.59	PRI 6/1-6/30/20	11-479-479-0000-6201	612 E10-0569	N
	Warrant #	451282	Total	1,245.15				
5660	Century Link (AZ)			17,810.99	Matrls/Implmt: 911 Syste	m 5/27 01-209-000-0000-6669	807331	N
	Warrant #	451283	Total	17,810.99				•
11020	Century Link (Phoe	enix)		613.94	Long Distance 6/2020	01-063-000-0000-6201	120251679	N
11020	,	,		190.04	Court Admin 6/2020	01-063-000-0000-6201	120251679	N
11020				82.48	Police 6/2020	01-063-000-0000-6201	120251679	N
11020				29.16	PubDef 6/2020	01-063-000-0000-6201	120251679	N
11020				83.50	Welfare IMU 6/2020	11-420-600-0010-6201	120251679	N
11020				37.80	Welfare Child Supp 6/202	20 11-420-640-0010-6201	120251679	N
11020				98.04	Welfare Soc Svc 6/2020	11-430-700-0010-6201	120251679	N
11020				53.17	PHS 6/2020	11-479-478-0000-6201	120251679	N
11020				124.07	PHS 6/2020	11-479-479-0000-6201	120251679	N
	Warrant #	451284	Total	1,312.20				.,
13143	Children's Hospital	s & Clinics		500.00	Sexual Assult Consult 4/6	6/20 01-011-000-0000-6285	MCRC3593	N
13143				500.00	Sexual Assult Consult 4/2	2/20 01-011-000-0000-6285	MCRC3595	N
13143				500.00	Sexual Assult Consult 4/6	6/20 01-011-000-0000-6285	MCRC3594	N
13143				500.00	Sexual Assult Consult 4/2	2/20 01-011-000-0000-6285	MCRC3596	N
	Warrant #	451285	Total	2,000.00				.,
14229	Croell Inc			355,572.65	621-013 Est #1	03-320-000-0000-6320	Est #1	N
	Warrant #	451286	Total	355,572.65				. ,
1814	Dept of Labor & Inc	dustry Financ	cial Svcs	25.00-	Retention 5/2020	01-127-127-0000-5478		N
1814				777.00	Building Permit Suchg 5/	2020 72-850-000-0000-2178		N
								• •

Goodhue County WARRANT REGISTER

Auditor Warrants

Approved 06/12/2020 Pay Date 06/12/2020



					<u>Description</u>		Account Number	Invoice #	PO# Tx
Vendor#	Vendor Name			<u>Amount</u>	OBO#	On-Behalf-of-N	<u>lame</u>	From Date	To Date
	Warrant #	451287	Total	752.00					
7610	Diamond Traffic Pro	nducts		814.50	Traff Ctr #G40983		03-310-000-0000-6432	29816-IN	NI
7610	Diamond Traine 1 to	oddets		814.50	Traff Ctr #G40982		03-310-000-0000-6432	29816-IN	N N
7010	Warrant #	451288	Total	1,629.00	11un 0u // 040002		00 010 000 0000 0402	20010 114	IN
	Wallant II	401200	i otaliii	1,020.00					
11674	Fab 1 Welding LLC			130.75	Window Repair Rm 20	3 5/4/20	01-111-110-0000-6305	2474	N
	Warrant #	451289	Total	130.75					
5235	Gernentz Auto Serv	vice		88.00	#1841 Oil Change 5/2	0/20	01-127-127-0000-6303	20141	N
0200	Warrant #	451290	Total	88.00	" 10-11 Oil Ollarigo 0/2	0/20	01 127 127 0000 0000	20171	IN
	Turium "	401200	· otaliii	00.00					
3843	Goodhue Country S	Station		100.00	Diesel 0901		03-340-000-0000-6565	52	N
	Warrant #	451291	Total	100.00					
1267	Grover Auto Co			57.33	#1741 Oil Change 5/2	ο	01-103-000-0000-6303	46269	N.I
1507	Warrant #	451292	Total	57.33	#1741 Oil Change 3/20	O	01-103-000-0000-0303	40203	N
	vvairant #	451252	i Otai	37.33					
3831	H & R Construction	Co		4,018.03	Gaurdrail Rpr CSAH 5		03-310-000-0000-6508	18240	N
	Warrant #	451293	Total	4,018.03					
5234	HRC			199.00	Dedicated Fiber 6/202	0	01-201-000-0000-6340	81677	NI
5234	TIBO			49.88	Cable TV 6/2020	O	01-207-240-0000-6340	80387	N
5234				148.45	Cable TV 6/2020		01-281-280-0000-6340	80389	N N
5234				50.40	Fire Alarm Lines		03-330-000-0000-6209	93976	N
5234				100.00	Internet/Comm Rcy		61-398-000-0000-6209	81940	N
5234				50.40	Fire Alarm Lines		61-398-000-0000-6209	81940	N
	Warrant #	451294	Total	598.13					11
	5				DOING # 000 000			0.47	
13651	Henning Profession			1,937.80	ROW Consult 606-020)	03-320-000-0000-6278	047-11	N
	Warrant #	451295	Total	1,937.80					
14133	Heritage Title			11.24	55.860.0790 Overpmt		81-850-000-0000-2102		N
	Warrant #	451296	Total	11.24					
							0.4.050.000.0000.0400		
14227	Johnson/Jason or S	•		51.00	28.035.0200 Overpmt		81-850-000-0000-2102		N
	Warrant #	451297	Total	51.00					
1649	Jr Nelson & Compa	iny		781.53	Plats 606-020		03-320-000-0000-6311	12462	N
	Warrant #	451298	Total	781.53					
1000=	K : 14 B = T*** ::			450.00	500 400 OLO T		00 000 000 0000 0000	4440077	
12835	Knight Barry Title U	inited LLC		150.00	599-130 ChGrTwp Ce	πs	03-320-000-0000-6283	1116077	N

Goodhue County



WARRANT REGISTER Auditor Warrants

Approved 06/12/2020 Pay Date 06/12/2020

					Description	Account Number	Invoice #	<u>PO# Tx</u>
Vendor#	Vendor Name			Amount	OBO# On-Beh	nalf-of-Name	From Date	To Date
	Knight Barry Title	United LLC		150.00	599-128 WanTwp Certs	03-320-000-0000-6283	1116083	N
12835				150.00	599-130 ChGrTwp Certs	03-320-000-0000-6283	1116095	N
12835				150.00	599-130 ChGrTwp Certs	03-320-000-0000-6283	1116103	N
12835				200.00	Br#L0574 FloTwp Certs	03-320-000-0000-6283	1116112	N
12835				150.00	Br#L0574 FloTwp Certs	03-320-000-0000-6283	1116136	N
12835				150.00	599-129 KenTwp Certs	03-320-000-0000-6283	1116157	N
12835				150.00	599-129 KenTwp Certs	03-320-000-0000-6283	1116163	N
12835				200.00	599-129 KenTwp Certs	03-320-000-0000-6283	1116181	N
12835				150.00	599-092 RosTwp Certs	03-320-000-0000-6283	1116195	N
12835				150.00	599-092 RosTwo Certs	03-320-000-0000-6283	1116203	N
12835				150.00	599-128 WanTwp Certs	03-320-000-0000-6283	116143	N
	Warrant #	451299	Total	1,900.00				
1531	Luhman Construc	tion Co Inc		87.07	Shouldering #1 11cy	03-310-000-0000-6507	15033	N
1531				72.58	Shouldering #1 9.17cy	03-310-000-0000-6507	15056	N
1531				9,665.70	Dust Control #57	03-310-000-0000-6514	15056	N
1531				3,306.00	Dust Control #17	03-310-000-0000-6514	15056	N
1531				1,999.50	Chloride Landfill Rd 2150g	61-397-000-0000-6306	15215	N
	Warrant #	451300	Total	15,130.85				
11911	Matt Henning Tec	h		45.50	Ck Fire Extng-CF	03-350-000-0000-6283	1746	N
11911				241.00	Ck Fire Extng-RW	03-350-000-0000-6283	1746	N
11911				22.00	Ck Fire Extng-ZTA	03-350-000-0000-6283	1746	N
11911				45.50	Ck Fire Extng-KN	03-350-000-0000-6283	1746	N
11911				69.25	Ck Fire Extng-RC	61-398-000-0000-6283	1746	Ν
	Warrant #	451301	Total	423.25				
12655	Mayo Clinic			43.00	Drug Scrn: Resendez 5/22	01-201-000-0000-6291	700005050	N
	Warrant #	451302	Total	43.00				
14003	Mayo Clinic			2,538.40	SA Visit#1047070856 5/5/20	01-011-000-0000-6285	700003101	N
14003				2,942.80	SA Visit#1047072519 5/16/20	01-011-000-0000-6285	700003101	N
14003				23.19	SA Visit#1047588820 5/5/20	01-011-000-0000-6285	700003101	N
14003				405.00	SA Visit#1048268314 5/16/20	01-011-000-0000-6285	700003101	N
	Warrant #	451303	Total	5,909.39				
10139	MedTox Laborato	ries, Inc.		36.48	Drug Scen: Resendez 5/22/20	01-201-000-0000-6291	520204741	N
	Warrant #	451304	Total	36.48				
1821	Mn Dept Of Finan	ce		843.00	Battered Wmn/Birth Cert 5/2020	72-850-000-0000-2173		N

Goodhue County



WARRANT REGISTER
Auditor Warrants

Approved 06/12/2020 Pay Date 06/12/2020

	Vendor Name Mn Dept Of Finance Warrant #	451305	Total	Amount 8,694.00 1,924.00 360.00 11,821.00	Description OBO# On-Behalf-of- State Surcharges 5/2020 Birth/Death Surchg 5/2020 Birth Cert S/C 5/2020	Account Number Name 72-850-000-0000-2209 72-850-000-0000-2218 72-850-000-0000-2218	Invoice # From Date	PO# Tx To Date N N N
11310	Mortgage Connect L Warrant #	.P 451306	Total	198.13 198.13	52.140.1490 Overpmt	81-850-000-0000-2102		N
13039	Nardini Fire Equipme Warrant #	ent Co. Inc. 451307	Total	506.18 506.18	Data Ctr Fire Inspect 6/8/20	01-063-000-0000-6301	IN00141767	N
11195	OPG-3 Inc. Warrant #	451308	Total	740.00 740.00	Laserfiche Upgrade Sup 5/22/20	01-063-000-0000-6278	4135	N
14082	Quadient Finance U Warrant #	SA, Inc. 451309	Total	2,093.16 2,093.16	Postage Mtr: GOV 5/7	01-001-000-0000-6203	79000440802165	N
2677 2677 2677 2677	Red Wing Shoe Stor	re (Red Wing) 451310	Total	191.24 203.99 174.24 208.24 777.71	Safety Boots-PGrant Safety Boots-JNevitt Safety Boots-JAnderson Safety Boots - AMajerus	03-310-000-0000-6417 03-310-000-0000-6417 03-310-000-0000-6417 61-398-000-0000-6417	23469 23469 23469 23469	N N N
14228	Rezansoff/Grant or I Warrant #	Kelly 451311	Total	1,579.00 1,579.00	55.772.0590 Overpmt	81-850-000-0000-2102		N
14224 14224 14224	Richard S. Hegge Li Warrant #	ving Trust 451312	Total	150.00 500.00 350.00 1,000.00	Permanent ROW 027-002 Admin Settlement 027-002 Temp Const Easmt 027-002	03-320-000-0000-6311 03-320-000-0000-6311 03-320-000-0000-6311	40-036-3100 40-036-3100 40-036-3100	N N N
6068 6068	River Country Coope Warrant #		Total	8.50 38.00 38.00 84.50	Unid 5538 5g Unid 0804 22.37g Unid 0804 20.01	03-340-000-0000-6567 03-340-000-0000-6567 03-340-000-0000-6567	294380 294380 294380	N N N
3315	Ryan Glass Inc Warrant #	451314	Total	759.65 759.65	#1423 Rpr Windshield 5/22/20	01-201-000-0000-6303	6890	N
5192 5192	SUMMIT FIRE PRO	TECTION		170.00 170.00	Sprkl Inspect - RW Sprkl Inspect - Rcy	03-350-000-0000-6283 61-398-000-0000-6283	1518139 1518119	N N

Goodhue County

INTEGRATED FINANCIAL SYSTEMS

WARRANT REGISTER Auditor Warrants

Approved 06/12/2020 Pay Date 06/12/2020

Vendor #	Vendor Name Warrant #	451315	Total	<u>Amount</u> 340.00	Description OBO#	On-Behalf-of-N	Account Number lame	Invoice # From Date	PO# Tx To Date
6921	Us Bank Warrant #	451316	Total	500.00 500.00	Admin Fee 5/20-4/21 20	012A	35-820-000-0000-6783	5747345	N
3418	Verizon Wireless			57.52	Cell Phone 5/5-6/4/20		01-031-000-0000-6202	9855959280	N
3418				40.01	Mobile Data Crd 5/5-6/4	4/20	01-055-000-0000-6206	9855959280	N
3418				52.53	Cell Phone 5/5-6/4/20		01-061-000-0000-6202	9855959280	N
3418				52.53	Cell Phone 5/5-6/4/20		01-063-000-0000-6202	9855959280	N
3418				42.53	Cell Phone 5/5-6/4/20		01-091-000-0000-6202	9855959280	N
3418				42.53	Cell Phone 5/5-6/4/20		01-091-132-0000-6202	9855959280	N
3418				70.02	Cell Phone 4/27-5/26/2	0	01-103-000-0000-6202	9855482451	N
3418				52.53	Cell Phone 5/5-6/4/20		01-103-000-0000-6202	9855959280	N
3418				80.02	Mobile Data Crd 5/5-6/4	4/20	01-103-000-0000-6206	9855959280	N
3418				392.77	Cell Phone 5/5-6/4/20		01-111-000-0000-6202	9855959280	N
3418				52.53	Cell Phone 5/5-6/4/20		01-121-000-0000-6202	9855959280	N
3418				40.01	Mobile Data Crd 5/5-6/4	4/20	01-121-000-0000-6206	9855959280	N
3418				105.06	Cell Phone 5/5-6/4/20		01-127-127-0000-6202	9855959280	N
3418				95.06	Cell Phone 5/5-6/4/20		01-127-129-0000-6202	9855959280	N
3418				1,773.97	Cell Phone 5/5-6/4/20		01-201-000-0000-6202	9855959280	N
3418				42.53	Cell Phone 5/5-6/4/20		01-201-000-0000-6202	9855959280	N
3418				1,044.17	Mobile Data Crd 5/5-6/4	4/20	01-201-000-0000-6206	9855959280	N
3418				35.01	GPS Data Crd 5/2-6/1/2	20	01-201-000-0000-6206	9855754389	N
3418				85.06	Cell Phone 5/5-6/4/20		01-205-000-0000-6202	9855959280	N
3418				80.02	Mobile Data Crd 5/5-6/4	4/20	01-205-000-0000-6206	9855959280	N
3418				249.66	Cell Phone 5/5-6/4/20		01-207-000-0000-6202	9855959280	N
3418				212.65	Cell Phone 5/5-6/4/20		01-210-000-0000-6202	9855959280	N
3418				40.01	Mobile Data Crd 5/5-6/4	4/20	01-210-000-0000-6206	9855959280	N
3418				305.18	Cell Phone 5/5-6/4/20		01-255-000-0000-6202	9855959280	N
3418				52.53	Cell Phone 5/5-6/4/20		01-281-280-0000-6202	9855959280	N
3418				52.53	Cell Phone 5/5-6/4/20		01-601-000-0000-6202	9855959280	N
3418				127.59	Maint Cell		03-310-000-0000-6202	783151777	N
3418				285.18	Contr Cell		03-320-000-0000-6202	783151777	N
3418				125.05	Data Cards		03-320-000-0000-6206	783151777	N
3418				42.53	Admin Cell		03-330-000-0000-6202	783151777	N
3418				47.53	Mech Cell		03-340-000-0000-6202	783151777	N
3418				127.59	Cell Phone 5/5-6/4/20		11-420-600-0010-6202	9855959280	N
3418				147.59	Cell Phone 5/5-6/4/20		11-430-700-0010-6202	9855959280	N
3418				80.04	Cell Phone 5/5-6/4/20		11-430-740-3580-6020	9855959280	N
									• •

Goodhue County



WARRANT REGISTER Auditor Warrants

Approved 06/12/2020 Pay Date 06/12/2020

	Vendor Name Verizon Wireless Warrant #	451317	Total	Amount 95.58 85.06 42.53 74.39 42.53 6,472.16	Description OBO# On-Behal Cell Phone 5/5-6/4/20 PEER Cell Phone 5/5-6/4/20 Cell Phone 5/5-6/4/20 Cell Phone 5/5-6/4/20 Cell Phone 5/5-6/4/20 Cell Phone 5/5-6/4/20	Account Number f-of-Name 11-466-450-0000-6202 11-466-462-0000-6202 11-466-466-0000-6202 11-467-467-0000-6202 11-479-479-0000-6202	Invoice # From Date 9855959280 9855959280 9855959280 9855959280 9855959280	PO# Tx To Date N N N N
14226	Westgard/Robert			600.00	Temp Const Easmt 027-002	03-320-000-0000-6311	14-002-0202	N
14226				2,400.00	Permanent ROW 027-002	03-320-000-0000-6311	14-002-0202	N
	Warrant #	451318	Total	3,000.00				
1092	Widseth Smith Nolt	ing		2,570.00	Prel Dsn Br L0546 598-022	03-320-000-0000-6281	207702	N
	Warrant #	451319	Total	2,570.00				
73383	Xcel Energy			8,530.81	Electric: LEC 5/2020	01-111-112-0000-6251	51-4345908-1	N
73383	7.00. <u></u>			132.37	Elec: Pnr Rd Storg 4/28-5/28	01-201-000-0000-6251	687213198	N
73383				264.76	Pn Isl Rad Twr 4/21-5/19	01-201-000-0000-6251	687213198	N
73383				244.50	Cn Fls rad Twr 4/21-5/20	01-201-000-0000-6251	687213198	N
73383				305.91	Elec: Seymour St 4/28-5/28	01-201-000-0000-6251	687213198	N
73383				60.79	Gas: Pnr Rd Storg 4/28-5/28	01-201-000-0000-6252	687213198	N
73383				283.67	Elec: Aspen Rad Twr 4/28-5/28	01-209-000-0000-6251	687213198	N
73383				25.85	Gas: Aspen Rad Twr 4/28-5/28	01-209-000-0000-6252	687213198	N
73383				13.96	St Lts - 2N	03-310-000-0000-6251	51-57625991	N
73383				13.61	St Lts - 2S	03-310-000-0000-6251	51-60402524	N
73383				46.00	St Lts - 66	03-310-000-0000-6251	51-63607118	N
73383				46.04	St Lts - 1	03-310-000-0000-6251	51-63607118	Ν
73383				24.07	St Lts - 5	03-310-000-0000-6251	51-64100936	N
73383				61.69	St Lts - Bench	03-310-000-0000-6251	51-67548181	N
73383				185.07	Signals - 601 Bench	03-310-000-0000-6251	51-67548181	N
73383				1,684.90	Elec - RW	03-350-000-0000-6251	51-51300497	N
73383				112.83	Elec - RW Shared	03-350-000-0000-6251	51-101960186	N
73383				81.51	Gas - RW	03-350-000-0000-6252	51-53157485	N
73383				37.78	Gas - RW Shared	03-350-000-0000-6252	51-101960186	N
73383				64.39	St Lts - Park	03-521-000-0000-6251	51-464380802	N
73383				16.39	Sec Lt - Park	03-521-000-0000-6251	51-73725269	Ν
73383				50.60	Elec - Drop Shed	61-398-192-0000-6251	51-69848451	N
73383				705.91	Elec - Rcy	61-398-192-0000-6251	51-69848451	N
73383				68.33	Gas - Rcy	61-398-192-0000-6252	51-69848451	N
	Warrant #	451320	Total	13,061.74				

PONCELET 06/12/2020

10:14:18AM Warrant Form **WFXX** Auditor's Warrants

Goodhue County

INTEGRATED FINANCIAL SYSTEMS

WARRANT REGISTER
Auditor Warrants

Approved 06/12/2020 Pay Date 06/12/2020 Page 8

		<u>Description</u>	Account Number	<u>Invoice #</u>	<u>PO# Tx</u>
<u>Vendor #</u> <u>Vendor Name</u>	<u>Amount</u>	<u>OBO#</u>	On-Behalf-of-Name	From Date	To Date
11965 Zemke Trucking LLC	4,827.00	Landfill Disp - May	61-397-000-0000-6839	1644	N

Warrant # 451321 Total... 4,827.00

Warrant Form WFXX Total... 483,857.11 190 Transactions

Goodhue County

INTEGRATED FINANCIAL SYSTEMS

WARRANT REGISTER Auditor Warrants

Approved 06/12/2020 Pay Date 06/12/2020

					<u>Description</u>	Account Number	Invoice #	PO# Tx
Vendor#	Vendor Name			<u>Amount</u>	OBO# On-Behalf-of-	Name_	From Date	To Date
12044	American Tower Corp	ooration		575.00	Frontenanc Twr Rent: 6/2020	01-201-000-0000-6342	407263141	N
	Warrant #	30973	Total	575.00				IN
8587	D & T Ventures LLC			520.38	Web Tax Support 6/2020	01-063-000-0000-6268	300239	N
	Warrant #	30974	Total	520.38				
1188	Department Of Trans	portation-Stat	te of MN	607.76	599-092 Br#R0004 ABS/RW	03-320-000-0000-6278	P-11519	N
1188	•	•		1,125.27	599-130 Br#L0736 ABS/RW	03-320-000-0000-6278	P-11519	N
1188				985.67	030-948 Br#L5948 ABS/RW	03-320-000-0000-6278	P-11519	N
1188				511.01	599-1285 Br#L0698 ABS/RW	03-320-000-0000-6278	P-11519	N
1188				509.94	031-574 Br#L0574 ABS/RW	03-320-000-0000-6278	P-11519	N N
1188				389.32	621-013 Mat'l Testing	03-320-000-0000-6287	P-11519	N N
	Warrant #	30975	Total	4,128.97	•			.,
12563	Forum Communicatio	ins Co		392.00	6/15 PAC Mtg 6/3	01-127-128-0000-6242	CL01762269	N
12000	Warrant #	30976	Total	392.00	one in the mig en	01 127 120 0000 0212	0201702200	IN
0404	12 11 T 1			0.40	L/T.M. 0000	04 400 000 0000 0000	07000	
	Kwik Trip Inc			8.10	KT May 2020	01-103-000-0000-6303	278333	N
3124				235.60	KT May 2020	01-103-000-0000-6567	278333	N
3124				336.93	KT May 2020	01-127-127-0000-6567	278333	N
3124				48.46	KT May 2020	01-127-129-0000-6567	278333	N
3124				24.30	KT May 2020	01-130-000-0000-6303	278333	N
3124				166.02	KT May 2020	01-130-000-0000-6567	278333	N
3124				356.10	KT May 2020	01-201-000-0000-6303	278334	N
3124				23.46	KT May 2020	01-201-000-0000-6565	278334	N
3124				6,073.71	KT May 2020	01-201-000-0000-6567	278334	N
3124				313.68	KT May 2020	01-205-000-0000-6565	278334	N
3124				58.92	KT May 2020	01-281-280-0000-6567	278334	N
3124				1,168.88	KT May 2020	03-340-000-0000-6565	278333	N
3124	10/		T-4-1	66.35	KT May 2020	03-340-000-0000-6567	278333	N
	Warrant #	30977	Total	8,880.51				
5570	L & L Street Rod and	Sports Truck		350.00	#1821 Replace Pushbumper 6/9	01-201-000-0000-6303	2942	N
	Warrant #	30978	Total	350.00				
44	Marco Technologies I	LLC		462.64	Printer Support 6/5-7/4/20	01-063-000-0000-6302	INV652545	N
44	-			1,990.50	SAN Install Svcs 5/2020	34-063-000-0000-6669	INV7630277	N N
	Warrant #	30979	Total	2,453.14				• •
8820	Mayo Clinic Health Sy	ystem, Red W	/ing	58.86	Medical:Wellentin, Z DOC 11/19	01-207-000-0000-6272	MP1234762461	N

PONCELET 06/12/2020

10:14:18AM
Warrant Form WFXX-ACH
Auditor's Warrants

Goodhue County



WARRANT REGISTER Auditor Warrants

Approved 06/12/2020 Pay Date 06/12/2020

	Vendor Name Mayo Clinic Health Warrant #	System, Red V 30980	Ving Total	Amount 112.51 171.37	Description OBO# On-Behalt Medical:Wellentin, Z DOC 11/19	Account Number f-of-Name 01-207-000-0000-6272	Invoice # From Date MH103099296501	PO# Tx To Date N
503	Mjs Security Inc Warrant #	30981	Total	1,440.00 1,440.00	Consultant Fee 5/18-5/28/20	01-063-000-0000-6278	2005312	N
1727	Red Wing City-Fina Warrant #	ance 30982	Total	329.81 329.81	Evidence Rm Supplies 5/13/20	01-201-000-0000-6420	0045407	N
2606	SHI International C Warrant #	30983	Total	1,787.88 1,787.88	Surface Tablet & Accs 5/22/20	01-091-132-0000-6480	B11780598	N
11982 11982 11982	Summit Food Serv Warrant #	ice LLC 30984	Total	446.81 285.01 4,472.02 5,203.84	Inmate Laundry 5/9-5/15/20 Condiments 5/15/20 Inmate Meals 5/9-5/15/20	01-207-000-0000-6366 01-207-000-0000-6463 01-207-000-0000-6463	INV2000079349 INV2000079347 INV2000079348	N N N
	Warrant Form	WFXX-ACH Final	Total	26,232.90 510,090.01	33 Transactions 223 Transactions			

PONCELET 06/12/2020

10:14:18AM
Warrant Form WFXX-ACH
Auditor's Warrants

Goodhue County

WARRANT REGISTER Auditor Warrants

Approved 06/12/2020 Pay Date 06/12/2020



WARRANT RUN		WARRANT <u>FORM</u>	STARTING WARRANT NO.	ENDING <u>WARRANT NO.</u>	DATE OF PAYMENT	DATE OF <u>APPROVAL</u>	PP[<u>COUNT</u>	AMOUNT	CT <u>COUNT</u>	X <u>AMOUNT</u>
48	483,857.11	WFXX	451274	451321	06/12/2020	06/12/2020				
12	26,232.90	WFXX-ACH	30973	30984	06/12/2020	06/12/2020	1	520.38	11	25,712.52
	510,090.01	TOTAL								

Goodhue County

WARRANT REGISTER Auditor Warrants

Approved 06/12/2020 Pay Date 06/12/2020



Page 12

RECAP BY FUND

<u>FUND</u>	<u>AMOUNT</u>	NAME	ACH AMOUNT	NON-ACH AMOUNT
1	72,279.84	County General Revenue	18,878.20	53,401.64
3	410,832.10	County Road and Bridge	5,364.20	405,467.90
11	1,360.97	Health & Human Service Fund	-	1,360.97
34	1,990.50	Capital Plan	1,990.50	-
35	500.00	Debt Service Fund	-	500.00
61	8,689.23	Waste Management Facilities	-	8,689.23
72	12,598.00	Other Agency Funds	-	12,598.00
81	1,839.37	Settlement Fund	-	1,839.37
	510,090.01	TOTAL	26,232.90 TOTAL ACH	483,857.11 TOTAL NON-ACH

9:19:27AM

Goodhue County WARRANT REGISTER

INTEGRATED FINANCIAL SYSTEMS

Page 1

Manual Warrants

					<u>Description</u>	<u>Account Number</u>	<u>Invoice #</u>	<u>PO #</u>
Warr # Vend	lor # Vendor Name	Э		Amount	OBO#	On-Behalf-of-Name	From Date	To Date
11955 1	11872 Intellicents	_						
				985.71	Consultant Fee 6/2	020 01-061-000-0000-6278	606	0
				111.95	Consultant Fee 6/2	020 11-420-600-0010-6283	606	0
				43.05	Consultant Fee 6/2	020 11-420-640-0010-6283	606	0
				154.99	Consultant Fee 6/2	020 11-430-700-0010-6283	606	0
				43.05	Consultant Fee 6/2	020 11-479-478-0000-6283	606	0
				77.50	Consultant Fee 6/2	020 11-479-479-0000-6283	606	0
	Warrant #	11955	Total	1,416.25	Date 6/15/2020			
			. =	4 440 0=				
		Fin	al Total	1,416.25	6 7	ransactions		

9:19:27AM

Goodhue County



Page 2

Warr # Vendor #

RECAP BY FUND	<u>FUND</u>	<u>AMOUNT</u>	NAME
	1	985.71	County General Revenue
	11	430.54	Health & Human Service Fund
		1 416 25 TOTAL	

9:27:32AM

Goodhue County WARRANT REGISTER

INTEGRATED FINANCIAL SYSTEMS

Page 1

Manual Warrants

Warr # Vendor # Vendor Name

11956

1358 Wells Fargo Brokerage-Premium Paid

Warrant #

11956

<u>Amount</u>

Description
OBO# On-Beha

Account Number

Invoice # From Date PO# To Date

0

110.00 Safekeeping Fees 6/2020

110.00 Date 6/15/2020

On-Behalf-of-Name

01-001-000-0000-6375

Total

Final Total...

110.00

Transactions

9:27:32AM

Goodhue County



Page 2

Warr # Vendor #

RECAP BY FUND <u>FUND</u> <u>AMOUNT</u> <u>NAME</u>

1 110.00 County General Revenue

110.00 TOTAL

Goodhue County



WARRANT REGISTER Auditor Warrants

Approved 06/19/2020 Pay Date 06/19/2020

V #	Vandar Nama			A a 4	Description On Dahatt	Account Number	Invoice #	<u>PO# Tx</u>
<u>venaor #</u>	<u>Vendor Name</u>			<u>Amount</u>	OBO# On-Behalf	<u>-of-Name</u>	<u>From Date</u>	To Date
8821	A+ Services			147.00	Steamer Door Gasket 6/15/20	01-207-000-0000-6304	45242	N
	Warrant #	451353	Total	147.00				
10529	ADP, LLC			7,423.14	Payroll Proc 5/15-5/29/20	01-061-000-0000-6279	558799902	NI
10323	Warrant #	451354	Total	7,423.14	1 ayron 1 100 0/10-3/23/20	01-001-000-0000-0273	330133302	N
	Wallant II	701007	i otai	7,420.14				
11194	Albertz/Theresa			56.00	55.990.022A Overpmt	81-850-000-0000-2132		N
	Warrant #	451355	Total	56.00				
6266	Bolton & Menk Inc			160.00	HSIP Lt Proj 070-011	03-320-000-0000-6281	251527	N.I
0200	Warrant #	451356	Total	160.00	H3IP LI F10J 070-011	03-320-000-0000-0281	251521	N
	vvairaiit #	401000	i Otai	100.00				
10485	Cannon Auto Repai	r		69.77	#1524 Oil/Rot Tires 5/12/20	01-201-000-0000-6303	50151	Ν
	Warrant #	451357	Total	69.77				
44420	Combined			400.00	EOC Phone Lines 6/2020	04 204 200 0000 0204	C40 F34 0430	
11439	Century Link	454050	Total	129.00	EOC Prione Lines 6/2020	01-281-280-0000-6201	612 E31-0139	N
	Warrant #	451358	Total	129.00				
7779	CJ Spray Inc			80.00	Rpr Lbr Line Sprayer 1810	03-340-000-0000-6304	3156581	Ν
7779				135.50	Rpr Pts Line Sprayer 1810	03-340-000-0000-6563	3156581	N
	Warrant #	451359	Total	215.50				
40-00	5				(0) 5 11 5 7 7 7		40000400400	
	Dell Marketing Lp			6,365.44	(8) Desktop Computers 5/30	34-310-000-0000-6432	10396480438	N
12768		.=		2,330.65	Rugged Laptop Computer 5/28	34-340-000-0000-6480	10396061601	N
	Warrant #	451360	Total	8,696.09				
7030	30 First Farmers & Merchants Bank-RW		20,625.00	RW Post Close LOC 6/2019	61-397-000-0000-6835	61210	N	
	Warrant #	451361	Total	20,625.00				.,
	Frandsen Bank & Tr	ust		1,118.00	Tax Crt 55.858.0550 Pay 19	81-850-000-0000-2106		N
4467				29.85	Tax Crt Int 55.858.0550 Pay 19	81-850-000-0000-2106		N
4467				766.00	Tax Crt 55.858.0780 Pay 19	81-850-000-0000-2106		N
4467				20.45	Tax Crt Int 55.858.0780 Pay 19	81-850-000-0000-2106		N
4467				918.00	Tax Crt 55.854.0280 Pay 19	81-850-000-0000-2106		N
4467	Warrant #	451362	Total	24.51 2,876.81	Tax Crt Int 55.854.0280 Pay 19	81-850-000-0000-2106		N
	vvarrant#	451362	i otai	2,076.01				
3266	6 Frontier Communication 109.85			109.85	Phone:Wnmgo Office 6/4-7/3/20	01-201-000-0000-6201	507-824-2497	Ν
3266				67.75	Kenyon Phone	03-350-000-0000-6201	123197-2	N
3266				69.99	Kenyon DSL	03-350-000-0000-6209	123197-2	N
	Warrant #	451363	Total	247.59				

Goodhue County



WARRANT REGISTER Auditor Warrants

Approved 06/19/2020 Pay Date 06/19/2020

	Vendor Name J.R.'s Appliance Dis Warrant #	posal Inc 451364	Total	Amount 2,246.00 2,246.00	Description OBO# On-Behalf-of-I Elec Disposal-Landf	Account Number Name 61-397-000-0000-6258	Invoice # From Date 101174	PO# Tx To Date N
13230	Johnson Law RW LI Warrant #	_C 451365	Total	2,100.00 2,100.00	Prof Svc 5/2020	01-011-000-0000-6271		N
1432	Johnson Tire Service Warrant #	e 451366	Total	37.00 37.00	Tire Rpr 1407	03-340-000-0000-6575	31937	N
14231	Jones/Michael D Warrant #	451367	Total	22.00 22.00	54.992.0102A Overpmt	81-850-000-0000-2132		N
14237	Kacena/Eric Warrant #	451368	Total	65.00 65.00	Refund Fee 6/2020	01-201-238-0000-6850		N
10371	Keefe Supply Warrant #	451369	Total	288.00 288.00	Ear Buds 6/2/20	01-207-240-0000-6464	1302685	N
7072	Lockridge Grindal Na Warrant #	auen 451370	Total	1,666.67 1,666.67	Fed Lobby Jun	03-330-000-0000-6278	106122	N
11192	MetLife Dental			50.92	Dental Ins: S. Mahn 6/20	01-000-000-9001-2021		N
11192				101.86	Dental Ins: G. Schoener 6/20	01-000-000-9001-2021		Ν
11192				31.02	Dental Ins: M. Holst 6/20	01-000-000-9001-2021		N
11192				50.92	Dental Ins: M. Banks 6/20	01-000-000-9001-2021		Ν
11192				31.02	Dental Ins: B. Golver 6/20	01-000-000-9001-2021		Ν
11192				50.92	Dental Ins: J. Adams 6/20	01-000-000-9001-2021		N
11192				50.92	Dental Ins: R. Glasenapp 6/20	01-000-000-9001-2021		N
11192				50.92	Dental Ins: L. Bryngelson 6/20	01-000-000-9001-2021		N
	Warrant #	451371	Total	418.50				
6715	Metro Sales Inc			55.30	Copies Const	03-320-000-0000-6302	1608376	N
6715				100.00	Copies Admin	03-330-000-0000-6302	1608376	N
6715				48.58	Copies PerLs 5/22/19-6/8/20	03-330-000-0000-6302	1608376	N
	Warrant #	451372	Total	203.88	·			.,
12921	MHS Inc Warrant #	451373	Total	183.40 183.40	QuickScore Forms 10/11/18	01-255-000-0000-6401	1008671	N
2124	Minnesota Chemica Warrant #	Company 451374	Total	442.04 442.04	Washer/Dryer Rpr 6/09/20	01-207-000-0000-6304	481094	N

anderson 06/19/2020

9:07:47AM
Warrant Form WFXX
Auditor's Warrants

Goodhue County



WARRANT REGISTER Auditor Warrants

Approved 06/19/2020 Pay Date 06/19/2020

					Description	Account Number		<u>PO# Tx</u>
	Vendor Name			<u>Amount</u>	OBO# On-Behalf-of-N			<u>To Date</u>
8522	Minnesota Energy F			20.76	Gas: PI Tower 5/13-6/11/20	01-201-000-0000-6252	05045427210000	N
	Warrant #	451375	Total	20.76				
7376	Mn Mutual Life Ins			5.20	Basic Life: J. Adams 6/20	01-000-000-9001-2022		N
7376				44.00	EE Life Ins: J. Adams 6/20	01-000-000-9001-2022		N
7376				0.56	Dpndtnt Life Ins:J. Adams 6/20	01-000-000-9001-2022		N
7376				5.20	Basic Life: C. Marcus 6/20	01-000-000-9001-2022		N
7376				0.56	Dpndtnt Life Ins:C.Marcus 6/20	01-000-000-9001-2022		N
7376				5.20	Life Ins: S. Betcher 6/20	01-000-000-9001-2022		N
7376				5.20	Basic Life: P. Trebil 6/20	01-000-000-9001-2022		N
7376				0.56	Dpndt Life Ins: P. Trebil 6/20	01-000-000-9001-2022		N
7376				128.00	Spouse Life: P. Trebil 6/20	01-000-000-9001-2022		N
7376				5.20	Basic Life: N. Buck 6/20	01-000-000-9001-2022		N
7376				183.60	EE Life Ins: S. Betcher 6/20	01-000-000-9001-2022		N
7376				5.20	Life Ins: B. Mattson 6/20	01-000-000-9001-2022		N
7376				5.20	Basic Life: B. Schultz 6/20	01-000-000-9001-2022		N
7376				17.00	Spouse Life: B. Schultz 6/20	01-000-000-9001-2022		N
	Warrant #	451376	Total	410.68				
7078	7078 Mortgage Information Svcs (Oh)		7.96	52.160.0670 Overpmt	81-850-000-0000-2102		N	
	Warrant #	451377	Total	7.96				
7117	Northern Safety Co	Inc		98.90	Nitrile Gloves-RC	61-398-192-0000-6418	904005345	Т
	Warrant #	451378	Total	98.90				•
11013	Office Of MN.IT Services 1.700		1,700.00	Mnet Collaboration 5/2020	01-063-000-0000-6301	DV20050426	N	
11013				151.36	EOC Phone Lines 4/2020	01-281-280-0000-6201	W20040471	N.
	Warrant #	451379	Total	1,851.36				.,
14232	Prescott/Evan			5.00	Refund Fee 6/2020	01-201-238-0000-6850		N
	Warrant #	451380	Total	5.00				.,
2570	Quality Power Solutions 2,093.72		Rpr Meyers UPS: ADC 5/18/20	01-111-112-0000-6305	29859368	N		
2570	-		Rpr Meyers UPS: JUS 5/18/20	01-111-116-0000-6305	29859368	N.		
	Warrant #	451381	Total	7,637.46	•			.,
14236	Radke/Tom			866.70	Reimb Witness Airfare 6/10/20	01-091-131-0000-6358		N
	Warrant #	451382	Total	866.70				14
10374	Ratwik Roszak & M	aloney PA		87.50	5025-0006:Investigation 2/2020	01-061-000-0000-6278	66148	N

9:07:47AM
Warrant Form WFXX
Auditor's Warrants

Goodhue County

INTEGRATED FINANCIAL SYSTEMS

WARRANT REGISTER Auditor Warrants

Approved 06/19/2020 Pay Date 06/19/2020 Page 4

Vendor #	Vendor Name Warrant #	451383	Total	Amount 87.50	<u>Description</u> <u>OBO#</u> <u>On-Behalf-of-N</u>	Account Number Name	Invoice # From Date	<u>PO # Tx</u> <u>To Date</u>
70136	Ripley's Rental And Warrant #	Sales 451384	Total	44.29 44.29	LP - Mastic	03-310-000-0000-6508	52323	N
10300	SeaChange Warrant #	451385	Total	600.00 600.00	2020 PNP Bal Trans Cases 2/29	01-071-171-0000-6405	511345	N
4926	Sgts Inc Warrant #	451386	Total	3,646.90 3,646.90	Maint Plan Q220	01-207-000-0000-6301	SC 20040-2	N
5029 5029	Short Elliot Hendrick Warrant #	451387	Total	1,116.76 1,443.98 2,560.74	Monitor Wan Lndf Monitor RW Lndf	61-397-000-0000-6283 61-397-000-0000-6283	387060 387061	N N
873	Siewert's Garage, In Warrant#	c. 451388	Total	125.00 125.00	#1226 Jump Start 5/28/20	01-201-000-0000-6309	2163012	N
11772	Tech-One Services Warrant #	LLC 451389	Total	285.00 285.00	Sprinker Sys Rpr	61-398-000-0000-6305	3919	N
2469	Toshiba Financial Se	ervices (L.A.)		72.41	Copier 6/2020	01-005-000-0000-6302	5010417977	N
2469				12.13	Copies 4/2020	01-005-000-0000-6302	5010417977	N
2469				12.14	Copies 4/2020	01-031-000-0000-6302	5010417977	N
2469				72.41	Copier 6/2020	01-031-000-0000-6302	5010417977	N
2469				184.76	Copier 6/2020	01-041-000-0000-6302	5010417976	N
2469				36.74	Copies 4/2020	01-041-000-0000-6302	5010417976	N
2469				203.02	Copier 6/2020	01-055-000-0000-6302	5010417969	N
2469				94.86	Copies 4/2020	01-055-000-0000-6302	5010417969	N
2469				72.40	Copier 6/2020	01-061-000-0000-6302	5010417977	N
2469				12.13	Copies 4/2020	01-061-000-0000-6302	5010417977	N
2469				59.75	Copier 6/2020	01-121-000-0000-6302	5010417975	N
2469				0.70	Copies 4/2020	01-121-000-0000-6302	5010417975	N
2469				135.51	Copier 6/20	01-201-000-0000-6302	5010417967	N
2469				9.59	Copies 4/20	01-201-000-0000-6302	5010417967	N
2469				75.86	Patrol Copier 6/20	01-201-000-0000-6302	5010417971	N
2469				3.27	Patrol Copies 4/20	01-201-000-0000-6302	5010417971	N
2469				238.36	Intake Copier 6/20	01-207-000-0000-6302	5010417968	N
2469				62.12	Intake Copies 4/20	01-207-000-0000-6302	5010417968	N
2469				216.93	Admin Copier 6/20	01-207-000-0000-6302	5010417966	N
2469			0-	5.23	Admin Copies 4/20 0.2010 Integrated Financial System	01-207-000-0000-6302	5010417966	N

Copyright 2010-2019 Integrated Financial Systems

9:07:47AM
Warrant Form **WFXX**Auditor's Warrants

Goodhue County



WARRANT REGISTER
Auditor Warrants

Approved 06/19/2020 Pay Date 06/19/2020

					<u>Description</u>		Account Number	Invoice #	<u>PO#</u> <u>Tx</u>
Vendor#	Vendor Name			<u>Amount</u>	<u>OBO#</u>	On-Behalf-of-N	<u>lame</u>	From Date	To Date
2469	Toshiba Financial S	Services (L.A.)		237.06	Copier 6/2020		01-281-280-0000-6302	5010417965	N
2469				58.81	Copies 4/2020		01-281-280-0000-6302	5010417965	N
2469				190.61	Copier 6/2020		01-601-000-0000-6302	5010417970	N
2469				45.49	Copies 4/2020		01-601-000-0000-6402	5010417970	N
	Warrant #	451390	Total	2,112.29					
13883	Turnkey Correction	S		4.32	Indigent Supplies 5/1-5	5/31/20	01-207-000-0000-6465	10006199	N
13883				204.99	10% Inmate Calls 5/1-	5/15/20	01-207-240-0000-6201	10005318	N
13883				297.09	10% Inmate Calls 5/16	6-5/31/20	01-207-240-0000-6201	10005955	N
	Warrant #	451391	Total	506.40					
2846	Uline			222.01	Sand Bags (500)		03-310-000-0000-6504	120695063	N
	Warrant #	451392	Total	222.01					
1890	Walts Shoe Service	e		153.95	Safety Boots - D Peter	rson	61-398-000-0000-6417	6/10/2020	N
	Warrant #	451393	Total	153.95					
11465	Wells Fargo Vendo	r Fin Serv		44.17	HIth Unit Copier 6/20		01-207-000-0000-6302	5010417961	N
11465				11.58	HIth Unit Copies 4/20		01-207-000-0000-6302	5010417961	N
	Warrant #	451394	Total	55.75					
	Warrant Form	WFXX	Total	69,617.04	102 Tra	nsactions			

9:07:47AM
Warrant Form WFXX-ACH
Auditor's Warrants

Goodhue County



WARRANT REGISTER Auditor Warrants

Approved 06/19/2020 Pay Date 06/19/2020

					<u>Description</u>	Account Number	Invoice #	PO# Tx
Vendor#	Vendor Name			<u>Amount</u>	<u>OBO#</u> On	-Behalf-of-Name	From Date	To Date
1188	Department Of Tra	nsportation-Sta	ate of MN	300.00	Elec: CF Twr 7/20-6/21	01-201-000-0000-6251	0000070757	N
	Warrant #	30989	Total	300.00				
1273	Erickson Engineeri	na Co I I C		1,045.00	Prelim Eng CR 44 Br #L052	1 03-320-000-0000-6278	13638	N
1275	Warrant #	30990	Total	1,045.00	Trellin Ling Ort 44 bi #2002	03-320-000-0000-0270	10000	IN
	Traire ii	00000	· otaliii	1,01010				
	Forum Communica	itions Co.		177.03	Notice CIA Weed Eradicatio		CL01762464	N
12563				88.52	Notice Ordinance Revisions	6/4 01-127-128-0000-6242	CL01762465	N
	Warrant #	30991	Total	265.55				
10073	Gorman & Broderio	ck LLC		2,100.00	Prof Svc 5/2020	01-011-000-0000-6271		N
	Warrant #	30992	Total	2,100.00				
5570	L & L Street Rod a	•		350.00	#1723 Rpl Pushbumper 6/1	7/20 01-201-000-0000-6303	2945	N
	Warrant #	30993	Total	350.00				
503	Mjs Security Inc			3,600.00	Consultant Fee 6/1-6/15/20	01-063-000-0000-6278	2006151	N
	Warrant #	30994	Total	3,600.00				.,
2442	5 5				5.5.45.45.4	/= /aa	000.40	
2442	Riester Refrigeratio			709.00	Rpl Dect Exh/Dishwasher 5/	/7/20 01-207-000-0000-6304	86948	N
	Warrant #	30995	Total	709.00				
11982	Summit Food Serv	ice LLC		446.81	Inmate Laundry 5/16-5/22/2	0 01-207-000-0000-6366	INV2000079934	N
11982				21.24	Condiments 5/20/20	01-207-000-0000-6463	INV2000079932	N
11982				4,770.64	Inmate Meals 5/16-5/22/20	01-207-000-0000-6463	INV2000079933	N
	Warrant #	30996	Total	5,238.69				
	Warrant Form	WFXX-ACH	Total	13,608.24	11 Transact	tions		
		Final	l Total	83,225.28	113 Transact	tions		

9:07:47AM Warrant Form **WFXX-ACH** Auditor's Warrants

Goodhue County



WARRANT REGISTER Auditor Warrants

Approved 06/19/2020 Pay Date 06/19/2020

WARRANT RUN INFORMATION		WARRANT <u>FORM</u>	STARTING WARRANT NO.	ENDING WARRANT NO.	DATE OF PAYMENT	DATE OF APPROVAL	PPE <u>COUNT</u>	AMOUNT	CT <u>COUNT</u>	AMOUNT
42	69,617.04	WFXX	451353	451394	06/19/2020	06/19/2020				
8	13,608.24	WFXX-ACH	30989	30996	06/19/2020	06/19/2020	0		8	13,608.24
	83.225.28	TOTAL								

9:07:47AM
Warrant Form WFXX-ACH
Auditor's Warrants

Goodhue County

WARRANT REGISTER Auditor Warrants

Approved 06/19/2020 Pay Date 06/19/2020



Page 8

RECAP BY FUND

<u>FUND</u>	<u>AMOUNT</u>	<u>NAME</u>	ACH AMOUNT	NON-ACH AMOUNT		
1	41,864.74	County General Revenue	12,563.24	29,301.50		
3	3,732.09	County Road and Bridge	1,045.00	2,687.09		
34	8,696.09	Capital Plan	-	8,696.09		
61	25,969.59	Waste Management Facilities	-	25,969.59		
81	2,962.77	Settlement Fund	-	2,962.77		
	83,225.28	TOTAL	13,608.24 TOTAL ACH	69,617.04 TOTAL NON-ACH		

9:24:43AM

Manual Warrants

Final Total...

Goodhue County

WARRANT REGISTER



Page 1

		<u>Description</u>	Account Number	Invoice #	<u>PO#</u>
Warr # Vendor # Vendor Name	<u>Amount</u>	OBO# On-Beh	<u>nalf-of-Nam</u> e	From Date	To Date
11951 1820 State Of Minnesota-Sales & Use Tax					
	0.21	Receipt Nbr 440135 05/29/202	20 01-105-000-0000-5859		0
	6.84	Receipt Nbr 439627 05/14/202	20 01-207-240-0000-5859		0
	4.46	Receipt Nbr 439255 05/04/202	20 01-601-000-0000-5859		0
	1.03	Receipt Nbr 439852 05/20/202	20 03-310-000-0000-5934		0
	1.25	Warr Nbr 450686 05/08/2020	61-398-000-0000-6420		0
	2.21	Warr Nbr 450686 05/08/2020	61-398-000-0000-6562		0
	-1.85	- Sales Tax Rounding Adj 5/202	20 01-001-000-0000-6850		0
	83.40	S/W Asmt 5/2020	61-000-000-0000-2222		0
	609.45	S/W Mgmt 5/2020	61-000-000-0000-2223		0
Warrant # 11951 Total	707.00	Date 6/19/2020			

Transactions

707.00

9:24:43AM

Goodhue County



Warr#	<u>Vendor #</u>
-------	-----------------

RECAP BY FUND	<u>FUND</u>	<u>AMOUNT</u>	<u>NAME</u>
	1	9.66	County General Revenue
	3	1.03	County Road and Bridge
	61	696.31	Waste Management Facilities
		707.00 TOTAL	

10:00:30AM

Goodhue County WARRANT REGISTER

INTEGRATED FINANCIAL SYSTEMS

Page 1

Manual Warrants

Warr # Vendor # Vendor Name

Description
Amount OBO#

Account Number
On-Behalf-of-Name

Invoice # From Date PO# To Date

11952 3796 Department Of Revenue

62,083.37 St Share-Deed Tax 5/2020 117,853.14 St Share-Mtg Tax 5/2020

72-850-000-0000-2310

0

Warrant #

11952 Total

179,936.51 Date 6/19/2020

72-850-000-0000-2311

0

Final Total...

179,936.51

Transactions

10:00:30AM

Goodhue County



Page 2

Warr # Vendor #

RECAP BY FUND FUND

ND AMOUNT

72

<u>NAME</u>

179,936.51 TOTAL

179,936.51

ndahlstrom 06/22/2020

11957

3:44:16PM

Goodhue County WARRANT REGISTER

INTEGRATED FINANCIAL SYSTEMS

Page 1

Manual Warrants

Warr # Vendor # Vendor Name

1512 Alliance Benefit Group

Warrant #

Description Amount

152.00 COBRA Invoice 5/2020

Account Number OBO# On-Behalf-of-Name

01-061-000-0000-6278

C94050

Invoice #

From Date

0

<u>PO#</u>

To Date

152.00 Date 6/22/2020 11957 Total

Final Total...

152.00

Transactions

ndahlstrom 06/22/2020

3:44:16PM

Goodhue County



Page 2

Warr # Vendor #

RECAP BY FUND <u>FUND</u> <u>AMOUNT</u> <u>NAME</u>

152.00 County General Revenue

152.00 TOTAL

PONCELET 06/25/2020

11:10:44AM

Goodhue County WARRANT REGISTER



Page 1

Manual Warrants

					<u>Description</u>		Account Number	<u>Invoice #</u>	<u>PO #</u>
Warr # Vendor #				<u>Amount</u>	OBO#	On-Behalf-o	<u>f-Nam</u> e	From Date	To Date
11958 11506	Alerus Financial								
				20,316.85	6/25/20 Payroll-C	O HSA Contrib	01-000-000-2504-2005		0
				3,271.14	6/25/20 Payroll-C	O HSA Contrib	03-000-000-2504-2005		0
				11,603.23	6/25/20 Payroll-C	O HSA Contrib	11-000-000-2504-2005		0
				323.08	6/25/20 Payroll-C	O HSA Contrib	61-000-000-2504-2005		0
	Warrant #	11958	Total	35,514.30	Date 6/25/2020				
		Final	Total	35,514.30	4	Transactions			

PONCELET 06/25/2020

11:10:44AM

Goodhue County



Warr # Ve	endor#
-----------	--------

RECAP BY FUND	<u>FUND</u>	<u>AMOUNT</u>	<u>NAME</u>
	1	20,316.85	County General Revenue
	3	3,271.14	County Road and Bridge
	11	11,603.23	Health & Human Service Fund
	61	323.08	Waste Management Facilities
		35,514.30 TOTAL	

9:31:05AM
Warrant Form **WFXX**Auditor's Warrants

Goodhue County

INTEGRATED FINANCIAL SYSTEMS

WARRANT REGISTER Auditor Warrants

Approved 06/26/2020 Pay Date 06/26/2020

Vander #	Vendor Name			Amount	<u>Description</u>	Account Number	Invoice #	PO# Tx
				<u>Amount</u>		<u>-Behalf-of-Name</u>	<u>From Date</u>	To Date
	3D Specialties Inc			152.79	Telespar, Brkaway #64	03-310-000-0000-6504	215821	N
13021				317.54	Telespar, Brkaway #21	03-310-000-0000-6504	215821	N
13021				152.79	Telespar, Brkaway #1	03-310-000-0000-6504	215821	N
13021				77.19	Socket	03-310-000-0000-6504	215821	N
13021				68.60	Shear Bolts for Stock	03-310-000-0000-6504	215821	N
	Warrant #	451517	Total	768.91				
2687	ANCOM Technica	l Center		200.00	Radio Repair Shop	03-340-000-0000-6304	95446	N
	Warrant #	451518	Total	200.00				
2371	Anderson Rock &	Lime Inc		951.60	Surfacing #47	03-310-000-0000-6507	36980	N
2371				85.15	Shouldering #57	03-310-000-0000-6507	36980	N
2371				87.11	Shouldering #2	03-310-000-0000-6507	37151	N
2371				169.65	Shouldering #52	03-310-000-0000-6507	37151	N
2371				341.25	Shouldering #8	03-310-000-0000-6507	37151	N
2371				869.06	Shouldering #8	03-310-000-0000-6507	37261	N
2371				219.69	Shouldering #1	03-310-000-0000-6507	37358	N
2371				178.43	Shouldering #6	03-310-000-0000-6507	37358	N
2371				1,142.38	Surfacing #47	03-310-000-0000-6507	37480	N
2371				704.28	Surfacing #45	03-310-000-0000-6507	37480	N
2371				87.10	Shouldering #7	03-310-000-0000-6507	37261	N
2371				683.80	Shouldering #45	03-310-000-0000-6507	37261	N
2371				43.23	Shouldering #20	03-310-000-0000-6507	37358	N
2371				91.98	Shouldering #14	03-310-000-0000-6507	37358	N
2371				87.43	Shouldering #50	03-310-000-0000-6507	37480	N
2371				45.83	Shouldering #29	03-310-000-0000-6507	37480	N
2371				132.93	Shouldering #17	03-310-000-0000-6507	37480	N
2371				90.35	Shouldering #27	03-310-000-0000-6507	37480	N
2371				174.20	Shouldering #24	03-310-000-0000-6507	37480	N
2371				1,125.13	Surfacing #52	03-310-000-0000-6507	37480	N
	Warrant #	451519	Total	7,310.58	•			•
13308	ArcaSearch Corpo	ration		4,147.50	Proj 1: Cty Surveys & Plats	01-101-103-0000-6284	28395-02	N
	Warrant #	451520	Total	4,147.50	, , , ,			11
14241	Aune/Jerritt			14.96	28.030.2901 Overpmt	81-850-000-0000-2102		N
	Warrant #	451521	Total	14.96				• •
2679	Ayres Associates I	nc		10,000.00	Aerial Photography 5/2020	01-127-126-0000-6278	187016	N

9:31:05AM
Warrant Form **WFXX**Auditor's Warrants

Goodhue County WARRANT REGISTER

Auditor Warrants

Approved 06/26/2020 Pay Date 06/26/2020



Vendor#	Vendor Name Warrant #	451522	Total	Amount 10,000.00	<u>Description</u> <u>OBO#</u> <u>On-Behalf-of-N</u>	Account Number lame	Invoice # From Date	PO# Tx To Date
6635	Beck's Auto Repair Warrant #	451523	Total	199.00 199.00	Tow 14 Toyota 4 Runner 5/1/20	01-201-000-0000-6315		N
11798 11798	Bob the Bug Man, L		Total	250.00 82.50	Cust Program Cockroaches 4/17 Cust Program Cockroaches 3/13	01-001-102-0000-6283 01-001-102-0000-6283	123657 123656	N N
6881	Warrant # Cannon Falls Fire D	451524	Total	332.50 7,999.90	Reimb EWD Exp 7/1/19-6/30/20	01-281-280-0000-6897		NI
0001	Warrant #	451525	Total	7,999.90	Keilib EVVD Exp // // 18-0/30/20	01-201-200-0000-0097		N
1331 1331 1331 1331 1331 1331	Goodhue County Co	oop Elec Assn		125.34 99.14 48.69 62.08 14.00 247.19 46.06	St Lts #24 - RBW St Lts #24 - RBE Signs TH56 & 9 Signs TH19 & 7 Street Lts #1 - Wt Rk Elec - CF Elec - Vasa	03-310-000-0000-6251 03-310-000-0000-6251 03-310-000-0000-6251 03-310-000-0000-6251 03-310-000-0000-6251 03-350-000-0000-6251 03-350-000-0000-6251	17064001 17064002 17064003 17064004 17064005 1293002 901293001	N N N N N N N N N N N N N N N N N N N
1331	Warrant #	451526	Total	7.00 649.50	Park Light	03-521-000-0000-6251	5862001	N
21090	Goodhue County Re Warrant #	ecorder 451527	Total	276.00 276.00	A664752-A664757	01-127-128-0000-6850	202000000278	N
11436 11436 11436	Govt Forms and Su Warrant #	pplies 451528	Total	373.65 1,105.36 1,137.70 2,616.71	AB Envelopes 6/5/20 AB Envelopes 6/15/20 AB Envelopes 6/15/20	01-071-000-0000-6405 01-071-000-0000-6405 01-071-000-0000-6405	0321890 0321889 0321888	N N N
13949	Griesert/Beverly Warrant #	451529	Total	607.22 607.22	Transp Mileage 5/20-6/15/20	01-121-140-0000-6220		N
239 239	GS Direct Inc Warrant #	451530	Total	87.17 87.18 174.35	Scanner Bond Paper 6/17/20 Scanner Bond Paper 6/17/20	01-103-000-0000-6402 01-105-000-0000-6402	357070 357070	N N
3831 3831 3831	H & R Construction Warrant #	Co 451531	Total	694.40 444.00 426.40 1,564.80	Cable Turnbuckle Assy Steel Post 6x6x8.5 SKT-350 SP #1 Top Post	03-310-000-0000-6508 03-310-000-0000-6508 03-310-000-0000-6508	18250 18250 18250	N N N

9:31:05AM
Warrant Form **WFXX**Auditor's Warrants

Goodhue County



WARRANT REGISTER Auditor Warrants

Approved 06/26/2020 Pay Date 06/26/2020

	Vendor Name Jaytech Inc. Warrant #	451532	Total	Amount 126.85 139.00 267.95 533.80	Description OBO# On-Behalf- Tower Chemicals: GOV 6/3/20 Pump Rprs: CB 6/12/20 Heat Lp Chemicals: CB 6/3/20	Account Number of-Name 01-111-110-0000-6413 01-111-115-0000-6413	Invoice # From Date 200014 200286 200015	PO # Tx To Date N N
2459	Kielmeyer Construct Warrant #	etion 451533	Total	162,893.30 162,893.30	2020 Agg Surf Est 1	03-310-000-0000-6327	Est 1	N
13157 13157	Knott/Daniel Warrant #	451534	Total	50.00 1.15 51.15	Per Diem: BOA Mtg 5/18/20 BOA Mileage 5/18/20	01-127-128-0000-6106 01-127-128-0000-6331		N N
13853	Kreps/Abigail Warrant #	451535	Total	15.00 15.00	Refund: Passport Photo 10/15	01-101-000-0000-5457		N
11575 11575 11575	Loffler Companies	Inc. 451536	Total	57.01 200.42 4.00 261.43	Copies 5/1-5/31/20 Copies 5/8-6/7/20 Fuel Surcharge 5/8-6/7/20	01-091-000-0000-6302 01-091-000-0000-6302 01-091-000-0000-6302	3438942 3443349 3443349	N N N
1533	M-R Signs Warrant #	451537	Total	2,506.17 2,506.17	Posts 8' 3#	03-310-000-0000-6504	208467	N
8680	Mayo Clinic Warrant #	451538	Total	35,638.86 35,638.86	Coroner Fees Q220	01-215-000-0000-6273		N
13333	Miller/Richard Warrant #	451539	Total	50.00 50.00	Per Diem: PAC Mtg 6/15/20	01-127-128-0000-6106		N
1630 1630 1630 1630 1630 1630 1630	Mn State Bar Assn Warrant #	451540	Total	237.00 259.00 237.00 162.00 259.00 237.00 294.00 237.00 237.00	MSBA Dues: O'Keefe 7/20-6/21 MSBA Dues: Kuester 7/20-6/21 MSBA Dues: Breza 7/20-6/21 MSBA Dues: Perkins 7/20-6/21 MSBA Dues: Schrader 7/20-6/21 MSBA Dues: Grove 7/20-6/21 MSBA Dues: Lee 7/20-6/21 MSBA Dues: Stein 7/20-6/21 MSBA Dues: Christianson7/20-6/21	01-091-000-0000-6245 01-091-000-0000-6245 01-091-000-0000-6245 01-091-000-0000-6245 01-091-000-0000-6245 01-091-000-0000-6245 01-091-000-0000-6245 01-091-000-0000-6245	230807 268987 297094 400363 296855 311108 61669 387049 16792	
14162	Nokomis Energy			3,026.75	Community Solar 4/2020	01-111-112-0000-6251	ZPVWGO20200531	N

9:31:05AM
Warrant Form **WFXX**Auditor's Warrants

Goodhue County WARRANT REGISTER

Auditor Warrants

06/26/2020

06/26/2020

Approved Pay Date



					Description		Account Number	Invoice #	<u>PO# Tx</u>
Vendor#	Vendor Name			<u>Amount</u>	OBO#	On-Behalf-of-N	<u>ame</u>	From Date	To Date
	Warrant #	451541	Total	3,026.75					
7240	Norton Psychologica	al Services		350.00	Psych Eval: Pahl 6/23/2	20	01-205-000-0000-6291		N
	Warrant #	451542	Total	350.00	•				• • • • • • • • • • • • • • • • • • • •
2064	Office Denet			6.00	Colored Depar 6/12/20		04 404 000 0000 6405	E00024466004	. 1
2004	Office Depot Warrant #	451543	Total	6.99 6.99	Colored Paper 6/12/20		01-101-000-0000-6405	509924166001	N
	vvarrant #	401040	Total	0.55					
11013	Office Of MN.IT Ser	vices		141.63	EOC Phone Lines 5/202	20	01-281-280-0000-6201	W20050471	N
	Warrant #	451544	Total	141.63					
12301	Orbis Partners Inc			600.00	MAYSI-2Software 7/20-	-7/21	01-255-000-0000-6270	US_2020_139	N
	Warrant #	451545	Total	600.00					• • •
2022	Red Wing Area Cha	mbor Of Comr	moreo	2.025.00	Chamber Bucks - 1-6/2	020	01-001-000-0000-6195	11125	N.I.
0920	Warrant #	451546	Total	2,025.00	Chamber Bucks - 1-0/2	020	01-001-000-0000-0193	11123	N
				_,,,					
70	Rice County Sheriff			70.00	Subpoena Svc: Robey	6/9/20	01-091-000-0000-6277	202000708	N
	Warrant #	451547	Total	70.00					
3315	Ryan Glass Inc			95.00	Windshield Lbr 1501		03-340-000-0000-6303	6924	N
3315				218.88	Windshield 1501		03-340-000-0000-6562	6924	N
	Warrant #	451548	Total	313.88					
2234	Snap-On Industrial			205.43	Torx Driver Set		03-340-000-0000-6569	ARV43956511	N
2234	·			34.87	Radiator Hose Set		03-340-000-0000-6569	ARV43956511	N
2234				62.70	Circuit Tester		03-340-000-0000-6569	ARV43956511	N
2234				105.14	Flex Ratchet		03-340-000-0000-6569	ARV43979697	N
	Warrant #	451549	Total	408.14					
5703	Tessco Incorporated	d		577.06	Rpr SH West Antenna 6	6/19/20	01-201-000-0000-6304	102841	N
	Warrant #	451550	Total	577.06					• • •
2469	Toshiba Financial S	onvices (L.A.)		244.85	Copier 5/2020		01-255-000-0000-6302	5010061625	N.I.
2469	TOSTIDA FINATICIAI S	eivices (L.A.)		7.60	Copies 3/2020		01-255-000-0000-6302	5010061625	N N
2469				244.85	Copier 6/2020		01-255-000-0000-6302	5010417964	N
2469				11.22	Copies 4/2020		01-255-000-0000-6302	5010417964	N
	Warrant #	451551	Total	508.52					
0033	Tri-State Business N	Aachines Inc		175.62	Copies 5/10-6/09/20		01-127-127-0000-6302	491812	N.I
9933	TH-Olate Dusiness It	nacillies lile		175.62			01-127-128-0000-6302	491812	N N
0000				., 0.02	- p. 55 5, . 0 0, 00, 20				IN

9:31:05AM
Warrant Form **WFXX**Auditor's Warrants

Goodhue County

INTEGRATED FINANCIAL SYSTEMS

WARRANT REGISTER
Auditor Warrants

Approved 06/26/2020 Pay Date 06/26/2020

Vendor #	Vendor Name Warrant #	451552	Total	Amount 351.24	Description OBO#	Account Number On-Behalf-of-Name	Invoice # From Date	PO# Tx To Date
1876	Van Paper Compan	y		96.87	Wypall Wipers	03-340-000-0000-6420	511143-00	N
1876				59.35	Liners	03-350-000-0000-6420	511143-00	N
	Warrant #	451553	Total	156.22				
1674	Wells Fargo Banks			2,888.06	Client Analysis 5/2020	01-001-000-0000-6375	20050145845	N
	Warrant #	451554	Total	2,888.06				
1903	West Payment Cent	er		141.92	Library Plan 5/5-6/4/20	01-091-000-0000-6452	842481954	N
	Warrant #	451555	Total	141.92				
14242	Wirth/Paul or Alissa			19.20	42.012.1201 Overpmt	81-850-000-0000-2102		N
	Warrant #	451556	Total	19.20				
73383	Xcel Energy			98.53	St Lts - S Bench	03-310-000-0000-6251	51-94709683	N
	Warrant #	451557	Total	98.53				
	Warrant Form	WFXX	Total	252,653.78	99 Tran	nsactions		

9:31:05AM
Warrant Form WFXX-ACH
Auditor's Warrants

Goodhue County



WARRANT REGISTER Auditor Warrants

Approved 06/26/2020 Pay Date 06/26/2020

					<u>Description</u>		Account Number	Invoice #	<u>PO # Tx</u>
Vendor #	Vendor Name			<u>Amount</u>	<u>OBO#</u>	On-Behalf-of-N	<u>ame</u>	From Date	To Date
6781	Benck/Andrea			35.00	Cell Phone 6/2020		01-031-000-0000-6202		N
	Warrant #	31074	Total	35.00					
13174	Bolin/Kelly			30.00	Internet 6/2020		01-041-000-0000-6209		N
	Warrant #	31075	Total	30.00					11
12700	Carlage/Hannah			30.00	Cell Phone 6/2020		04 063 000 0000 6303		.
13708	Carlson/Hannah			25.19	Internet 6/2020		01-063-000-0000-6202 01-063-000-0000-6209		N N
10700	Warrant #	31076	Total	55.19	micriot 0/2020		01 000 000 0000 0200		IN
6976	Carroll/Steve			189.76	Transp Mileage 6/2-6/1	8/20	01-121-140-0000-6220		N
	Warrant #	31077	Total	189.76	1 0				14
2270	Ekblad/Jeff			35.00	Cell Phone 6/2020		01-103-000-0000-6202		N.I.
2370	Warrant #	31078	Total	35.00	Cell I Horie 0/2020		01-103-000-0000-0202		N
	Ellingsberg/Rich			50.00	Per Diem: BOA Mtg 6/2	22/20	01-127-128-0000-6106		N
5827	Warrant #	31079	Total	44.85 94.85	BOA Mileage 6/22/20		01-127-128-0000-6331		N
	vvaiiaiit #	31079	i otai	34.03					
2719	Engberg/Michele			9.98	Reimb: Permit Supplies	s 6/6/20	01-127-127-0000-6405		N
	Warrant #	31080	Total	9.98					
13223	Ferguson/Janet			30.00	Cell Phone 6/2020		01-255-000-0000-6202		N
	Warrant #	31081	Total	30.00					
12563	Forum Communication	ons Co.		50.58	2019 Financials Pub 6/	17	01-041-000-0000-6242	CL01762693	N
12563				15.00	#6498217 HHW		61-399-192-0000-6241	Acct 254178	N
	Warrant #	31082	Total	65.58					
9305	Fox/Darwin			50.00	Per Diem: PAC Mtg 6/1	5/20	01-127-128-0000-6106		N
	Warrant #	31083	Total	50.00					
2688	Hendrickson/Kathy			22.35	Reimb: Postage 5/26		01-091-000-0000-6203		N
2688	,			24.75	Reimb: Postage 5/23		01-091-000-0000-6203		N
2688				7.75	Reimb: Postage 5/23		01-091-000-0000-6203		N
	Warrant #	31084	Total	54.85					
1427	Jaeger/Mark Alan			29.99	Cell Phone 6/2020		01-255-000-0000-6202		N
	Warrant #	31085	Total	29.99					
12612	Kelly/Dan			30.00	Cell Phone 6/2020		01-255-000-0000-6202		N
			Co	opyriaht 201	0_2010 Integrated F	inancial System	ne		

9:31:05AM Warrant Form **WFXX-ACH** Auditor's Warrants

Goodhue County WARRANT REGISTER

Auditor Warrants

Approved 06/26/2020 Pay Date 06/26/2020



Vendor #	Vendor Name Warrant#	31086	Total	<u>Amount</u> 30.00	Description OBO# C	Account Number On-Behalf-of-Name	Invoice # From Date	PO # Tx To Date
12152	Lance/Stacy L Warrant #	31087	Total	35.00 35.00	Cell Phone 6/2020	01-031-000-0000-6202		N
1721 1721 1721 1721 1721	Matthews/Tris			30.00 40.00 63.25 46.00 46.00	Cell Phone 6/2020 Internet 6/2020 Trng Mileage 6/20/20 Mileage: BCA 5/28/20 Mileage: BCA 6/11/20	01-201-000-0000-6202 01-201-000-0000-6209 01-201-000-0000-6331 01-201-000-0000-6331 01-201-000-0000-6331		N N N N
	Warrant #	31088	Total	225.25	, and the second			.,
892 892 892 892 892 892	MNCCC			45.00 45.00 45.00 45.00 45.00	2020 MnCCC Conf: M. O' 2020 MnCCC Conf: J. Sm 2020 MnCCC Conf: E. Bn 2020 MnCCC Conf: S. O'I 2020 MnCCC Conf: N. Ho 2020 MnCCC Conf: A. Ca	nith 01-063-000-0000-6357 eza 01-091-000-0000-6357 Keefe 01-091-000-0000-6357 orsman 01-091-000-0000-6357	2006038 2006038 2006039 2006039 2006039 2006039	N N N N N
	Warrant #	31089	Total	270.00				
8856	Ostlund/Emily Warrant #	31090	Total	40.00 40.00	Internet 6/2020	01-255-000-0000-6209		N
11875	Peters/Susan Warrant #	31091	Total	30.00 30.00	Cell Phone 6/2020	01-121-000-0000-6202		N
8464	Pettit/Sarah Warrant #	31092	Total	50.00 50.00	Per Diem: PAC Mtg 6/15/2	20 01-127-128-0000-6106		N
1727	Red Wing City-Finan Warrant #	ce 31093	Total	102.00 102.00	Evidence Rm Supplies 5/2	27/20 01-201-000-0000-6420	0045470	N
50750 50750	Rs Eden Warrant #	31094	Total	39.00 127.47 166.47	Drug Testing 4/30/20 Rapid Test Supplies 5/31/	01-255-000-0000-6285 /20 01-255-000-0000-6285	63717 63765	N N
11804	Smith/John Warrant #	31095	Total	30.00 30.00	Cell Phone 6/2020	01-063-000-0000-6202		N
14240	Steffen/Chad Warrant #	31096	Total	16.98 16.98	Reimb: Paper Towels 6/14	4/20 01-210-000-0000-6420		N

9:31:05AM Warrant Form **WFXX-ACH** Auditor's Warrants

Goodhue County

INTEGRATED FINANCIAL SYSTEMS

WARRANT REGISTER Auditor Warrants

Approved 06/26/2020 Pay Date 06/26/2020

	Vendor Name Summit Food Servi Warrant #	ce LLC 31097	Total	Amount 446.81 4,865.14 5,311.95	Description OBO# On-Beha Inmate laundry 5/23-5/28/20 Inmate Meals 5/23-5/29/20	Account Number If-of-Name 01-207-000-0000-6366 01-207-000-0000-6463	Invoice # From Date INV2000080514 INV2000080513	PO# Tx To Date N N
10976	Veolia North Ameri Warrant #	ca Inc 31098	Total	6,521.23 6,521.23	Paint Care Shipment 6/9/20	61-399-192-0000-6838	14470302	N
13881	Walker/Michelle Warrant #	31099	Total	40.00 40.00	Internet 6/2020	01-255-000-0000-6209		N
1894	Warren/Jeffrey Warrant #	31100	Total	9.29 9.29	Transport Meal 6/8/20	01-201-000-0000-6332		N
12016	Whitaker/Richard Warrant #	31101	Total	85.10 85.10	Transp Mileage 6/12/20	01-121-140-0000-6220		N
9563 9563	Wright/David			30.00 40.00	Cell Phone 6/2020 Internet 6/2020	01-063-000-0000-6202 01-063-000-0000-6209		N
9303	Warrant #	31102	Total	70.00	internet 0/2020	01-003-000-0000-0209		N
8000 8000	Wyld/Eddy Warrant #	31103	Total	30.00 40.00 70.00	Cell Phone 6/2020 Internet 6/2020	01-063-000-0000-6202 01-063-000-0000-6209		N N
	Warrant Form	WFXX-ACH	Total	13,783.47	48 Transactions			
		Final	Total	266,437.25	147 Transactions			

9:31:05AM Warrant Form **WFXX-ACH** Auditor's Warrants

Goodhue County WARRANT REGISTER

Auditor Warrants

Approved 06/26/2020 Pay Date 06/26/2020



WARRANT RUN INFORMATION		WARRANT <u>FORM</u>	STARTING WARRANT NO.	ENDING WARRANT NO.	DATE OF PAYMENT	DATE OF <u>APPROVAL</u>	PPE <u>COUNT</u>	AMOUNT	CT <u>COUNT</u>	X <u>AMOUNT</u>
41	252,653.78	WFXX	451517	451557	06/26/2020	06/26/2020				
30	13,783.47	WFXX-ACH	31074	31103	06/26/2020	06/26/2020	24	1,346.24	6	12,437.23
	266,437.25	TOTAL								

9:31:05AM Warrant Form **WFXX-ACH** Auditor's Warrants

Goodhue County

WARRANT REGISTER April Auditor Warrants Prince Prin

Approved 06/26/2020 Pay Date 06/26/2020



Page 10

RECAP BY FUND

<u>FUND</u>	<u>AMOUNT</u>	<u>NAME</u>	ACH AMOUNT	NON-ACH AMOUNT
1	82,996.83	County General Revenue	7,247.24	75,749.59
3	176,870.03	County Road and Bridge	-	176,870.03
61	6,536.23	Waste Management Facilities	6,536.23	-
81	34.16	Settlement Fund	-	34.16
	266,437.25	TOTAL	13,783.47 TOTAL ACH	252,653.78 TOTAL NON-ACH

ndahlstrom 06/26/2020

3:24:46PM

Goodhue County WARRANT REGISTER

60,216.99 St Share-Deed Tax 6/2020 (Est)

61,099.64 St Share-Mtg Tax 6/2020 (Est)



Page 1

<u>PO#</u>

0

To Date

Manual Warrants

Warr # Vendor # Vendor Name 11959

3796 Department Of Revenue

Warrant # 11959

Total

Description OBO# Amount

121,316.63 Date 6/26/2020

On-Behalf-of-Name

Account Number

72-850-000-0000-2310

72-850-000-0000-2311

Invoice #

From Date

Final Total...

121,316.63

Transactions

ndahlstrom 06/26/2020

3:24:46PM

Goodhue County



Page 2

Warr # Vendor #

RECAP BY FUND

FUND 72 **AMOUNT**

121,316.63

121,316.63 TOTAL

NAME

Other Agency Funds