

BOARD OF COMMISSIONERS AGENDA

COUNTY BOARD ROOM
GOVERNMENT CENTER, RED WING

APRIL 5, 2022 9:00 A.M.

VIRTUAL MEETING NOTICE

Due to concerns surrounding the spread of COVID-19, it has been determined that inperson meetings or meetings conducted under Minn. Stat. 13D.02 a are not practical or prudent. Therefore, meetings that are governed by the Open Meeting Law will temporarily be conducted by telephone or other electronic means pursuant to Minn. Stat. 13D.021."

"The Goodhue County Board of Commissioners will be conducting a county board meeting pursuant to this section on April 5, 2022 at 9:00 a.m. in the County Board Room. The County Administrator and/or County Attorney will be present at the meeting location. All County Commissioners attending will appear by telephone or other electronic means. The public may monitor the meeting from a remote site by logging into https://global.gotomeeting.com/join/558824701 or calling 1 877 309 2073 OR 1 571 317 3129 any time during the meeting." Access Code: 558-824-701

Pledge of Allegiance

Disclosures of Interest

Review and approve the previous board meeting minutes.

Documents:

March 15.pdf

Review and approve the previous emergency board meeting minutes.

Documents:

March 23.pdf

Consent Agenda

1. Approve the 2021 Annual Feedlot Report.

Documents:

2021 Feedlot Annual Report.pdf

2. Approve the Application to Conduct Off-Site Gambling for Frontenac Sportsman's Club at the Florence Township Community Center on May 22, 2022.

Documents:

Frontenac Gambling Permit.pdf

3. Approve Tuition Reimbursement for Kristina Streich, HHS (Spring 2022).

Documents:

Tuition Reimbursement Request - Streich.pdf

4. Approve HHS Building Lease Agreement.

Documents:

HHS Building Lease Agreement.pdf

Approve the grant application submission for the Sheriff Mobile & Communications Vehicle.

Documents:

Mobile Command and Communications Vehicle Application Request.pdf

6. Approve Sale of Obsolete Public Works Items.

Documents:

Public Surplus Auction Items.pdf

Finance Director's Report

1. Public Hearing: Commissioner Redistricting

Documents:

2022-4-5 Redistricting Presentation, Memo, Exhibit.pdf

Land Use Management Director's Report

1. CONSIDER: "Gesme Second Addition" Preliminary and Final Plat Review Request submitted by David Rapp (Authorized Agent/Surveyor) on behalf of Keith and Roger Gesme (Owners) for Preliminary and Final Plat review of the proposed Gesme Second Addition Plat comprising approximately 547.5-acres. Parcels 28.006.0100, 28.006.2000, 28.005.0900, 28.125.0010, 28.005.1000, 28.005.1400, 28.008.0400, and 28.008.0500. 28170 HWY 20 BLVD Cannon Falls, MN 55009. Part of the E ½ of Section 06 and Part of the W ½ of Section 05 and Part of the NW ¼ of Section 08 all in Township 112 Range 17 Cannon

Falls Township. A-3 Zoned District.

Documents:

CBPacket Gesme.pdf

CONSIDER: CUP Request to Establish an Animal Unit Feedlot Greater than 500
 Animal Units Outside of a Farmyard and a Liquid Manure Storage Basin
 Exceeding 500,000 Gallons

Request for CUP, submitted by Kent Billman (Applicant) on behalf of Billman Farms LLC (Owners), to establish a hog finishing Feedlot for up to 2,400 head (720 Animal Units) outside of a Farmyard and construction of an animal waste storage pit exceeding 500,000 gallons. Parcel 40.015.0400. TBD 150th AVE Pine Island, MN 55963. Part of the NW ¼ of the NW ¼ of Section 15 TWP 109 Range 16 in Roscoe Township. A-1 Zoned District.

Documents:

CBPacket_Billman.pdf

3. CONSIDER: IUP Request for a Utility-Scale Solar Energy System (SES) Request submitted by Sturgeon Garden LLC (Brendan Dillon, Applicant) and Seth & Lisa Thomforde (Owners) for a Utility-Scale Photovoltaic Ground 1-Megawatt Solar Energy System (SES) occupying approximately 8.0-acres. Parcel 33.026.0600. TBD 230th AVE Goodhue, MN 55027. The S ½ of the SE ¼ of Section 26 TWP 111 Range 15 in Goodhue Township. A-1 Zoned District.

Documents:

CBPacket_SturgeonGarden.pdf

Human Resource Director's Report

1. Compensation Study - Recycling Center Operators.

Documents:

Recycling Center Operators.pdf

Public Works Director's Report

1. Public Works Super Truck.

Documents:

Public Works Super Truck.pdf

County Attorney's Report

1. Sexual Assault Awareness Month

Documents:

SAAM Proclamation 2022.pdf

For Your Information

1. Monthly Finance Reports

Documents:

Capital Plan 2-2022.pdf Debt Services 2-2022.pdf Ditch Fund 02-2022.pdf Fund Balance 2-2022.pdf

2. 2023 Budget Calendar

Documents:

2023 Budget Calendar.pdf

3. Project Status Report.

Documents:

Project Status Report 5 Apr 22.pdf

New and Old Business

County Board Committee Reports

Review & Approve County Claims

Documents:

County Claims 4-5-22.pdf

adjourn

10:30 A.M. **Closed Session County Board Meeting** Employee Contract Union Negotiations

The Goodhue County Board of Commissioners met on Tuesday, March 15, 2022, at 9:00 a.m. by virtual meeting with the County Administrator appearing from the Goodhue County Boardroom, Government Center, Red Wing, MN, with Commissioners Anderson, Majerus, Greseth and Flanders all present and appearing by virtual meeting. C/Drotos was absent.

C/Majerus noted that C/Drotos would be absent from today's meeting and asked for any disclosure of interest. There were none.

- Moved by C/Anderson, seconded by C/Majerus, and carried to approve the March 1, 2021 County Board meeting minutes.
- Moved by C/Flanders, seconded by C/Anderson, and carried to approve the March 15, 2022 County Board Agenda.
- Moved by C/Anderson, seconded by C/Majerus, and carried to approve the following Consent Agenda:
 - 1. Approve Award of 2022 Aggregate Surfacing Contract.
 - 2. Approve Award of 2022 Seal Coat Contract.
 - 3. Approve Progressive Rail Agreements for Crossing Improvements.
 - 4. Approve Tuition Reimbursement for Jennifer Ziemer, Public Works.
 - 5. Approve LELS #91 Contract.

LAND USE MANAGEMENT DIRECTOR'S REPORT

PUBLIC HEARING: Cannon Falls Veteran's Memorial Park (Jim Boo, Applicant). The request was for a map amendment to rezone parcel 28.031.1801 from A-2 (General Agriculture District) to CR (Commercial Recreational District). The second request was for a Conditional Use Permit (CUP) to establish a Veteran's Memorial Park with banquet facility/event space and nature trails. The map rezone required a public hearing.

The Planning Advisory Commission recommended board approval.

Moved by C/Greseth, seconded by C/Anderson, and carried to approve to open the public hearing.

Robert Kick, Cannon Falls, was a neighbor in the area and not in favor of the issue. Jim Boo spoke on behalf of the group working to establish a Veteran's Memorial Park and responded to Mr. Kick's concerns.

C/Majerus asked three times for further comments. There were no other comments.

- Moved by C/Anderson, seconded by C/Majerus, and carried to approve to close the public hearing.
- Moved by C/Anderson, seconded by C/Flanders, and carried (3-1-0) with C/Majerus dissenting to approve the Planning Advisory Commission recommendation and adopt the staff report into the record; adopt the findings of fact; accept the application, testimony, exhibits, and other evidence presented into the record; and APPROVE the map amendment request from Jim Boo, Applicant and James Edlund, Owner to rezone parcel 28.031.1801 from A-2 (General Agriculture District) to CR (Commercial Recreational District)
- Moved by C/Anderson, seconded by C/Greseth, and carried (3-1-0) with C/Majerus dissenting to approve the Planning Advisory Commission recommendation and adopt the staff report into the record; adopt the findings of fact; accept the application, testimony, exhibits, and other evidence presented into the record; and APPROVE the request from Jim Boo, Applicant and James Edlund, Owner for a Conditional Use Permit (CUP) to establish a Veterans Memorial Park with banquet facility/event space and nature trails. The proposal includes provisions for memorials, banquet facility and restaurant space, and various public park spaces. Subject to the following conditions:
 - 1. Activities shall be conducted according to submitted plans, specifications, and narrative unless modified by a condition of this CUP;
 - 2. Hours of operation for the memorial and park area shall be year-round, 7-days per week from 9 a.m. to 9 p.m.;
 - 3. Hours of operation for the restaurant and banquet facility shall be year-round, 7-days per week from

7:00 AM to 10:00 PM;

- 4. Special events shall end no later than 12:00 AM (midnight);
- 5. On-street parking and loading/off-loading shall be prohibited;
- 6. The Goodhue County Zoning Administrator and Sheriff's Office shall be notified no less than 30-days prior to any publicized events with over 500 people;
- 7. Notification of events with over 500 people shall include the dates and times of the event, the purpose of the event, provisions for noise control, traffic control measures, provisions for additional septic/wastewater facilities, and a list of food concessioners for the events;
- 8. Events with over 500 people shall have on-site security and medical services. Evidence of these services shall be provided to the Zoning Administrator no less than 30-days prior to the event;
- 9. Applicant shall obtain Building Permit approvals for proposed structures from the Goodhue County Building Permits Department prior to beginning construction;
- 10. Applicant shall obtain all appropriate well and septic system permits from the Goodhue County Environmental Health Department and Minnesota Pollution Control Agency prior to establishing the use;
- 11. Compliance with Goodhue County Zoning Ordinance including Article 30 CR, Commercial Recreational District;
- 12. Compliance with all necessary State and Federal registrations, permits, licensing, and regulations; and
- 13. Applicant shall work with the Goodhue Soil and Water Conservation District regarding proposed grading and erosion control measures prior to beginning work.
- 14. Property boundaries shall be clearly marked by fences on three sides of the parcel (except the entrance).

PUBLIC HEARING: Request for Map Amendment (Rezone - Kehren). The request was for a map amendment, submitted by Larry Kehren (Buyer) and William Holst (Owner), to rezone 24,440 square feet from A-3 (Urban Fringe District) to R-1 (Suburban Residence District). Parcel 32.200.0220. 33587 Lakeview Drive Lake City, MN 55041. Part of the NE ½ of the NW ½ of Section 31 TWP 112 Range 12 in Florence Township.

The Planning Advisory Commission recommended board approval.

Moved by C/Greseth, seconded by C/Flanders, and carried to approve to open the public hearing.

C/Majerus asked three times for public comment. There was none.

- Moved by C/Anderson, seconded by C/Majerus, and carried to approve to close the public hearing.
- Moved by C/Anderson, seconded by C/Majerus, and carried to approve the Planning Advisory Commission recommendation and adopt the staff report into the record; adopt the findings of fact; accept the application, testimony, exhibits, and other evidence presented into the record; and APPROVE the map amendment request from Larry Kehren (buyer) and William Holst (owner) to rezone 24,440 square feet of parcel 32.200.0220 (shown as Parcel B on the official survey) from A-3 (Urban Fringe District) to R-1 (Suburban Residence District).

PUBLIC HEARING: Request for Map Amendment (Rezone - Pine Island). The request was for a map amendment, submitted by Pine Island Township, to rezone all parcels within Section 34 from A-1 (Agricultural Protection) to A-2 (General Agriculture).

The Planning Advisory Commission recommended board approval.

Moved by C/Anderson, seconded by C/Flanders, and carried to approve to open the public hearing.

Richard Miller from Pine Island commented on behalf of the Pine Island Township and was available for questions.

John Navratil questioned if the properties in yellow on the map would remain zoned A3. Staff confirmed that they would remain A3.

C/Majerus asked three times for public comment. There was none.

- Moved by C/Greseth, seconded by C/Flanders, and carried to approve to close the public hearing.
- Moved by C/Greseth, seconded by C/Flanders, and carried to approve the Planning Advisory Commission recommendation and adopt the staff report into the record; adopt the findings of fact; accept the application, testimony, exhibits, and other evidence presented into the record; and APPROVE the map amendment request from Pine Island Township to rezone Section 34 from A-1 (Agriculture Protection) to A-2 (General Agriculture District)

HUMAN RESOURCE DIRECTOR'S REPORT

March 15, 2022 Personnel Committee Report. The Personnel Committee met prior to the board meeting with the following items on the agenda:

Change To IT Network Security Analyst Position. The Personnel Committee recommended the board approve changing the IT Network Security Analyst Position from a shared position with the City of Red Wing and Red Wing School District, to a full-time County position and post the job internally only, with the caveat that prior to backfilling any positions staff report back to the board on funding options.

Moved by C/Anderson, seconded by C/Majerus, and carried to approve changing the IT Network Security Analyst Position from a shared position with the City of Red Wing and Red Wing School District, to a full-time County position and that the job be posted internally only, with the ability to hire above step two. Any backfilling of positions this would cause would be need to be brought back to the board with funding options.

Request To Advertise For Assistant County Engineer. The Personnel Committee recommended the board approve advertising for an Assistant County Engineer/Deputy Director in place of the Project Engineer Position currently available.

Moved by C/Flanders, seconded by C/Majerus, and carried to approve advertising to hire an Assistant County Engineer/Deputy Director in place of the Project Engineer Position currently available, with the position coming back to the board prior to any offers being made to discuss timing and overlap with the County Engineer still being on staff.

Legal Intern. The Personnel Committee recommended approval to hire a legal intern in the County Attorney's Office.

Moved by C/Anderson, seconded by C/Majerus, and carried to approve advertising to hire a legal intern in the County Attorney's Office.

FINANCE DIRECTOR'S REPORT

ARPA Program and Budget. Finance Controller, Lucas Dahling, reviewed the ARPA Program and Budget and recommended the board approve the updated budget as presented.

Moved by C/Anderson, seconded by C/Majerus, and carried to approve the ARPA Program and budget as presented.

PUBLIC WORKS DIRECTOR'S REPORT

Changes to TH 52 Access. County Engineer, Greg Isakson, reviewed the proposed changes to TH52 Access as presented by MnDot. This was for information only.

COUNTY ADMINISTRATOR'S REPORT

2022 County Board Meeting Times/Locations. Staff recommended the board approve amending the regularly scheduled virtual meetings beginning in May to in person meetings the first and third Tuesday of each month at 9:00 a.m. in the County Board Room, Government Center, Red Wing with the exception the following exceptions:

May 3 - Kenyon City Hall July 1- Cannon Valley Fair

August 11- Goodhue County Fair at 10:00 a.m.

The second board meeting in July and August will be on an as-needed basis. The Goodhue County emergency declaration will be lifted consistent with the federal government guidelines.

Moved by C/Anderson, seconded by C/Flanders, and carried to approve amending the regularly scheduled virtual meetings beginning in May to in person meetings the first and third Tuesday of each month at 9:00 a.m. in the County Board Room, Government Center, Red Wing with the exception the following exceptions:

May 3 - Kenyon City Hall July 1- Cannon Valley Fair August 11- Goodhue County Fair at 10:00 a.m.

The second board meeting in July and August will be on an as-needed basis.

COMMITTEE REPORTS:

COMMITTEE	REI ORIS.	
C/Drotos	•	
C/Greseth	•	
C/Anderson	•	
C/Majerus	•	
C/Flanders	•	
Administrator Arneson	•	

Review and Approve the County Claims

Moved by C/Anderson, seconded by C/Greseth, and carried to approve to pay the County claims in the amount of 01-General Revenue \$433,764.88, 03-Public Works \$84,003.39, 11- Human Service Fund \$134,181.27, 12- GC Family Services Collaborative \$00, 15- County Ditch 1 \$4,882.25, 21-ISTS \$00, 25-EDA \$46.00, 30-Capital Improvement \$00, 31-Capital Equipment \$00, 34-Capital Equipment \$119,224.34, 35-Debt Services \$00, 40-County Ditch \$00, 61-Waste Management \$17,773.21, 62-Recycling Center \$00, 63-HHW \$00, 72-Other Agency Funds \$740.00, 81-Settlement \$278.57, in the total amount of \$794,893.91.

Adjourn

20	Moved by C/Flanders, second	onded by C/Greseth, an	d carried to approve to	adjourn the March 1	5, 2022, 0	County
	Board Meeting.					

SCOTT O. ARNESON
COUNTY ADMINISTRATOR

JASON MAJERUS, CHAIRMAN BOARD OF COUNTY COMMISSIONERS

MINUTE

- 1. Approved the March 1, 2022 County Board Meeting Minutes. (Motion carried 4-0)
- 2. Approved the March 15, 2022 County Board Meeting Agenda. (Motion carried 4-0)
- 3. Approved the consent agenda. (Motion carried 4-0)
- 4. Approved to open the public hearing. (Motion carried 4-0)
- 5. Approved to close the public hearing. (Motion carried 4-0)
- 6. Approved the map amendment rezone for Cannon Falls Veteran's Memorial Park. (Motion carried 3-1-0)
- 7. Approved the Conditional Use Permit amendment for Veteran's Memorial Park & Banquet Facility. (Motion carried 3-1-0)
- 8. Approved to open the public hearing. (Motion carried 4-0)
- 9. Approved to close the public hearing. (Motion carried 4-0)
- 10. Approved the map amendment rezone for Larry Kehren and William Holst, Florence Township. (Motion carried 4-0)
- 11. Approved to open the public hearing. (Motion carried 4-0)
- 12. Approved to close the public hearing. (Motion carried 4-0)
- 13. Approved the map amendment rezone for Pine Island Township. (Motion carried 4-0)
- 14. Approved to change the IT Network Security Analyst Position to a full-time County position. (Motion carried 4-0)
- 15. Approved to advertise for a Assistant County Engineer/Deputy Director. (Motion carried 4-0)
- 16. Approved to hire a legal intern in the County Attorney's Office. (Motion carried 4-0)
- 17. Approved the proposed ARPA Program and Budget. (Motion carried 4-0)
- 18. Approved the updated county board meeting time and locations. (Motion carried 4-0)
- 19. Approved the county claims. (Motion carried 4-0)
- 20. Approved to adjourn the March 15, 2022 County Board Meeting. (Motion carried 4-0)



The Goodhue County Board of Commissioners met in an emergency county board meeting on Tuesday, March 23, 2022, at 9:00 a.m. by virtual meeting with the County Administrator appearing from the Goodhue County Boardroom, Government Center, Red Wing, MN, with Commissioners Anderson, Greseth, Drotos, and Flanders all present and appearing by virtual meeting. C/Majerus was absent.

PUBLIC WORKS DIRECTOR'S REPORT

Emergency Repair of Bridge #L0463. County Engineer, Greg Isakson, addressed the board on the emergency repair of Bridge L0463. It is requested that the County Board declare an emergency situation for the repair of Bridge L0463, authorize temporary emergency work to Bridge L0463, and allow Public Works to order the pipe and aprons for a replacement bridge.

Moved by C/Drotos, seconded by C/Greseth, and carried to approve recommendation C in the staff report and declare an emergency situation to repair bridge #L0463 as soon as possible and, under the authority granted in MS 375.22, authorize Public Works to hire a contractor to complete the temporary emergency repair and to order the pipe and aprons from Forterra based on their low quote of \$280,240.00

Adjourn

2	Moved by C/Anderson, seconded by C	/Drotos, and carried to	approve to adjourn the	he March 23, 2022,
	Emergency County Board Meeting.			

SCOTT O. ARNESON
COUNTY ADMINISTRATOR

JASON MAJERUS, CHAIRMAN
BOARD OF COUNTY COMMISSIONERS

MINUTE

- 1. Approved to declare an emergency situation to repair bridge #L0463. (Motion carried 4-0)
- 2. Approved to adjourn the March 23, 2022 County Board Meeting. (Motion carried 4-0)



104 East 3rd Ave PO Box 335 Goodhue, MN 55027 651-923-5286 Ext. 4

www.goodhueswcd.org

March 17, 2022

To: Andrea Benck
Goodhue County Administration

Cover Memo

The Goodhue County Feedlot Compliance Coordinator Kelsey Petit requests to be on the agenda of the next available County Board meeting.

The Feedlot Compliance Coordinator will be discussing the 2021 County Feedlot Officer Annual Report. This annual report is a requirement for all counties who are delegated. The report fields are used to report feedlot program work that was completed in 2021 and to determine performance credits based on a scoring system. The scoring system was agreed on between the Minnesota Pollution Control Agency and the Minnesota Association of County Feedlot Officers Board. The 2021 report is an excel form that records activities performed by the county during the 2021 calendar year.

The feedlot compliance coordinator has attached the 2021 County Feedlot Officer (CFO) Annual report, the Goodhue County 2021 Feedlot Financial report and a follow-up letter from the Minnesota Pollution Control Agency of the 2021 Annual Report Year-End Review. There needs to be a signature from a County Board Commissioner and 2021 Goodhue County CFO Annual report and the Feedlot Financial report must be posted on the Goodhue County website by July 1, 2022.

Thank you, Kelsey Petit Goodhue County Feedlot Compliance Coordinator Goodhue SWCD

2021 County Feedlot Officer (CFO) Annual Report (Data for the Period: January 1, 2021 - December 31, 2021)

	(Data for the Feri	ou. January 1, 2021 - December 31, 2021)	Neviseu Julie 2021
County:	Goodhue	Contact Person: Kelsey Petit	
Phone:	651-923-5286 Ext.111	E-Mail Address: kpetit@goodhueswcd.org	5
Signature:	(Signature of County Boa	rd Commissioner)	(Date)

	ta must be entered in accordance with the Annual CFO Report Guidance with the Annual CFO Report Guidance where identified, this report only addresses non-CAFO/NPDES/S			d by 7020	to be reais	tered.		
	FING LEVEL							
1	FTEs - (Full Time Equivalents) supplied by the CFO(s):						1	
2	FTEs supplied by other county staff, including administrative and support staff assigned to the feedlot program:							
3	FTEs supplied through contract with other local government units:				- 1 - 0 -		0	
4	Total Number of FTE positions that supported county program:						1.1	
REGI	STRATION (Report your current numbers - base grant numbers are displ	aved fo	or reference	2)		Base	Current	
5	Feedlots in shoreland with 10 - 49 AU:	- , , -	.,	· /		35	26	
6	Feedlots with 50 - 299 AU:					421	352	
7	Non-CAFO/NPDES/SDS ≥ 300 AU:					72	75	
8	CAFOs without NPDES or SDS permits 300-999 AU ("Gap Sites")					1	3	
9	Feedlots with NPDES or SDS permits:					25	19	
10	Total - Feedlots required to be registered:					554	475	
11	Total - Feedlots Eligible for Funding (FROM AGENCY BASE GRANT AWA	ARD NU	JMBER)				496	
Feed	lot Sites Inspected Minimum number of FEEDLOT SITE	<u>S</u> requi	ired to regi	ster that m	ust be inspe	ected (7%):	35	
12	Number of FEEDLOT SITES that received a compliance, construction, de-	sktop N	N&P, or in-f	ield land ap	p inspection	n	37	
	(count in-field land app inspections as 1/2 of an inspection)						37	
INSP	ECTION REPORTING							
	Types of Inspections (at sites required to be registered) 10 - 49 AU 50 - 299 AU 300 or n							
	nly count first instance of each type of inspection per feedlot (in shoreland) (except where noted) (Non-CAFO/N							
13								
	13.1) How many included the optional P review)	
14	Construction inspections		0	(2	
	14.1) How many received a 2nd construction inspection		0	(2	2	
15	Desktop N&P records inspection (P review as part of a compliance inspection should be reported in 13.1)			0	100+ AU & in DWSMA	(0	
16	In-field land application inspection		0	((0	
17	Complaint initiated inspections (any non-CAFO/NPDES/SDS)		0	(0	
18	Routine or follow-up stockpile only inspection		0	(0	
_	r Inspection Related Info		-					
19	CAFO/NPDES/SDS sites inspected at the MPCA's request						0	
20	Number of feedlots inspected within shoreland or a DWSMA.						4	
21	Number of feedlots inspected within the County's priority areas as design	nated	in the worl	k nlan			31	
22	Number of sites inspected found to be non-compliant with water quality						0	
	Number of sites inspected with 100+ AU found to be non-compliant with						7	
INSP	ECTION Performance Credits (Summarized from entries above)		u, o	Not PC	PC		,	
	: Inspections assumed to satisfy the 7% minimum are not PC eligible		Total	eligible	eligible	PC	PC Total	
24	Compliance inspections min. # of compliance inspections:	18	36	35	1	1.5	1.5	
25	Construction inspections	10	2	0	2	1	2	
26							0	
27							0	
28	Compliance inspections that include optional P review		J	.	0	0.5	0	
29	Number of facilities that received 2 or more construction inspections.				2	0.5	1	
30	CAFO/NPDES/SDS sites inspected at the MPCA's request				0	0.5	0	
31	CAPO/NPDES/SDS sites inspected at the MPCA's request Complaint initiated inspections (any non-CAFO/NPDES/SDS) (only count	1 nor	foodlot):		0	0.5	0	
32			reeulot):					
32	2 Routine or follow-up stockpile only inspection. (only count 1 per feedlot) 0 0.25						0	

Additional Performance Credit Calculations and Supplemental Information

Describe below the progress made in meeting your program year work plan inspection goals.	You must provide quantitative
results for each compliance inspection and land application goal listed in your work plan.	

For Goodhue County's inspection goals the main strategies were to conduct inspections at existing sites that have submitted permit applications proposing construction or expansion to ensure the appropriate permit is issued. Also conduct inspections at high risk/priority sites that have never been inspected that are within shoreland, open lot area(s) without runoff controls, Drinking Water Supply Management Area (DWSMA) and conduct inspections at sites that are required to be registered that have never been inspected.

PERN	MITTING	Number	PC	PC Total
33	30-day construction or expansion notifications received:	4		
34	Interim Permits Issued or Modified:	1	2	2
35	Construction Short-Form Permits Issued or Modified at Sites ≥ 300 AU:	1	1	1
36	Public meetings held for construction or expansion to ≥ 500 AU:	2		
ENVI	RONMENTAL REVIEW (EAW)	Number	PC	PC Total
37	EAW petitions received:	0		
38	EAWs prepared by county:	0	4	0
EME	RGENCY RESPONSE	Number	PC	PC Total
39	Events where emergency response was conducted: (on-site visit)	1	2	2
ENFC	PRCEMENT ACTIONS	Number	PC	PC Total
40	Letters of Warning (LOW) issued:	0		
41	Notices of Violation (NOV) issued:	0		
42	Court actions commenced:	0		
FEED	LOT SITE SCHEDULED COMPLIANCE (Achieved in current reporting year)	Number	PC	PC Total
43	Feedlots where a partial environmental upgrade was achieved:	0		
44	Feedlots where a complete environmental upgrade was achieved:	0	6	0
LAND	APPLICATION SCHEDULED COMPLIANCE (Achieved in current reporting year)	Number	PC	PC Total
45	Feedlots 100+ AU where N records requirements were returned to compliance:	3		
46	Feedlots 300+ AU (or 100+ DWSMA) where N&P requirements were returned to compliance:	0		
47	Feedlots 100+ AU where in-field inspection non-compliance was resolved:	0		

OWN	IER ASSIST	ANCE AND OUTREACH			Number	PC	PC Total	
48	Sites visited	d to provide assistance			0			
49	Workshops	/trainings hosted/sponsored by the	CFO:		0	2	0	
	49.1) Tot	al number of feedlot owners attendi		0				
50	CFO preser	tations at informational or produce	group events: (per event)		0	1	0	
51	Number of	mailings to feedlot owners:			1			
52	Feedlot art	icles placed in newspapers:			0			
Desc	ribe your w	orkshops, trainings, newsletters,	mailings, articles, or other assistance a	nd outrea	ch activitie	s.		
Date		Description						
		Feedlot Re-registration letter -maili	ng					
CFO T	TRAINING A	AND MENTORING			Number	PC	PC Total	
53	CFO - traini	ng CEUs: (Enter total training hours	earned - list events below)		30.75			
54	Hours men	toring New CFOs (describe on a separate	sheet):		0	0.25	0	
List t	he training	events attended.						
Date		Description					Hours	
1/20/	2021	CFO Webex- Tempo screens, Q & A					0:32	
3/10/	2021	Webex on permit app checklist, NP	DES Policies				1:02	
25-M	ar	MACFO mini-conference MPCA upd	ates/attnys				2	
15-Ap	r	Webex on online reg. emails					1:27	
April,	May	Regional Meetings					2	
7/21/	2021	CFO Webex on funding sources					1:27	
		MPCA Online Manure mgnt				15 CEU		
9/15/	2021	CFO Webex Demo MPCA Online Pe	rmitting				1:18	
9/29/	2021	CFO Owatonna Regional meeting					2	
10/20)/2021	CFO Webex- MPCA Enforcement po	licy, discussion				1:30	
11/16	5/2021	CFO Webex- Year End updates, Tab	leau report				:56	
12/14	/2021	CFO Webex- updated, annual traini	ng				1:34	
OTHE	R PROGRA	M ACTIVITIES			Number	PC	PC Total	
55	Feedlots w	here a MinnFARM was conducted (li	st sites below):		1	1	1	
56	Notification	ns received claiming air quality exem	ptions:		14			
57	Meetings w	vith other local government and prod	ducer groups:		0			
58	Feedlot ord	linance revisions likely, in progress, o	or completed? Yes V No		If Yes descr	ibe below		
	MinnF	ARM completed by CFO	Describe other county program activi	ties not ide	entified els	ewhere.		
regist		Site Name	Updated the Goodhue SWCD Facebook p				site with	
049-7	73442	Klingsporn Farms: Main Dairy	any new feedlot updates or upcoming ev	ents. Alway	s have man	ure kits and	Disease	
			prevention boards available at the office.	Record pa	pers, phamp	olets etc. av	vilable at	
			the office. Do free manure calibrations. <i>i</i>	Assist produ	icers on the	ir manure r	nangement	
			panners. Assist with small feedlot fixes in	the county	with 319 F	eedlot Grar	nt money.	
TEMI	PO DATA E	NTRY - completed by MPCA staff	via TEMPO review	Max Eli	gible PC	PC E	arned	
59							3	
60	All four ins	pection files have ALL documentatio	n uploaded to TEMPO		3		3	
61	Both permi	t files have ALL documentation uplo	aded to TEMPO		6		6	
TO	TAL PER	FORMANCE CREDITS					22.50	
. •								



Mankato Office | 12 Civic Center Plaza | Suite 2165 | Mankato, MN 56001-8704 | 507-389-5977 800-657-3864 | Use your preferred relay service | info.pca@state.mn.us | Equal Opportunity Employer

March 17, 2022

VIA EMAIL

Kelsey Petit (kpetit@goodhueswcd.org) 104 East 3rd Ave Goodhue, MN 55027

RE: 2021 Goodhue County Feedlot Program Year-End Review

Dear Kelsey Petit:

On March 16, 2022, the Minnesota Pollution Control Agency (MPCA) completed a year-end review of the Goodhue County (County) delegated feedlot program for the period of January 1, 2021, through December 31, 2021. Review of the County's 2020 - 2021 Delegation Agreement and Work Plan was part of the year-end review process. Based upon the review, the MPCA has determined that the County satisfactorily met 17.5 out of an applicable 19 or 92.2 percent of non-inspection minimum program requirements (MPRs). The County also satisfactorily conducted 37 inspections of the 496 feedlots required to be registered for an inspection rate of 7.46 percent.

The MPCA commends the County for its work in 2021. If you have any questions regarding the review please do not hesitate to contact me at 507-458-3462 or mark.p.gernes@state.mn.us.

Sincerely,

Mark Gernes

This document has been electronically signed.

Mark P. Gernes Environmental Specialist Watershed Division

MPG:mt

Attachment: Goodhue 2021 Year-End Review Worksheet

cc: Michelle Oie, MPCA (w/attachment)
Nick Timmerman, MPCA (w/attachment)

	CY2021 MPCA	County Feedlot Fi	nancial Report				
		w all county expenditures beyon					
Revised 12/13/21							
County	Goodhue						
County Feedlot Officer	Kelsey Petit	651-923-5286 Ext.111					
	NAME	PHONE					
	Budgeted	Spent	Balance Remaining				
2020 funds leftover			0				
2021 Grant Award Amount	\$ 54,902.00	\$ 54,902.00	0				
2021 Required Match Amount	\$ 38,152.00		0				
TOTAL	\$ 93,054.00	\$ 93,054.00	0				
PC NUMBER earned (per MPCA) in 2021							
for 2020 work	40.5						
2020 work	\$ 8,100.00						
Activity	Spent						
Complaint Response	\$ 1,882.92						
Inspections & Compliance	\$ 28,243.85						
Owner Assistance	\$ 9,414.62						
Permitting	\$ 14,121.93						
Registration/Inventories	\$ 28,243.85						
Training/Conferences	\$ 2,824.39						
Administration	\$ 9,414.62						
Other-Cost-share feedlot fixes							
MACFO Membership	\$ 125.00						
County Feedlot Fees	\$ 35,425.00						
County Planning & Zoning time as match	\$ 11,131.34						
Choose either "overhead lump sum" or							
" overhead broken down" below. If							
Overhead is figured into CFO's salary							
which is in turn figured into program							
activity costs above, state that here ->	Example: Overhead is						
and do not enter Overhead costs.	figured into salary. Program activities include overhead.						
Overhead Lump Sum (If you do not							
break down overhead expenses but track							
them in a lump some or in addition to							
salary, enter that amount.)							
	Spent						
Overhead Byelson David /If you have							
Overhead Broken Down (If you break down overhead expenses please enter							
amount spent for each.)	Spent						
Office (lease, utilities, furniture,							
insurance, etc.)							
Vehicle (lease, fuel, mtnc., etc.)							
Supplies (computer, internet, phone,							
copier, fax, paper, postage, etc.) Other (explain)							
Reasearch fees							
TOTAL	\$140,827.52	l Total amount spent in I	। <mark>2021 for Goodhue Cour</mark>	ty Feedlot Program			
	 1		Construction 2	- fix-1			
Employee Name	FTE	Grant Salary Expense (includes insurance/ben	letits)			
Kelsey Petit	0.1						
Delane Krier	0.1	\$9,447.94					
TOTAL	1.1	\$ 103,466.44					
FTE = Full Time Equivalent; the percentage of employee's	l						
FIE = Full Time Equivalent; the percentage of employee's	ume dedicated to the feedlot p	orogram in 2019.					

ORGANIZATION INFORMATION							
Organization Name: Frontenac Sportsman Club License Number: 03000							
Address: Box 84 City: FRontenac , MN Zip: 55026							
Chief Executive Officer (CEO) Name: Steve Yulga Daytime Phone: 713 380 909							
Gambling Manager Name: Wally Siewert Daytime Phone: 651 380 2817							
GAMBLING ACTIVITY							
Twelve off-site events are allowed each calendar year not to exceed a total of 36 days. From 5 / 22 / 22 to 5 / 22 / 22 Check the type of games that will be conducted: Raffle Pull-Tabs Bingo Tipboards Paddlewheel							
GAMBLING PREMISES							
Name of location where gambling activity will be conducted: Florence Township comunity Center Street address and 30 301 Terr. Town Rd. City (or township): Zip: 53016 County: Coodhree • Do not use a post office box. • If no street address, write in road designations (example: 3 miles east of Hwy. 63 on County Road 42). Does your organization own the gambling premises? Yes If yes, a lease is not required. No If no, the lease agreement below must be completed, and signed by the lessor.							
LEASE AGREEMENT FOR OFF-SITE ACTIVITY (a lease agreement is not required for raffles)							
Rent to be paid for the leased area: \$0 (if none, write "0") All obligations and agreements between the organization and the lessor are listed below or attached. • Any attachments must be dated and signed by both the lessor and lessee. • This lease and any attachments is the total and only agreement between the lessor and the organization conducting lawful gambling activities. • Other terms, if any: Clean up after the event							
Lessor's Signature:							
Print Lessor's Name: JOE ELLINGSON FLORENCE TOWNSHIP SUPERU ISOR							
CONTINUE TO PAGE 2							

Acknowledgment by Local Unit of Government	nent: Approval by Resolution
CITY APPROVAL for a gambling premises located within city limits	COUNTY APPROVAL for a gambling premises located in a township
City Name:	County Name: Goodhue
Date Approved by City Council:	Date Approved by County Board:
Resolution Number:(If none, attach meeting minutes.)	Resolution Number: (If none, attach meeting minutes.)
Signature of City Personnel:	Signature of County Personnel:
Title: Date Signed:	Title: Date Signed: TOWNSHIP NAME: Florence
Local unit of government must sign.	Complete below only if required by the county. On behalf of the township, I acknowledge that the organization is applying to conduct gambling activity within the township limits. (A township has no statutory authority to approve or deny an application, per Minnesota Statutes 349.213, Subd. 2.)
	Print Township Name: Florence Signature of Township Officer: Date Signed: 3/20/2022
CHIEF EXECUTIVE OFFICER (CEO) ACKNOWLE	
The person signing this application must be your organization's If the CEO has changed and the current CEO has not filed a LG Board, he or she must do so at this time. I have read this application, and all information is true, accurat stated in this application.	
Signature of CEO (must be EO's signature; designee may no	Date
Mail or fax to:	No attachments required.
Minnesota Gambling Control Board Suite 300 South 1711 West County Road B Roseville, MN 55113 Fax: 651-639-4032	Questions? Contact a Licensing Specialist at 651-539-1900.
This publication will be made available in altern	lative format (i.e. large print, braille) upon request.
Data privacy notice: The information requested on this form (and any	If the Board does not issue a permit, all information provided remains

determine your organization's qualifications to be involved in lawful gambling activities in Minnesota. Your organization has the right to refuse to supply the information; however, if your organization refuses to supply this information, the Board may not be able to determine your organization's qualifications and, as a consequence, may refuse to issue a permit. If your organization supplies the information requested, the Board will be able to process your organization's application.

Your organization's name and address will be public information when received by the Board. All other information provided will be private data about your organization until the Board issues the permit. When the Board issues the permit, all information provided will become public.

will remain public.

Private data about your organization are available to: Board members, Board staff whose work requires access to the information; Minnesota's Department of Public Safety; Attorney General; commissioners of Administration, Minnesota Management & Budget, and Revenue; Legislative Auditor; national and international gambling regulatory agencies; anyone pursuant to court order; other individuals and agencies specifically authorized by state or federal law to have access to the information; individuals and agencies for which law or legal order authorizes a new use or sharing of information after this notice was given; and anyone with your written consent.

Print Form



GOODHUE COUNTY

APPLICATION FOR TUITION REIMBURSEMENT

(completed by employee)

This application must be filed with your Department Head prior to the start of the class.

Name	Kristina Streich							
Address								-
City			State		Zip Code			
Departmet	Goodhue County	Health And Hur	man Services					
Job Title	Office Supp	ort Specialist		Course	Title Introd	duction	n to Counseling	
School Co	oncordia Universit	y St. Paul	Course be	egins 01-10	-2022	end	ds 03/02/2022	
Tuition Cos	t \$ 1,680							
Explain na	ature or conten	t of course:						
application understand therapy, ex	dy basic theory, protection to counseling/meding of counseling cistential therapy, populative therapy, fe	ental health sett skills in the follo person-centered	ings. In addition, owing theories: p d therapy, gestalt	students will sychoanalytic therapy, real	develop an therapy, Adle ty therapy, beł	rian navior		+
of the Tuitio	ition is submitted f on Reimbursement not be considered nbursement Policy	Policy. My enro as time worked	ollment in this co for Goodhue Co	urse is volunt unty. I unders	ary and I under stand the requi	rstand r red ves	that my time spe sting period as st	ent taking the
Employee S	ignature: Kru							
			RTMENT HEAD/SU					
I believe thi	s course XW)	☐ Will not	benefit t	his employee i	n his/h	er present capac	ity.
Departmen	t Head Signature:	OM			Dat	te	1/7/2022	
	ree named on this ompletion and the	application has		npleted the co			application. Th	e completed
Please refu	nd empolyee \$		in accordance	with the prov	isions of the Tu	uition R	eimbursement F	² rogram.
Departmen	t of Human Resou	ces Signature:			Dat	te [

_ · · · · · · ·	
Search	Go

RETURN TO MENU | SITE MAP | HELP | EXIT

Account Detail for Term

L00095864 Kristina L. Streich Jan 06, 2022 08:00 am

Review detail transactions on your account, including current and future balance totals for the selected term and other terms.

If you wish to make a payment click here.

Select a different term.

202220 Spring Semester 2022 Term Detail

Detail Code Description

Charge Payment Balance

TCPS

BA Psychology

\$1,680.00

TETU

Continuing Education Tuition \$1,680.00

Net Term Balance

\$3,360.00

Current Charges as of Jan 10, 2022:

\$3,360.00



No Authorized Financial Aid exists on your record for the selected term.

Authorized Financial Aid as of Jan 10, 2022

Account Balance Net of CurrentFinancial Aid Credits \$3,360.00



No pending transactions exist on your record for the selected term.

Memos as of Jan 10, 2022

Please Pay this Amount \$3,360.00

RELEASE: 8.7.1

© 2022 Ellucian Company L.P. and its affiliates.

Search Go RETURN TO MENU | SITE MAP | HELP | EXIT

L00095864 Kristina L. Streich Spring Semester 2022 Jan 06, 2022 08:01 am

General Student Record

Student Information effective from Summer Semester 2021 to The End of

Time

Registered for Term:

First Term Attended:

Fall Semester 2001

Last Term Attended:

Fall Semester 2021

Residence:

Status:

Active

In State Resident

Citizenship:

Citizen

Student Type:

Returning

Rate:

UG Cohort SU21

Class:

Senior

Primary Advisor: Primary Advisor Type:

Christopher Hysell Academic Advisor

Expected Graduation Date: May 03, 2023

Expected Graduation Term: Spring Semester 2023

Expected Graduation Year: 2022-2023

Curriculum Information

Current Program

Bachelor of Arts

Level:

Undergraduate

Program: Admit Term: Bachelor of Arts - Human Ser Summer Semester 2021

Admit Type:

Standard-Cohort

Catalog Term:

Summer Semester 2021

College:

Human Services Behavioral Scie

Campus:

Main

Major and Department: Psychology, Human Services

RELEASE: 8.7.1

© 2022 Ellucian Company L.P. and its affiliates.



Lucas.dahling@co.goodhue.mn.us 509 W. Fifth St. Red Wing, MN 55066 Phone (651) 385-3021

TO: County Board of Commissioners

FROM: Lucas Dahling, Finance Controller

SUBJECT: Health & Human Services Building Lease Agreement

DATE: April 5, 2022

Background:

Historically the County Board has approved the annual lease agreement for the Health and Human Services Department's use of the Health and Human Services Citizen's Building.

Discussion:

There are no proposed changes with this lease agreement. All language is consistent with prior versions and the rental payments match budgeted amounts. The lease will need to be brought to the HHS Board on April 19th for final approval. Staff will be looking into potentially adjusting rental amounts in future years in order to maximize reimbursements to the County.

Recommendation:

Staff recommends the Board approve the lease agreement as requested.

GOODHUE COUNTY BOARD OF COMMISSIONERS

2022 LEASE AGREEMENT

This Agreement is made by and between the <u>Goodhue County Board of Commissioners</u>, <u>Government Center</u>, <u>Red Wing</u>, <u>Minnesota</u>, hereinafter referred to as "Lessor", and the <u>Goodhue County Health & Human Services Board</u>, hereinafter referred to as "Lessee".

- 1. The Lessor grants and the Lessee accepts a Lease of the following described premises in the City of Red Wing, County of Goodhue, Minnesota 55066, to wit:
 - Approximately twenty-seven thousand five hundred (27,500) square feet of office space in all levels of the Citizen's Building located at 426 West Avenue.
- 2. The term of the Lease will be from January 1, 2022 through December 31, 2022. This lease hereby supersedes all prior leases.
- 3. As rent for said premises, the Lessee agrees to pay to the Lessor the annual amount of \$368,538 for CY 2022. Lease is to be paid in quarterly installments of \$92,134.50.
- 4. Lessor will be responsible for and pay all utilities (water, sewer, gas, electric, garbage, etc.) for the premises as well as janitorial and maintenance services.
- 5. This Lease may be terminated by the Lessor or by the Lessee for any reason at any time upon giving one-hundred twenty-(120)-day written notice to the other party.

6. Insurance/Liability

- 6.1 It shall be the duty of the Lessor to insure the building against damage from fire, tornado, civil disorder or any cause whatsoever. It is expressly understood that Lessee assumes by this Lease no liability for such damages, except as provided in this Lease.
- 6.2 Lessor and Lessee agree that each party will be responsible for its own acts and the results thereof to the extent authorized by law and shall not be responsible for the acts of any others and the results thereof. The Lessee's liability shall be governed by the provisions of the Minnesota Tort Claims Act, Minnesota Statutes, Section 3.736 and other applicable law.
- 6.3 Lessee agrees that Lessor assumes by this Lease no liability for the loss of Lessee's personal property resulting from fire, tornado, civil disorder, theft or any cause whatsoever, except as may be attributed to Lessor's negligence, acts or omissions by a court of law.

7. Maintenance and Repairs

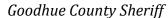
7.1 It shall be the duty of the Lessor to maintain, at its own expense, in working condition, all appurtenances within the scope of this Lease including the maintenance of proper plumbing, wiring, heating and cooling devices and ductwork.

- 7.2 Lessor shall, at its' own expense, make such necessary repairs so as to continue to provide all such service appurtenances as are required by this Lease provided, however, that Lessor shall not be responsible for repairs upon implements or articles which are the personal property of Lessee, nor shall the Lessor bear the expense of repairs to the Leased Premises necessitated by damage caused by Lessee beyond normal wear and tear.
- 8. Pursuant to Minnesota Statutes 1988, Section 16B.06, Subdivision 4, the books, records, documents and accounting procedures and practices of Lessor relevant to this Lease shall be subject to examination by the State and/or Legislative Auditor, during normal business hours and after reasonable notice to Lessor.
- 9. Lessor agrees that in exercising its management responsibilities of the leased premises, including particular and maintenance, repair, alterations and construction relating thereto, it shall comply with all applicable laws, rules, ordinances, and regulations as issued by any political subdivision having jurisdiction and authority in connection with said property.
- 10. Lessee agrees to observe reasonable precautions to prevent waste of heat, electricity, water, air-conditioning or any other utility or service.
- 11 The Lessor agrees to provide and maintain the Leased Premises with accessibility and facilities meeting code requirements to handicapped persons.

IN WITNESS WHEREOF, the parties have set their hands on the date(s) indicated below intending to be bound thereby.

LESSOR: County of Goodhue	
Goodhue County Board Chair	Goodhue County Administrator
Date	Date
LESSEE: Goodhue County Health & Human S	<u>ervices</u>
Health & Human Services Board Chair	Health & Human Services Director
Date	Date

Marty Kelly





430 West 6th Street Red Wing, MN 55066 Office (651) 267.2600 Dispatch (651) 385.3155

To: Goodhue County Board

From: Sheriff Marty Kelly

Re: U.S. DHS Port Security Grant Application Authorization

Date: March 25, 2022

Summary & Background

As we continue to identify possible funding sources for the purchase of a Mobile Command & Communications Vehicle (MCCV), we'd like authorization to make application under the FY2022 Port Security Grant Program (PSGP). The Port Security Grant would require Goodhue County fund a 25% local match of \$171,931.50. The total cost of the MCCV is \$687,726.00 with grant funding of \$515,794.50 if awarded.

The application process for this grant requires that we identify our funding source to meet the 25% match requirement. Those monies would not be needed until 2023. I am requesting the County Board approve budgeting \$171,931.40 in the 2023 Capital Plan in order to show our funding source for the match requirement.

Should we not be awarded the grant, the match monies budgeted will be removed from the 2023 CP prior to the CP being finalized. Other funding avenues would then be further explored.

Recommendation

It is the recommendation of the Sheriff that the County Board approve the FY2022 Port Security Grant Program application and commit to budgeting the \$171,931.50 in the 2023 Capital Plan as the 25% match requirement for the procurement and purchase of a MCCV.



Goodhue County Grant Form

△ Application △] Acceptance
-------------------------------	--------------

Grant Information

Grant Award: \$515,794.50

Name of Grant: FY2022 Port Security Grant Program (PSGP) Sponsoring Agency: U.S. Department of Homeland Security

Grant Period: 10/01/22-9/30/25

Department Information

Department: Goodhue County Sheriff's Office **Primary Contact Person:** Captain Chad Steffen

Phone number: 651-267-2857

Purpose: To allow the Sheriff's Office to apply for a grant which will allow us to purchase a Mobile Command & Communications Vehicle (MCCV) to be used as an All-Hazard Incident Command & Communications support vehicle. This vehicle would support on-scene Incident Command as an Incident Command Post, serve as an alternate Emergency Operations Center (EOC) and include mobile 9-1-1 PSAP capabilities with interoperable public safety communications systems.

Sheriff Kelly has identified the need to replace the existing mobile command trailer. It is now 17 years old, requires a one-ton truck to deploy, has no ability to expand or be updated to meet today's technologies and is becoming unreliable overall. Emergency and non-emergency events and incidents occur throughout the years at which a Mobile Command & Communications Vehicle should be used. Our preparedness plans require a working asset for any matter that may take place at the PINGP, Lake Byllesby Dam or other critical infrastructure.

Restrictions: The application process for this grant requires we identify our funding source to meet the 25% match requirement. These monies would *not* be needed until 2023. To apply for this grant in 2022 we are requesting the County Board approve budgeting \$171,931.50 in the 2023 Capital Plan so we can show our funding source for the match requirement. The total cost of the MCCV is \$687,726.00 with the grant funding \$515,794.50 if awarded. Should we not be awarded the grant, the match monies budgeted will be removed from the 2023 CP prior to the CP being finalized.

☐ Reimbursement ☐ Payment up front	Match (\$171,931.50)
Website Address: www.fema.gov/port-secu	rity-grant-program
CFDA # (if Federal Grant): 97.056	
Date sent to Administration: 3/30/22	
Board Approval Date (for office use only):	

Greg Isakson, P.E.



Public Works Director/County Engineer Goodhue County Public Works Department

> 2140 Pioneer Road Red Wing, MN 55066 Office (651) 385-3025

TO: Honorable County Commissioners

Scott Arneson, County Administrator

FROM: Greg Isakson, Public Works Director

RE: 05 Apr 22 County Board Meeting – CONSENT AGENDA

On-line Auction - Sale of Obsolete Items

Date: 30 Mar 22

It is the intent of Public Works to dispose of the following items by auction on the Public Surplus website:

Selco Downstroke Baler

Gilson SS-15 Sieve Tester (8" Round Screen Shaker) Gilson PS-3 Porta-Screen (14" Box Screen Shaker)

Sokkia C32 Automatic Level Sokkia C32 Automatic Level Sokkia C330 Automatic Level Wild NA2 Automatic Level Sokkia SET3BII Total Station



Brian J. Anderson Goodhue County Auditor/Treasurer Goodhue County Finance & Taxpayer Services

Brian.anderson@co.goodhue.mn.us 509 W. Fifth St. Red Wing, MN 55066 Phone (651) 385-3032

TO: County Board of Commissioners

FROM: Brian J. Anderson, Goodhue County Auditor/Treasurer

SUBJECT: 2022 Redistricting Presentation

DATE: April 5, 2022

Background:

Every ten years following the U.S. Census, the Minnesota Secretary of State's Office is in charge of providing redistricting guidance as per MN State Statute. There is an order in which redistricting must be completed by the various jurisdictions, and for counties the completion date is April 26, 2022. This is 80 days from when the Legislature approves their redistricting plan, after the cities have approved their redistricting plan, and well before the 2022 election filing period.

Discussion:

The following presentation is meant to highlight options available as you look at redrawing county commissioner district boundaries. Each governmental jurisdiction is in charge of their own redistricting. The State released their redistricting boundaries on February 15th. Municipalities had until March 29th to reestablish their boundaries and polling places.

The presentation below outlines potential options. Those are as follows:

- Option 1
 - Move Featherstone from Commissioner District 4 to Commissioner District 1
- Option 2 (Preferred by Board)
 - o Move Featherstone from Commissioner District 4 to Commissioner District 2
- Option 3
 - o Move Featherstone from Commissioner District 4 to Commissioner District 1
 - Move Dennison from Commissioner District 3 to Commissioner District 2
 - o Move Warsaw from Commissioner District 3 to Commissioner District 2
 - o Move Minneola from Commissioner District 2 to Commissioner District 3
- Decker Option (public submission)
 - o Move Featherstone from Commissioner District 4 to Commissioner District 1
 - o Move Red Wing W3 P1 from Commissioner District 5 to Commissioner District 1
 - o Move Red Wing W1 P2 from Commissioner District 1 to Commissioner District 2
 - Move Welch from Commissioner District 1 to Commissioner District 2
 - o Move Leon from Commissioner District 2 to Commissioner District 3
 - o Move Minneola from Commissioner District 2 to Commissioner District 3
 - Move Stanton from Commissioner District 2 to Commissioner District 3
 - Move Pine Island City from Commissioner District 3 to Commissioner District 4
 - o Move Pine Island Township from Commissioner District 3 to Commissioner District 4
 - Move Florence from Commissioner District 4 to Commissioner District 5
 - Move Hay Creek from Commissioner District 4 to Commissioner District 5

o Move Lake City from Commissioner District 4 to Commissioner District 5

After redistricting is done, counties and municipalities are required to notify affected households of any change in polling place. The state is strongly recommending that all voters be notified of their polling place, precinct, and other election districts. This is achieved by mailing out postal verification cards even if no changes have occurred. Total estimated cost for mailing to all voters would be \$12,074.77 (\$0.3844 per card).

Recommendation:

As per Board direction, staff has prepared the Resolution for Adoption of County Commissioner Districts outlining Option 2.

BOARD OF COUNTY COMMISSIONERS GOODHUE COUNTY, MINNESOTA

Date: 5 April 2022

RESOLUTION FOR ADOPTION OF COUNTY COMMISSIONER DISTRICTS.

WHEREAS, Minnesota Statues Chapter 375 establishes the procedure and requires a process for redistricting County Commissioner districts based on population figures from the Federal Census; and,

WHEREAS, Minnesota Statute section 204B.135, subd. 2 requires that County Commissioner Districts be redistricted within 80 days of when the legislature has been redistricted or at least 15 weeks before the state primary elections, whichever comes first; and,

WHEREAS, pursuant to these statutes the 2020 Federal Census population figures shall be used to redistrict the Goodhue County Commissioner Districts by April 26, 2022, and that Commissioner Districts shall be bounded by town, municipal, ward, city district or precinct lines; and,

WHEREAS, the Goodhue County Board of Commissioners has considered the possibility or potential for maximizing minority representation on the board of commissioners; and,

WHEREAS, Goodhue County published a three week notice in the newspaper having the contract for publishing the commissioner's proceedings for the county for 2022; and,

WHEREAS, Goodhue County conducted a public meeting on redistricting on April 5, 2022:

NOW, THEREFORE BE IT RESOLVED that the Goodhue County Board of Commissioners hereby redistricts the County of Goodhue, following town, municipal, ward, city district, or precinct lines as reestablished in April, 2022 and reestablishes the length of terms as follows:

- District 1 City of Red Wing Ward 1 Precinct 1 and 2, City of Red Wing Ward 2 Precinct 1 and 2, Welch Township (continuation of current term, 2024 Election)
- District 2 Belle Creek Township, City of Cannon Falls Precinct 1 and 2, Cannon Falls Township, Featherstone Township, Leon Township, Minneola Township, Stanton Township, Vasa Township (4-year term, 2022 Election)
- District 3 Cherry Grove Township, City of Dennison, Holden Township, City of Kenyon, Kenyon Township, City of Pine Island, Pine Island Township, Roscoe Township, City of Wanamingo, Wanamingo Township, Warsaw Township (continuation of current term, 2024 Election)
- District 4 City of Bellechester, Belvidere Township, Florence Township, City of Goodhue, Goodhue Township, Hay Creek Township, City of Lake City, City of Zumbrota Precinct 1 and 2, Zumbrota Township (4-year term, 2022 Election)

District 5 - City of Red Wing Ward 3 Precinct 1 and 2, City of Red Wing Ward 4 Precinct 1 and 2, Wacouta Township (continuation of current term, 2024 Election)

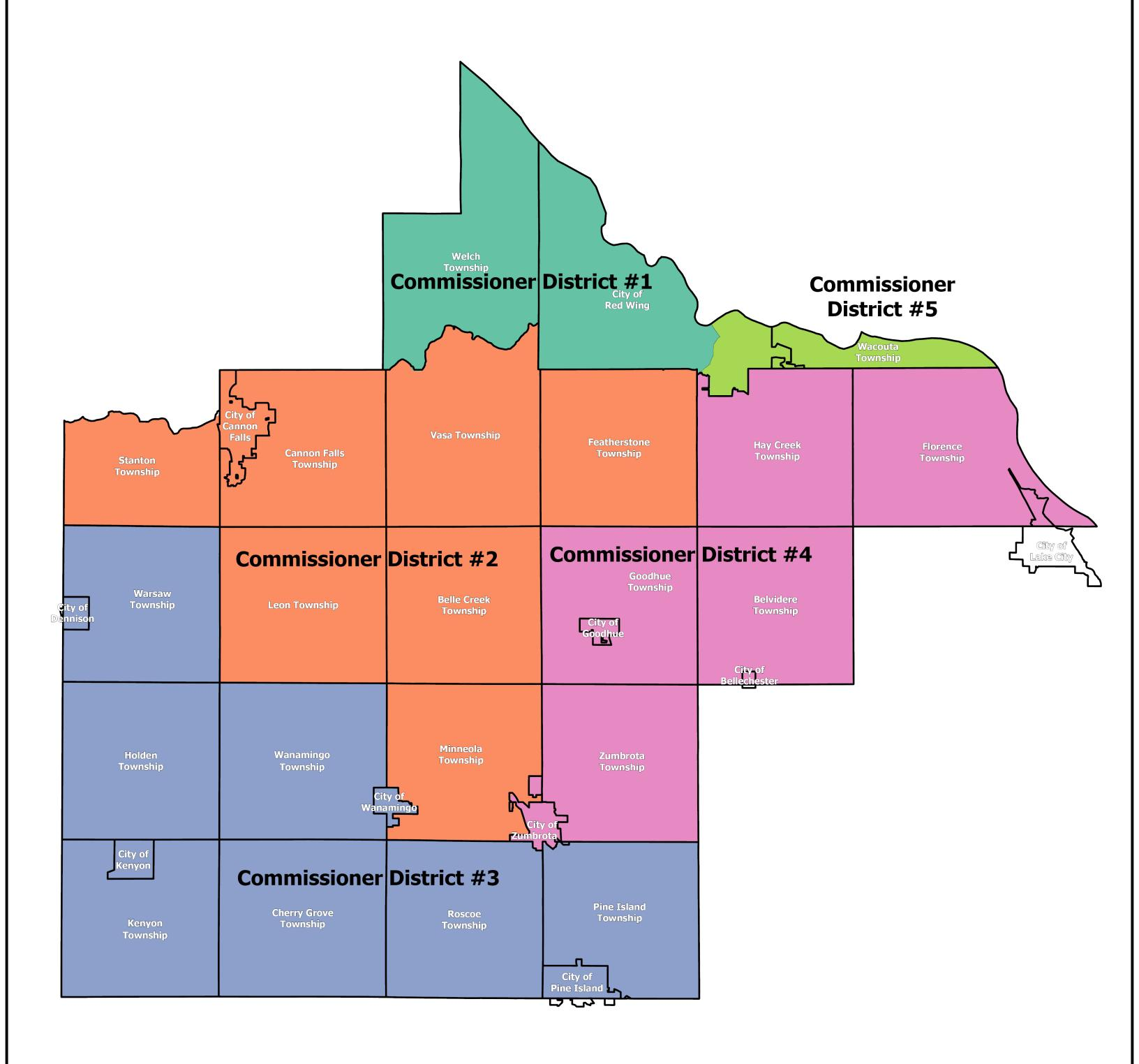
BE IT RESOLVED that the County Administrator is directed to file the redistricting plan with the County Auditor by May 3, 2022, to be effective on June 3, 2022, for the 2022 primary and general election and publish in the Zumbrota News-Record.

BE IT FINALLY RESOLVED that the districts are, for illustrative purposes, identified in a map of the county attached hereto and Marked Exhibit A which by reference is hereby made a part hereof.

	e of Minnes nty of Good		I, Scott Arneson, duly appointed, qualified and County Administrator of the County of Goodhue, State of Minnesota,
Anderson Drotos Flanders Greseth Majerus	Yes Yes Yes Yes	No No No No	do hereby certify that I have compared the foregoing copy of a resolution with the original minutes of the proceedings of the Board of County commissioners, Goodhue County, Minnesota at their session held on the 5 th day of April, 2022, no on file in my office, and have found the same to be a true and correct copy thereof. Witness my hand and official seal at Red Wing, Minnesota, this 5 th day of April, 2022.
			Scott Arneson County Administrator

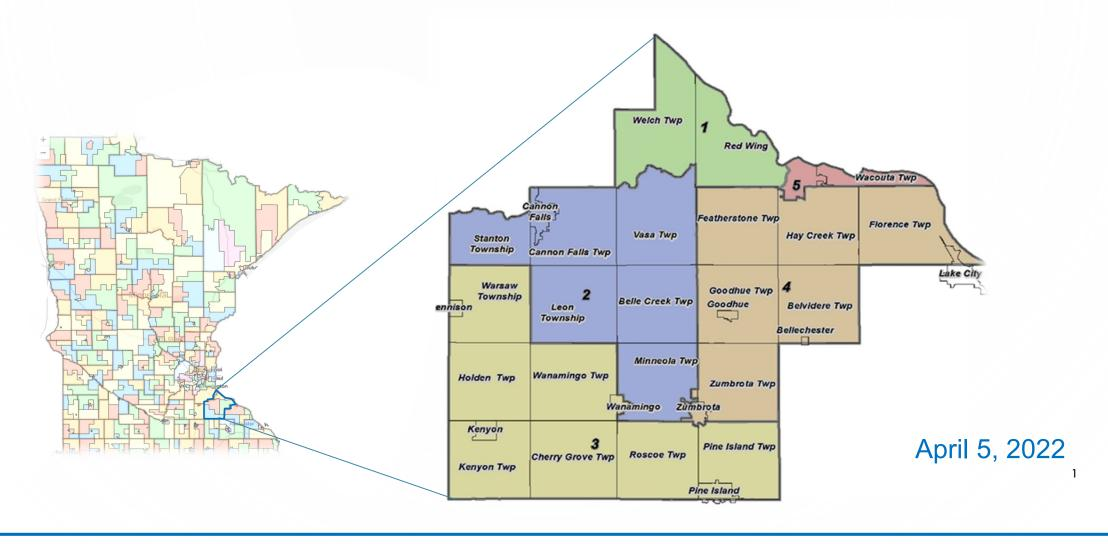
GOODHUE COUNTY COMMISSIONER DISTRICTS AND VOTING PRECINCTS

Featherstone Township to District 2 from District 4





GOODHUE COUNTY 2022 REDISTRICTING



2020 Census Population

Goodhue P	opulation
-----------	-----------

District 1 9,101

District 2 9,345

District 3 9,567

District 4 10,892

District 5 8,677

Redistricting Parameters

Total Pop. 47,582

District Avg. 9,516

5% Threshold 476

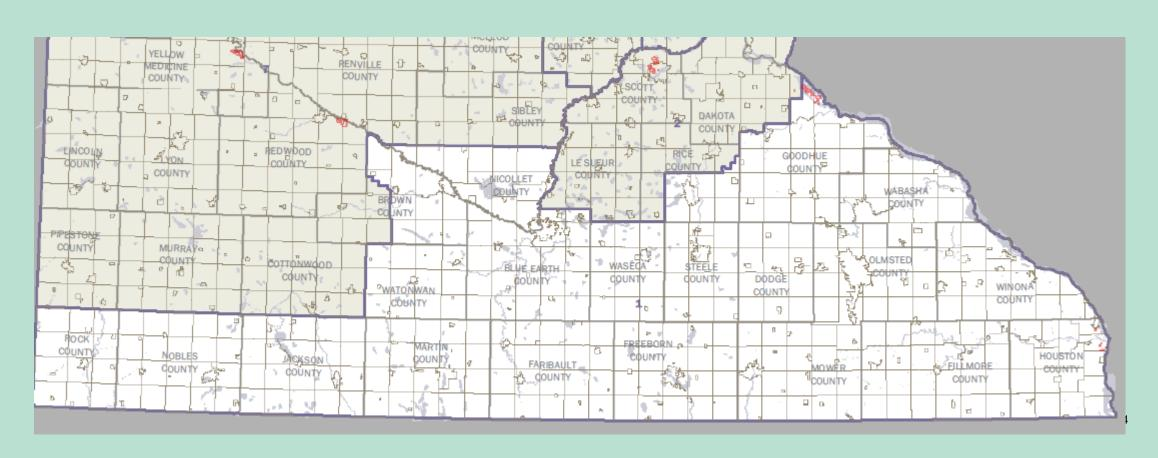
10% Threshold952

District Range 8,565 - 10,468

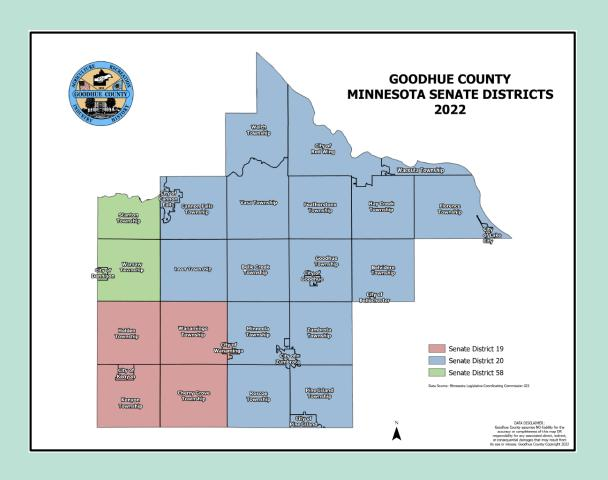
Congressional & Legislative Redistricting

Goodhue County Congressional District 2022

Goodhue County will be part of Congressional District 1



Goodhue County Senate Districts 2022



Senate District 19

- Townships Cherry Grove, Holden, Kenyon and Wanamingo
- Cities Kenyon and Wanamingo

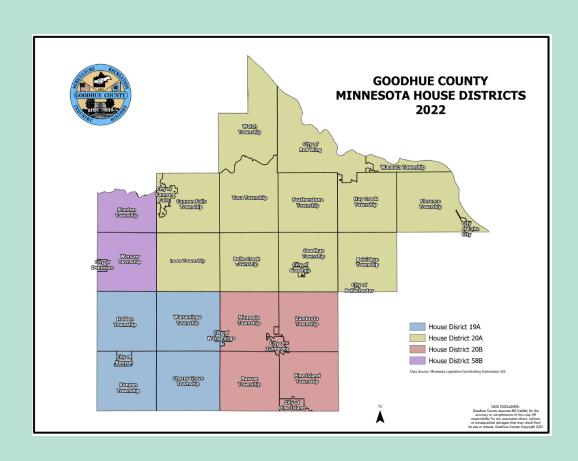
Senate District 20

- Townships Belle Creek, Belvidere, Cannon Falls, Featherstone, Florence, Goodhue, Hay Creek, Leon, Minneola, Pine Island, Roscoe, Vasa, Wacouta, Welch and Zumbrota
- Cities Bellechester, Cannon Falls, Goodhue, Lake City, Pine Island, Red Wing and Zumbrota

Senate District 58

- Townships Stanton and Warsaw
- City Dennison

Goodhue County House Districts 2022



House District 19A

- Townships Cherry Grove, Holden, Kenyon and Wanamingo
- Cities Kenyon and Wanamingo

House District 20A

- Townships Belle Creek, Belvidere, Cannon Falls, Featherstone, Florence, Goodhue, Hay Creek, Leon, Vasa, Wacouta and Welch
- Cities Bellechester, Cannon Falls, Goodhue, Lake City and Red Wing

House District 20B

- Townships –Minneola, Pine Island, Roscoe, and Zumbrota
- Cities –Pine Island and Zumbrota

House District 58B

- Townships Stanton and Warsaw
- City Dennison

Redistricting Timelines

2022 Redistricting Timeline

January 18th Preliminary Redistricting Plan Presented

February 15th Legislative Redistricting

March 9th Notice of Intent to Redistrict is Published

March 28th Deadline for the Public to Submit a Plan

March 29th Precinct & Ward Redistricting Deadline

April 5th County holds Public Comment Meeting

April 5th County Approves Redistricting Plan

April 26th County & Other Redistricting Deadline

April 27th Redistricting Information is Published

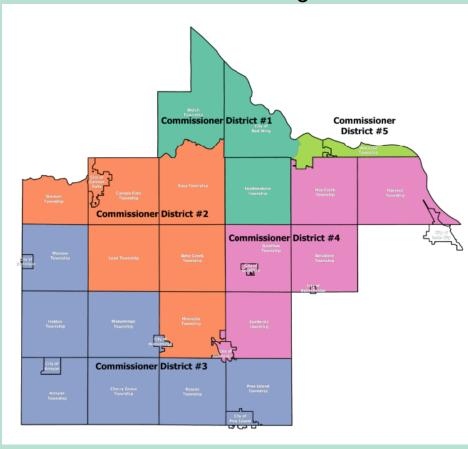
Redistricting Options

Redistricting Option 1

Move Featherstone from Commissioner District 4 to Commissioner District 1

Before Redistricting Commissioner District #1 Commissioner District #5 Commissioner District #2 Commissioner District #4 Commissioner District #3

After Redistricting



Redistricting Option 1 – 10% Rule

Population Before F	Redistricting
---------------------	---------------

District 1	9.10
	9,10

- 9,345 District 2
- 9,567 District 3
- 10,892 District 4
- District 5 8,677

Population After Redistricting

District 1	9,846
District	JIUTU

- District 2
- District 3
- **District 4**
- District 5

9,345

9,567

10,147

8,677

10% Rule - all districts must be in the range of 8,565–10,468 residents

Redistricting Option 1 – 5% Rule

Commissioner District 1

Shift in = 745	Shift out = 0	Total Shift = 745	Must run due to 5% rule
• · · · · · · · · · · · · · · · · · · ·	O. I.I.L. O. O. C.		

Commissioner District 2

Shift in = 0Shift out = 0Total Shift = 0Must run	n as term is up
---	-----------------

Commissioner District 3

Commissioner District 4

Shift in = 0	Shift out = 745	Total Shift = 745	Must run as term is up
			ividot fall do terrir lo ap

Commissioner District 5

Commissioner's district that have a change greater than 5% must run again in the next election. In Goodhue County that number equates to 476.

Redistricting Option 1 – Terms

Commissioner Dist. 1 – 2 yr Term

- **2**018
 - Districts 2 and 4
- 2020
 - Districts 1, 3 and 5
- **2022**
 - Districts 1, 2 and 4
- **2024**
 - Districts 1, 3 and 5
- **2026**
 - Districts 2 and 4

Commissioner Dist. 1 – 4 yr Term

- **2**018
 - Districts 2 and 4
- **2**020
 - Districts 1, 3 and 5
- **2**022
 - Districts 1, 2 and 4
- **2**024
 - Districts 3 and 5
- **2026**
 - Districts 1, 2 and 4

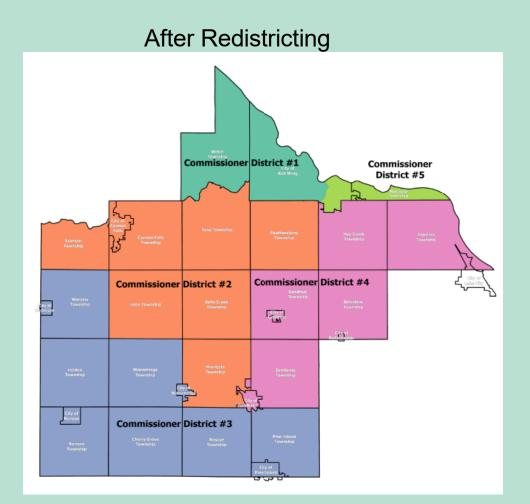
Redistricting Option 2

Preferred by Board on January 18, 2022

Move Featherstone from Commissioner District 4 to Commissioner District 2

Before Redistricting Commissioner District #1 Commissioner District #5 Commissioner District #2 Commissioner District #4

Commissioner District #3



Redistricting Option 2 – 10% Rule

	Population Before Redistricting	Population After Redistricting
--	---------------------------------	--------------------------------

•	District 1	9,101	District 1	9,101
---	------------	-------	------------------------------	-------

District 2	9,345	District 2	10,090
------------------------------	-------	------------------------------	--------

	District 3	9,567	District 3	9,567
_		9,001	- DISTRICT 5	3,301

10% Rule - all districts must be in the range of 8,565–10,468 residents

Redistricting Option 2 – 5% Rule

Commissioner District 1

Shift in = 0	Shift out = 0	Total Shift = 0
	Ornic out	iotai Oillit

Commissioner District 2

Shift in = 745
 Shift out = 0
 Total Shift = 745
 Must run as term is up

Commissioner District 3

Shift in = 0
Shift out = 0
Total Shift = 0

Commissioner District 4

Shift in = 0
Shift out = 745
Total Shift = 745
Must run as term is up

Commissioner District 5

• Shift in = 0 Shift out = 0 Total Shift = 0

Commissioner's district that have a change greater than 5% must run again in the next election. In Goodhue County that number equates to 476.

Redistricting Option 2 – Terms

Terms

- **2**018
 - Districts 2 and 4
- **2**020
 - Districts 1, 3 and 5
- **2**022
 - Districts 2 and 4
- **2024**
 - Districts 1, 3 and 5
- **2026**
 - Districts 2 and 4

Redistricting Option 3

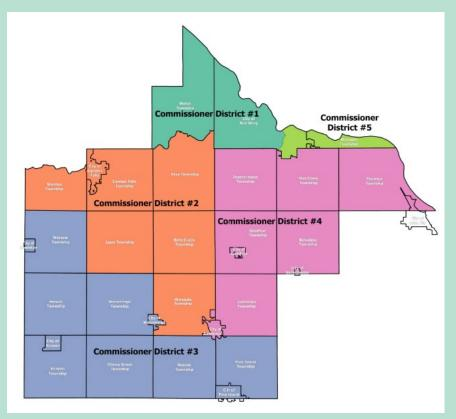
Move Featherstone from Commissioner Dist. 4 to Commissioner Dist. 1

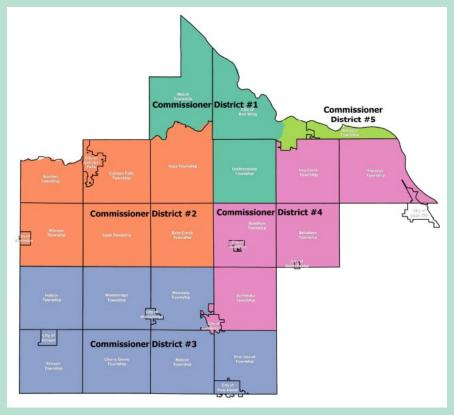
Move Dennison and Warsaw from Commissioner Dist. 3 to Commissioner Dist. 2

Move Minneola from Commissioner Dist. 2 to Commissioner Dist. 3

Before Redistricting

After Redistricting





Redistricting Option 3 – 10% Rule

Pop	ulation Before Red	listricting	<u>P</u>	opulation After Redi	stricting
• D	istrict 1	9,101	٠	District 1	9,846
• D	istrict 2	9,345	٠	District 2	9,525
• D	istrict 3	9,567	٠	District 3	9,387
• D	istrict 4	10,892	٠	District 4	10,147
• D	istrict 5	8,677		District 5	8,677

10% Rule - all districts must be in the range of 8,565–10,468 residents

Redistricting Option 3 – 5% Rule

Commissioner District 1

	Shift in = 745	Shift out = 0	Total Shift = 745	Must run due to 5% rule
Commiss	sioner District 2			
	Shift in = 807	Shift out = 627	Total Shift = 1,434	Must run as term is up
Commiss	sioner District 3			
	Shift in = 627	Shift out = 807	Total Shift = 1,434	Must run due to 5% rule
Commiss	sioner District 4			
	Shift in = 0	Shift out = 745	Total Shift = 745	Must run as term is up
Commiss	sioner District 5			
	Shift in = 0	Shift out = 0	Total Shift = 0	

Commissioner's district that have a change greater than 5% must run again in the next election. In Goodhue County that number equates to 476.

Redistricting Option 3 – Terms

TERM OPTION 1

- **2**018
 - Districts 2 and 4
- **2**020
 - Districts 1, 3 and 5
- **2**022
 - Districts 1, 2, 3 and 4
- **2**024
 - Districts 1, 3 and 5
- **2026**
 - Districts 2 and 4

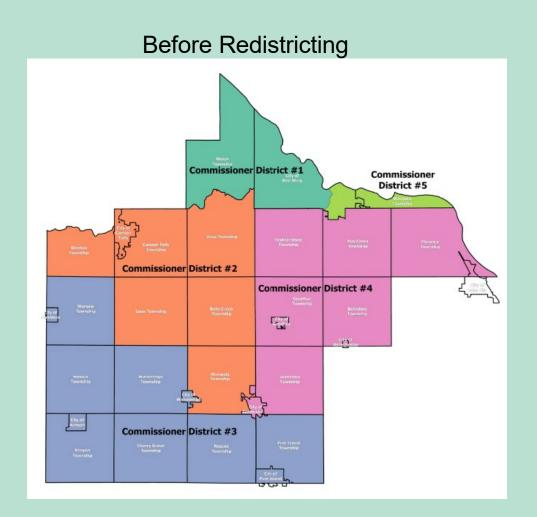
TERM OPTION 2

- **2**018
 - Districts 2 and 4
- **2**020
 - Districts 1, 3 and 5
- **2**022
 - Districts 1, 2, 3 and 4
- **2024**
 - Districts 3 and 5
- **2026**
 - Districts 1, 2 and 4

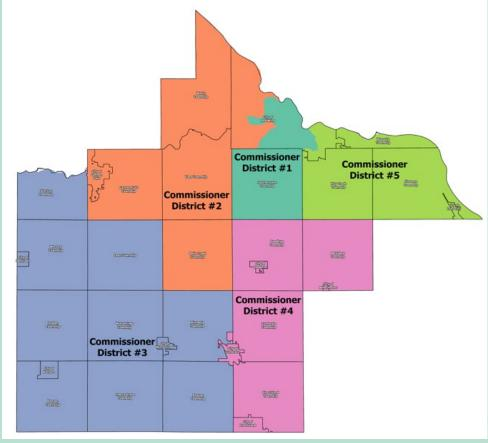
TERM OPTION 3

- **2**018
 - Districts 2 and 4
- **2**020
 - Districts 1, 3 and 5
- **2**022
 - Districts 1, 2, 3 and 4
- **2**024
 - Districts 1 and 5
- **2026**
 - Districts 2, 3 and 4

Redistricting Option Decker



After Redistricting



Redistricting Option Decker

Commissioner District 1

Featherstone Township, Red Wing W1 P1, Red Wing W2 P1 & P2 and Red Wing W3 P1

Commissioner District 2

Belle Creek Township, Cannon Falls City P1 & P2, Cannon Falls Township, Red Wing W1 P2, Vasa Township
 and Welch Township

Commissioner District 3

Cherry Grove Township, Dennison City, Holden Township, Kenyon City, Kenyon Township, Leon Township,
 Minneola Township, Roscoe Township, Stanton Township, Wanamingo City, Wanamingo Township and Warsaw
 Township

Commissioner District 4

Bellechester City, Belvidere Township, Goodhue City, Goodhue Township, Pine Island City, Pine Island
 Township, Zumbrota City P1 & P2, and Zumbrota Township

Commissioner District 5

Florence Township, Hay Creek Township, Lake City, Red Wing W3 P2, Red Wing W4 P1 & P2 and Wacouta
 Township

Redistricting Option Decker – 10% Rule

Popula	ation	Before	Redistr	ricting
--------	-------	--------	---------	---------

District 1 9,101

District 2 9,345

District 3 9,567

District 4 10,892

District 5 8,677

Population After Redistricting

District 1

District 2

District 3

District 4

District 5

8,938

9,686

8,829

10,214

9,915

10% Rule - all districts must be in the range of 8,565–10,468 residents

Redistricting Option Decker – 5% Rule

Commissioner District 1

	Shift in = 2,901	Shift out = 3,064	Total Shift = 5,965	Must run due to 5% rule
Commiss	sioner District 2			
	Shift in = 3,064	Shift out = 2,723	Total Shift = 5,787	Must run due to 5% rule
Commiss	sioner District 3			
	Shift in = 2,723	Shift out = 3,461	Total Shift = 6,184	Must run due to 5% rule
Commiss	sioner District 4			
	Shift in = 3,461	Shift out = 4,139	Total Shift = 7,600	Must run due to 5% rule
Commiss	sioner District 5			
	Shift in = 3,394	Shift out = 2,156	Total Shift = 5,550	Must run due to 5% rule

Commissioner's district that have a change greater than 5% must run again in the next election. In Goodhue County that number equates to 476.

Redistricting Option - Review

OPTION 1

- 2022 Commissioner Races
 - District 1
 - District 2
 - District 4

OPTION 3

- 2022 Commissioner Races
 - District 1
 - District 2
 - District 3
 - District 4

OPTION 2

- 2022 Commissioner Races
 - District 2
 - District 4

OPTION DECKER

- 2022 Commissioner Races
 - District 1
 - District 2
 - District 3
 - District 4
 - District 5

Redistricting Questions & Board Direction

Canvassing Board

- Canvassing board is made up of the county auditor, court administrator, mayor of the largest city and two county commissioners who were not candidates in the election.
 - Three members constitute a quorum.
- State Primary Election
 - Requirement: Meets the 2nd or 3rd day following the election
 - Proposed Date & Time: August 12th @ 8:30
 - County Board Members:
- State General Election
 - Requirement: Meets between the 3rd and 10th day following the election
 - Proposed Date & Time: November 16th @ 8:30
 - County Board Members:

Redistricting Resources

MN Secretary of State

<u>www.sos.state.mn.us/election-administration-campaigns/election-administration/redistricting/</u>

Goodhue County

https://co.goodhue.mn.us/1415/Redistricting

Goodhue County Land Use Management

Goodhue County Government Center | 509 West Fifth Street | Red Wing, Minnesota 55066

Lisa M. Hanni, L.S. Director

Building | Planning | Zoning Telephone: 651.385.3104 Fax: 651.385.3106



County Surveyor / Recorder

Environmental Health | Land Surveying | GIS Telephone: 651.385.3223 Fax: 651.385.3098

To: County Board

From: Land Use Management Meeting Date: April 5, 2022 Report date: March 28, 2022

CONSIDER: "Gesme Second Addition" Preliminary and Final Plat Review

Request, submitted by David Rapp (Authorized Agent/Surveyor) on behalf of Keith and Roger Gesme (owners), for Preliminary and Final Plat review of the proposed Gesme Second Addition Plat comprising approximately 547.67-acres.

Application Information:

Applicant: David Rapp (surveyor/agent) on behalf of Keith and Roger Gesme (owners)

Address of zoning request: 28170 HWY 20 Cannon Falls, MN 55009

Parcel(s): 28.006.0100, 28.006.2000, 28.005.0900, 28.125.0010, 28.005.1000, 28.005.1400,

28.008.0400, and 28.008.0500

Abbreviated Legal Description: Part of the E ½ of Section 06 and Part of the W ½ of Section 05 and Part of the NW ¼ of Section 08 all in Township 112 Range 17 Cannon Falls Township.

Part of the NW 74 of Section 06 an in Township 112 Range 17 Cannon Fair

Zoning District: A3 (Urban Fringe District)

Township: Cannon Falls Township considered the plat request at their March 9, 2022 meeting and approved the request without additional comment. The Applicants will need to return to the Township to obtain appropriate signatures upon final plat approval.

Attachments and links:

Application and submitted survey
Site Map(s)
March 21, 2022 Planning Commission Meeting Minutes
Goodhue County Zoning Ordinance (GCZO):
http://www.co.goodhue.mn.us/DocumentCenter/View/2428

Summary:

David Rapp (surveyor/agent) has prepared a Preliminary and Final Plat of the "Gesme Second Addition" on behalf of Keith and Roger Gesme (owners) for consideration.

According to the Goodhue County Subdivision Ordinance, any land subdivision which crosses section lines must be platted and any subdivision which dedicates any interests to the public such as easements or roads must be formally platted. The proposed "Gesme Second Addition" dedicates frontage to State Highway 20. The property is being platted to re-configure property lines for familial property holdings. No additional dwelling sites will be created due to the subdivision.

The plat meets all requirements for access, parcel size and setbacks. Lot 1 Block 2 will be less than 35-acres in the A3 District. The Goodhue County Subdivision Ordinance Section 5 states: "Noncontiguous land must be separate tax parcels". The proposed lot is separated from the rest of the plat by Highway 20. Article 23 Section 5 of the Goodhue County Zoning Ordinance specifies: "There shall be a minimum lot size of 35-acres per principal building or use..." The proposed lot does not have structures and would not be considered an eligible building site for any structure in the future due to its proposed size.

PAC Recommendation:

Planning Advisory Commission recommends the County Board

•	adoj	ot the	staff	report	into	the r	ecord;
---	------	--------	-------	--------	------	-------	--------

• accept the application, testimony, exhibits, and other evidence presented into the record; and

APPROVE the request submitted by David Rapp (surveyor/agent) on behalf of Keith and Roger Gesme (owners) for Preliminary and Final Plat approval of the proposed "Gesme Second Addition" Plat comprising approximately 547.67-acres.

PLANNING COMMISSION GOODHUE COUNTY, MN March 21, 2022 MEETING MINUTES DRAFT

- adopt the staff report into the record;
- · adopt the findings of fact;
- accept the application, testimony, exhibits, and other evidence presented into the record; and Recommend that the County Board of Commissioners **APPROVE** the request for an IUP, submitted by Sturgeon Garden LLC (Applicant) and Seth and Lisa Thomforde (Owners) for a Utility-Scale Photovoltaic Ground 1 Megawatt Solar Energy System (SES) occupying approximately 8 acres.

Subject to the following conditions:

- Activities shall be conducted according to submitted plans, specifications, and narrative unless modified by a condition of this IUP;
- 2. The project shall be decommissioned according to Article 19 Section 6 of the Goodhue County Zoning Ordinance and submitted plans;
- 3. A decommissioning agreement between the landowner and Sturgeon Garden LLC shall be maintained to ensure reclamation of the area;
- 4. LUM staff shall be notified by the landowner or solar company 30 days prior to ownership transfer or operator changes;
- 5. Applicants shall work with the Goodhue Soil and Water Conservation District to determine an appropriate seed mix for disturbed areas of the site and should submit "seed tags" to the Land Use Management department prior to final inspection;
- 6. A stormwater management and erosion control plan shall be submitted for administrative review as part of the Building Permit Application for the project;
- 7. Applicants shall obtain Building Permit approvals from the Goodhue County Land Use Management Department prior to establishing the use;
- 8. Compliance with Goodhue County Zoning Ordinance including, but not limited to, Article 19 Solar Energy Systems (SES) and Article 21 (Agricultural Protection District). The Applicant shall request a final inspection of the project for compliance with applicable zoning requirements upon completion of the project;
- Compliance with all necessary State and Federal registrations, permits, licensing, and regulations; and
- 10. This IUP shall expire 35 years from the date of approval unless terminated prior to tha

Motion carried 8:0

PUBLIC HEARING: "Gesme Second Addition" Preliminary and Final Plat Review

Request submitted by David Rapp (Authorized Agent/Surveyor) on behalf of Keith and Roger Gesme (Owners) for Preliminary and Final Plat review of the proposed Gesme Second Addition Plat comprising approximately 547.5-acres. Parcels 28.006.0100, 28.006.2000, 28.005.0900, 28.125.0010, 28.005.1000, 28.005.1400, 28.008.0400, and 28.008.0500. 28170 HWY 20 BLVD Cannon Falls, MN 55009. Part of the E ½ of Section 06 and Part of the W ½ of Section 05 and Part of the NW ¼ of Section 08 all in Township 112 Range 17 Cannon Falls Township. A-3 Zoned District.

Pierret presented the staff report and attachments

Commissioner Stenerson asked the Applicant for their intentions behind splitting the property.

Roger Gesme (Applicant) replied that estate planning was the main motivation for splitting the

PLANNING COMMISSION GOODHUE COUNTY, MN March 21, 2022 MEETING MINUTES DRAFT

property.

Commissioner Stenerson asked if the parcels were configured to separate the creek from the farmland.

Mr. Gesme confirmed that was the reasoning behind the parcel configurations.

Chair Stark Opened the Public Hearing

No one spoke for or against the request

⁷After Chair Stark called three times for comments it was moved by Commissioner Fox and seconded by Commissioner Stenerson to close the Public Hearing.

Motion carried 8:0

⁸It was moved by Commissioner Stenerson and seconded by Commissioner Miller for the Planning Advisory Commission to:

- adopt the staff report into the record;
- accept the application, testimony, exhibits, and other evidence presented into the record; and Recommend that the County Board of Commissioners **APPROVE** the request submitted by David Rapp (Authorized Agent/Surveyor) on behalf of Keith and Roger Gesme (owners) for Preliminary and Final Plat approval of the proposed "Gesme Second Addition" Plat comprising approximately 547.67-acres.

Motion carried 8:0

PUBLIC HEARING: Conservation Subdivision Plat (Hinrichs)

Request submitted by Laurie Hinrichs (owner) for Preliminary and Final Plat approval of the proposed "Hinrichs Subdivision" to rezone 40.0 acres and create a two lot Conservation Subdivision District on the property currently zoned A-1 (Agricultural Protection District). Parcel 39.008.2601. TBD 195th AVE Zumbrota, MN 55992. Part of the E 1/2 of the SW ½ of Section 08 TWP 109 Range 15 in Pine Island Township.

Pierret presented the staff report and attachments, noting that a neighbor of the Hinrichs, James Perry, was concerned about losing his hunting rights due to the proximity of Lot 1 to his property used for hunting.

Commissioner Greseth asked when Mr. Perry sent staff his concerns.

Pierret answered that staff received an email on March 14th, 2022 regarding the issue, and then reached out to the Applicant with the concern.

Chair Stark Opened the Public Hearing

Pierret presented public comments received regarding the request.

Matthew and Devin Perry (who use the Perry land for hunting), stated the State of Minnesota has a statute that prohibits discharging of a firearm within 500-feet of a dwelling or animal building without permission from the adjacent property owner. Due to the proximity of Lot 1 to the Perry property, any building situated on Lot 1 of the Hinrich's Subdivision Plat would not meet this 500-foot

FILE#	Z22-6020				
PARCEL#	28.0010:0100+				

505 Plat Application

1) The creation of created can be dedivision shall be a land must be sepeach new division.	escribed by ar a Quarter Qu arate tax par	n aliquot p arter of th cels. The p	part of ne Sect parcel:	the Public tion (i.e. SI	E 1/4 of	Survey the NV	. The mini V 1/4). No	mum n-conti	iguous
☐ 2) If a subdivisi dwelling sites, t	on of a platt	ed lot or	outlo	t can resu atted.	lt in o	ne or 1	nore pote	ential	
*Requires approva Board					ning C	ommi	ssion and	Coun	ţ
		Landov	vner l	nformati	on				
Landowner Name	KEITH	4.ESM	E Ro	GERGER	Émai	1			
Mailing Address	28171) Hw	120	BLVD	CA	NON	FALLS	MN	55009
Daytime Phone			for inches					199-09-0	
	Applicant	Informa	ation	(if differer	nt than	above	2)		
Applicant Name					Emai	l			
Mailing Address									
Daytime Phone									
		Towns	ship I	nformatio	on				
Township position					Date				
Signature									
		TOTAL MARKET	Count	y Use	133	100			- 1
Application Fee	\$350	Receipt Number	17	547	1	Receive Date	3-7	-20	7
Initial Reviewed by			-						
Plat Name	Gesm	e Sec	and	Addit	non				
Request complies with this day 3-	M	inty Zonin	-0 T	Subdivision oodhue Cou					or on

A. A Minnesota Statue Chapter 505 plat* is required under the following circumstances:

MAP 01: PROPERTY OVERVIEW 280TH 280060200 DAKOTA ELECTRIC ASS 280051200 280060100 RTHOWARD H DOEHLING ET A NELSON **GESME BROTHERS** 280051100 IOLET A NELSON RT VIOLET A NELSON RT CANNON 51.92 CANNON VALLEY PINE CREEK FARMS 281250010 89.79 KEITH GESME 280050300 VIOLET A NELSON RT 100.66 280050900 280060500 GESME BROTHERS LLC DAKOTA LIVESTOCK CO 20.18 29.34 280060100 GESME BROTHERS LLC 137.6 ROBERT TWID 280051000 E BROTHERS LLC 280050400 ERS LLEMARK A LUNDELL 0062100 280062000 280062100 ROBERT T WIDMAN BROTHERS LLC 280070300 280080400 ROBERT T WIDMAN GESME BROTHERS LLC 14.55 ROSEBUD PARTNÉRSH GESME BROTHERS LLC KID ROLSON ROBT E & MARY G MOLENAAR TRSTS

PLANNING COMMISSION


Public Hearing March 21, 2022

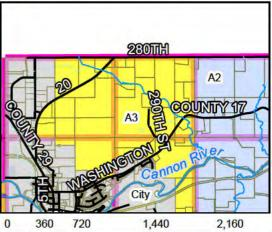
David Rapp (Agent/Surveyor) for Keith & Roger Gesme (Owners) A3 Zoned District

Part of E 1/2 of Section 06 & Part of the W 1/2 of Section 05 & Part of the NW 1/4 of Section 08 TWP 112 R17 in Cannon Falls Township

Request for Preliminary & Final Plat Gesme Second Addition

Legend

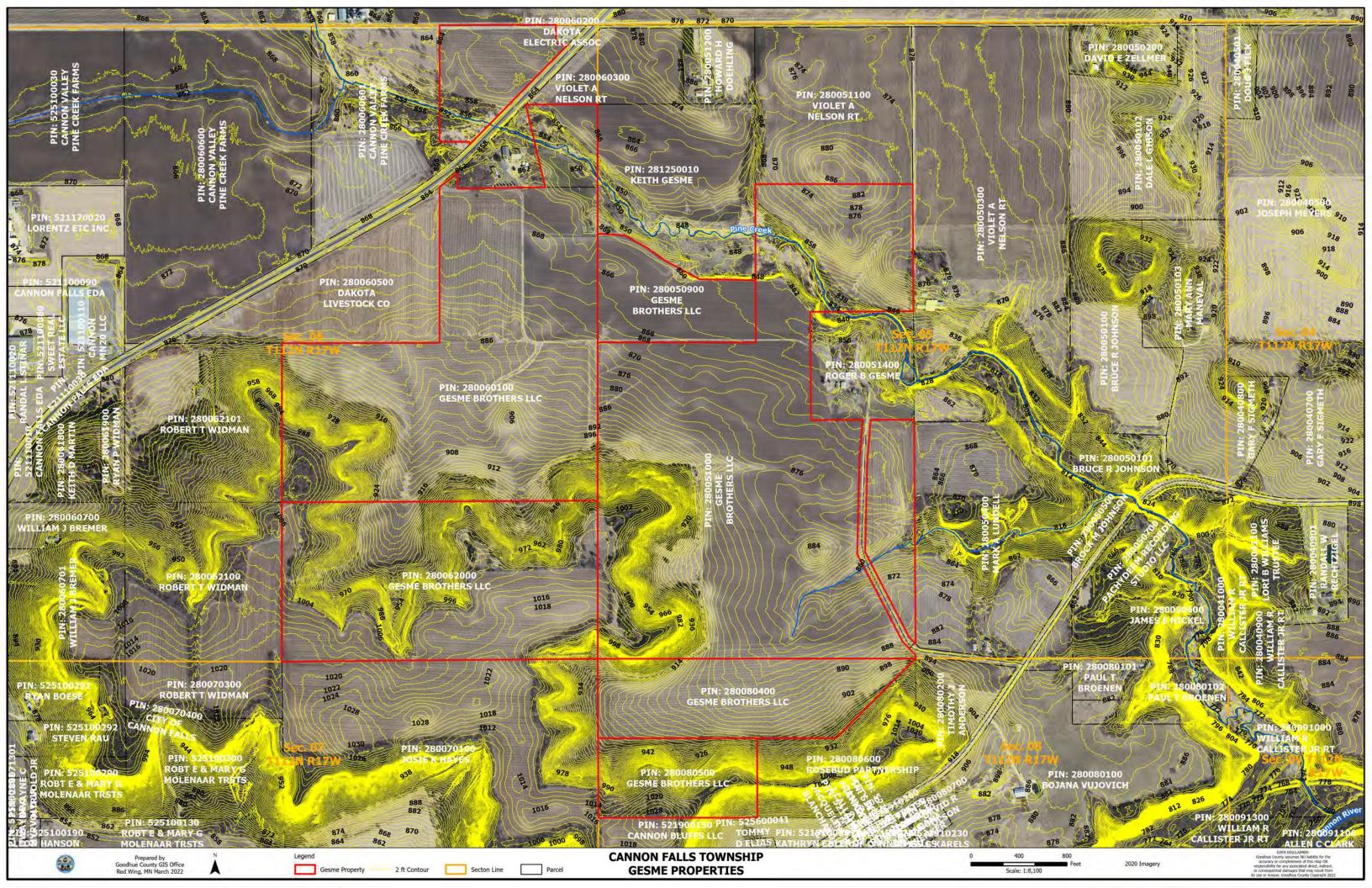




DATA DISCLAIMER: Goodhue County assumes NO liability for the accuracy or completeness of this map OR responsibility for any associated direct, indirect, or consequential damages that may result from its use or misuse. Goodhue County Copyright 2022.

US Feet

2018 Aerial Imagery
Map Created March, 2022 by LUM



GESME SECOND ADDITION SW CORNER OF SE 1/4 SEC. 31-T113N-R17W DAKOTA COUNTY MONUMENT SW CORNER OF SW 1/4 NORTH LINE OF NE 1/4 | SEC. 32-T113N-R17W | SEC. 5-T112N-R17W | OF NE 1/4 SEC. 6 | DAKOTA COUNTY MONUMENT | GOODHUE COUNTY MONUMENT SE CORNER OF SE 1/4 SEC. 32—T113N—R17W DAKOTA COUNTY MONUMENT SE CORNER OF SW 1/4 SEC. 32—T113N—R17W DAKOTA COUNTY MONUMENT NW CORNER OF NE 1/4 SEC. 6-T112N-R17W GOODHUE COUNTY MONUMENT S 89°41'47" W 693.22 S 89°41'47" W 1320.18 N 89°43'12" E NE CORNER OF NW 1/4 SEC. 5-T112N-R17W GOODHUE COUNTY MONUMENT NW CORNER OF S 1/2 OF NW 1/4 OF NW 1/4 SEC. 5-T112N-R17W S 89°50'00" W 1315.77 S 1/2 OF NW 1/4 OF BLOCK 1 NW 1/4 OF SEC. 5-T112N-R17W S 89°56'49" W 1317.83 N 89*57'26" W 1320.55 S 89°38'29" N _ - - 436.13 - -S 89*52'14" W 1321.11 S 89°52'14" W 1321.11 LINE BEARING L1 S 89'43'08" W NW CORNER OF SE 1/4 S 44°29'17" W SEC. 6-T112N-R17W GOODHUE COUNTY MONUMENT S 89°43'08" W N 00°16'52" W S 89°43'08" W S 89°59'23" E S 00°00'37" W N 89°38'30" E S 44°29'19" W N 89°47'00" E S 72°45'11" E S 38*55'10" E S 47°47'48" E S 88*57'58" W 734.03 S 56°41'49" E N 89°59'19" E 1788.08 S 43°00'43" E S 54°22'09" E SCALE IN FEET S 85*35'52" E N 89°13'44" E DENOTES FOUND IRON MONUMENT S 89*59'24" W N 00°00'36" E o DENOTES SET 1/2" X 15 INCH IRON REBAR S 44°15'01" E MONUMENT WITH PLASTIC CAP MARKED RLS 22044 L23 S 00°21'30" E THE NORTH LINE OF THE S 1/2 OF THE NW 1/4 OF SEC. 1-T110N-R18W ASSUMES A BEARING OF S 89°52'06" E 232.13 193.25 53.39 2914.93 2914.93 2814.93 END TOWNSHIP ROAD VICINITY MAP GOODHUE COUNTY MONUMENT N 89°29'08" E 2644.29 N 1/2 OF NE 1/4 SE CORNER OF SW 1/4 SEC. 5—T112N—R17W SEC. 5—T112N—R17W GOODHUE COUNTY MONUMENT N 1/2 OF NW 1/4 NW CORNER OF SE 1/4 SEC. 6—T112N—R17W GOODHUE COUNTY MONUMENT OF NW 1/4 SEC. 8-T112N-R17W 664.58 ≥N 89°57'52" E S 1/2 OF NW 1/4 SW CORNER OF NE 1/4 NE 1/4 OF NW 1/4 OF NW 1/4 SEC. 8-T112N-R17W SEC. 8-T112N-R17W SEC. 5, 6 AND 8-T112N-R17W ~~~ N 89°58'43" E 1328.47 RAPP LAND SURVEYING, INC. 45967 HIGHWAY 56 BLVD KENYON, MN 55946 612-532-1263

SHEET 2 OF 2 SHEETS

Goodhue County Land Use Management

Goodhue County Government Center | 509 West Fifth Street | Red Wing, Minnesota 55066

Lisa M. Hanni, L.S. Director

Building | Planning | Zoning Telephone: 651.385.3104 Fax: 651.385.3106



County Surveyor / Recorder

Environmental Health | Land Surveying | GIS Telephone: 651.385.3223 Fax: 651.385.3098

To: County Board

From: Land Use Management Meeting Date: April 5, 2022 Report date: March 28, 2022

<u>CONSIDER: CUP Request to Establish a Greater than 500 Animal Unit Feedlot Outside of a Farmyard and a Liquid Manure Storage Basin Exceeding 500,000 Gallons</u>

Request for a CUP, submitted by Kent Billman (Applicant) on behalf of Billman Farms LLC, to establish a hog finishing Feedlot for up to 2,400 head (720 Animal Units) outside of a Farmyard and construction of an animal waste storage pit exceeding 500,000 gallons.

Application Information:

Applicant: Kent Billman (Applicant) on behalf of Billman Farms LLC (Owners)

Address of zoning request: TBD 150th AVE Zumbrota, MN 55992

Parcel(s): 40.015.0400

Abbreviated Legal: NW 1/4 of the NW 1/4 of Sect 15 TWP 109 R16 in Roscoe Township

Township Information: Roscoe Township endorsed acknowledgment of the Applicants' request at their January 10, 2022 meeting. The Township noted that final approval is up to the County.

Zoning District: A1 (Agriculture Protection District)

Attachments and links:

Application and submitted project summary

Site Map(s)

Staff responses to questions from February 2022 meeting Feedlot Officer Odor OFFSET calculations (Kelsey Petit) February 14, 2022 Planning Commission meeting minutes March 21, 2022 DRAFT Planning Commission meeting minutes Goodhue County Zoning Ordinance (GCZO):

http://www.co.goodhue.mn.us/DocumentCenter/View/2428

Background:

The Applicants are requesting Conditional Use Permit (CUP) approval to establish a 2,400 head swine finishing barn in section 15 of Roscoe Township. The proposal includes construction of a new finishing barn with a 1.1 million gallon below-grade manure storage pit.

The Goodhue County Zoning Ordinance (GCZO) requires CUP approval for all Feedlots exceeding 500 Animal Units in the A1 District and any animal waste storage pits exceeding 500,000 gallons. The proposed barn would be located on an existing unoccupied 29.56-acre property that is currently used for row-crop agriculture. Because the property is not currently a registered Feedlot and the operators dwelling is not located on the parcel, the proposal would create a new "Feedlot Outside of a Farmyard" which also requires CUP approval in Goodhue County.

The Goodhue County Planning Advisory Commission held a public hearing at their February 14, 2022 meeting and tabled the request to allow staff time to answer questions raised by the public regarding the Feedlot's operation. The PAC considered the request at their March 21, 2022 meeting where a recommendation was made to the County Board.

Goodhue County Zoning Ordinance: Article 4 Conditional/Interim Uses

No CUP/IUP shall be recommended by the County Planning Commission unless said Commission specifies facts in their findings for each case which establish the proposed CUP/IUP will not be injurious to the use and

enjoyment of other property in the immediate vicinity for the purposes already permitted, will not substantially diminish and impair property values within the immediate vicinity, will not impede the normal and orderly development and improvement of surrounding vacant property for uses predominant to the area, that adequate measures have been, or will be, taken to provide utilities, access roads, drainage, and other necessary facilities, to provide sufficient off-street parking and loading space, to control offensive odor, fumes, dust, noise, and vibration so that none of these will constitute a nuisance, and to control lighted signs and other lights in such a manner that no disturbance to neighboring properties will result.

Project Summary:

Property Information:

- The vacant 29.56-acre property is currently used as tilled cropland. The southern portion of the property is located within the shoreland of Pine Island Creek. The Feedlot is not proposed to be constructed within the shoreland area of the property.
- The property and all adjacent properties are zoned A1. Surrounding land uses are primarily agricultural (feedlots and row-crop agriculture). There is very-low residential density in the immediate vicinity with only 4 homes within a half-mile of the site.
- The barn would be accessed by a new U-shaped aggregate driveway to be located off of 150th AVE (aggregate road) on the west side of the parcel. The Applicants will need to obtain any required driveway access approvals from Roscoe Township. Emergency vehicle access appears adequate to service the property.
- A large gravel parking/loading pad is planned to the west of the new barn to provide off-street parking and off-loading space for trucks.

Feedlot Facilities:

- The Applicants are proposing to construct a 200-foot x 102-foot swine "finishing" barn constructed above a 9-foot deep concrete manure containment pit.
- The barn and manure storage areas have been designed by ProAg Engineering, a Minnesota licensed engineering firm.
- Additional facilities include a small office space in the southwest corner of the barn and 4 feed bins to be installed along the northwest corner of the barn.

Animal Units/Setbacks:

• The Applicants are proposing to register 2400 head of swine producing a total of 720 Animal Units as shown below (new Animal Units shown in red).

Animal Type	A.U. Factor	# of Animals	Animal Units
One Head of Swine			
over 300 lbs.	0.4	0	0
between 55 lbs. and 300 lbs.	0.3	2400	720
under 55 lbs.	0.1	0	0

Total Animal Units 720

- New Feedlots are required to be setback 1000 feet or 94% Odor Annoyance-Free Rating distance (as determined by the Odor OFFSET Evaluation Model), whichever is greater, from existing dwellings. A 1,469-foot setback is required for the facility to meet a 94% Odor Annoyance-Free Rating.
- The nearest dwelling (owned by Keith Swenson Jr TTEE) is located 1,469-feet west of the proposed Feedlot. All dwellings in the vicinity meet minimum setback requirements.
 - The Feedlot is not within 2-miles of any municipality.
- There are currently 2 dwellings located in section 15. As an A1 zoned section, a maximum of 4 dwellings are allowed in the section. Section 15 has density available for two additional dwellings. Any new dwellings will be required to meet a 94% Odor Annoyance-Free Rating distance (as determined by the Odor OFFSET Evaluation Model) from the proposed feedlot. The sections north and west of the site are also zoned A1 and have either met or exceeded their available

dwelling density.

 The proposed Feedlot is sited to comply with all other setback standards of the GCZO including property lines, wells, septic systems, Shoreland, Floodplains, sinkholes, and Blufflands. The site is not located within an abandoned quarry.

Drainage/Landscaping:

- The site has minimal topographic relief with slopes ranging from 2-4% in the project area. The facility would be sited near the highest elevation on the property.
- A perimeter tile is proposed around the new barn that would be interconnected with a planned field tile drainage system that would likely outlet towards the southeast.
- An NPDES Stormwater Pollution Prevention Plan (SWPPP) is not required for this project as it
 will create less than one acre of impervious area.

Goodhue County Soil and Water Conservation District Technician/Water Planner Chad Hildebrand reviewed the Applicant's submittal and offered the following comments:

"According to the National Wetland Inventory (NWI) — wetlands are located on the parcel. There are soil types that are "Partially Hydric" and from aerial review appear to show conditions of being wetland areas located on the parcel. Review of the "Site Plans" indicate a silt fence to be installed along contour elevation 1173 feet and north or the proposed loadout/driveway access area in between the wetland area. Would recommend all silt fences and Best Management Practices (BMPs) be installed prior to any earthwork being initiated."

The feedlot is not proposed to be established on any wetland areas or areas with hydric soils.

Nutrient/Waste Management:

• Animal waste will be collected via a manure containment pit beneath the new barn until it can later be field-applied as fertilizer. The pit is subject to MPCA inspection throughout the construction process to ensure structural integrity and conformance with approved engineered plans. The proposed pit would hold up to 1,100,000 gallons and provide 430 days' worth of onsite storage capacity for the operation.

Manure Storage Area	Status	Туре	Length	Width	Depth	Capacity (Gallons)
Finishing Barn	Proposed	Concrete Pit	198' 8"	99' 10"	9.0	1,100,000

- A preliminary Nutrient Management Plan has been submitted for review to the Goodhue County Feedlot Officer. The Applicants plan to field apply manure via "knife injection" during the early fall. A final review and approval of the Applicants' Nutrient Management Plan will be required before completion of the Feedlot Registration process.
- An Animal Mortality Plan has also been submitted for initial review. The Applicants plan to utilize on-site composting as the primary method of disposal of deceased animals.
- The barn will be "total confinement" to reduce off-site odor impacts.
- The Applicants have not proposed to install a septic system on-site. It should be noted that any wastewater from showers, hand wash sinks, bathrooms, or any other source of human sewage cannot be comingled and must be treated by a septic system permitted by Goodhue County Environmental Health.

A new well will be installed to supply water for the operation. Wells are subject to permit approval and inspection from the Goodhue County Environmental Health Department.

County Feedlot Officer Comments:

Goodhue County Feedlot Officer Kelsey Petit offered the following comments:

"With the manure management planner Billman displayed, if practiced correctly Billman will take all protective measures to meet state and county requirements to provide sufficient protection of all water resources. The manure management planner if used appropriately meets all of the nutrient necessities to ensure the nutrients are utilized properly and meet the

requirements for Goodhue County. With the manure storage Billman can maximize the value of the swine manure and incorporate the manure in a timely manner. In addition, there are land maps and land application agreements with land owners in the area of the proposed facility."

PAC Findings of Fact:

- 1. The proposed Feedlot and manure storage pit does not appear injurious to the use and enjoyment of properties in the immediate vicinity for uses already permitted, nor would it substantially diminish and impair property values in the immediate vicinity. The use is located in an A1 (Agriculture Protection) zone which was intended to allow for large-scale agricultural operations. Large separation distances and very low residential density in the vicinity buffer the Feedlot from existing non-compatible uses in the surrounding area. The use appears harmonious with the established uses in the vicinity which include primarily cropland and animal agriculture.
- 2. The Feedlot and liquid manure storage pit are not anticipated to impede the normal and orderly development or improvement of surrounding vacant property for uses predominant to the area. Any new dwellings must meet the minimum setback standards required by ordinance. The proposal meets or exceeds all the other development standards of the Goodhue County Zoning Ordinance and appears compatible with adjacent land uses.
- 3. A review of the Applicants' submitted project summary indicates adequate utilities, access roads, drainage, and other necessary facilities are available or will be installed to accommodate the proposed use.
- 4. The submitted plans identify means to provide sufficient off-street parking and loading space to serve the proposed use and meet the Goodhue County Zoning Ordinance's parking requirements.
- 5. The submitted plans detail adequate measures to prevent or control offensive odor, fumes, dust, noise, and vibration so that none of these will constitute a nuisance. Furthermore, the Applicants' plans appear capable of controlling lights in such a manner that no disturbance to neighboring properties will result. The new barn and manure pit are "total confinement" and manure is field applied via "knife injection" to minimize odor and fume impacts to surrounding landowners.

PAC Recommendation:

The Planning Advisory Commission recommends the County Board

- adopt the staff report into the record;
- adopt the findings of fact;
- accept the application, testimony, exhibits, and other evidence presented into the record; and

APPROVE the CUP requests, submitted by Kent Billman (Applicant) on behalf of Billman Farms LLC (Owners), to establish a hog finishing Feedlot Outside of a Farmyard for up to 720 Animal Units and construction of an animal waste storage pit of up to 1,100,000 gallons. Subject to the following conditions:

- 1. The Feedlot shall be constructed according to submitted plans, specifications, and narrative unless modified by a condition of this CUP;
- 2. Applicants shall obtain Building Permit approvals from the Goodhue County Land Use Management Department prior to establishing the use;
- 3. A stormwater management and erosion control plan shall be submitted for administrative review as part of the Building Permit Application for the project;
- 4. Compliance with Goodhue County Zoning Ordinance including, but not limited to, Article 21 (Agriculture Protection District) and Article 13 (Confined Feedlot Regulations); and
- 5. Compliance with all necessary State and Federal registrations, permits, licensing, and regulations.

PLANNING COMMISSION GOODHUE COUNTY, MN March 21, 2022 MEETING MINUTES DRAFT

The meeting of the Goodhue County Planning Advisory Commission was called to order at 6:00 PM by Chair Carli Stark virtually via GoToMeeting.

Roll Call

Commissioners Present virtually via GoToMeeting: Tom Gale, Richard Miller, Darwin Fox, Chris Buck, Howard Stenerson, Todd Greseth, Carli Stark, and Richard Nystuen (Arrived at 6:20 pm).

Commissioners Absent: Marc Huneke

Staff Present: Land Use Director Lisa Hanni (Virtual), Zoning Administrator Samantha Pierret, and Zoning Assistant Alexandra Koberoski

1. Approval of Agenda

¹Motion by Commissioner Miller; seconded by Commissioner Greseth to approve the meeting agenda.

Motion carried 7:0.

2. Approval of Minutes

²Motion by Commissioner Fox; seconded by Commissioner Miller to approve the previous month's meeting minutes.

Motion carried 7:0.

3. Conflict/Disclosure of Interest

There were no reported conflicts/disclosures of interest.

4. TABLED: CUP Request to Establish an Animal Unit Feedlot Greater than 500 Animal Units Outside of a Farmyard and a Liquid Manure Storage Basin Exceeding 500,000 Gallons

Request for CUP, submitted by Kent Billman (Applicant) on behalf of Billman Farms LLC (Owners), to establish a hog finishing Feedlot for up to 2,400 head (720 Animal Units) outside of a Farmyard and construction of an animal waste storage pit exceeding 500,000 gallons. Parcel 40.015.0400. TBD 150th AVE Pine Island, MN 55963. Part of the NW ¼ of the NW ¼ of Section 15 TWP 109 Range 16 in Roscoe Township. A-1 Zoned District.

³It was moved by Commissioner Greseth and seconded by Commissioner Miller for the Planning Advisory Commission to take the Billman Feedlot requests off the table.

Motion Carried 7:0

Pierret presented the updated staff report and attachments.

Kent Billman (Applicant) commented that all the rules and regulations to receive the CUP and establish a feedlot have been met, and staff sufficiently addressed the public's questions.

Commissioners Stenerson and Greseth thanked staff for thoroughly addressing the public's questions.

⁴It was moved by Commissioner Stenerson and seconded by Commissioner Miller for the Planning Advisory Commission to:

• adopt the staff report into the record

PLANNING COMMISSION GOODHUE COUNTY, MN March 21, 2022 MEETING MINUTES DRAFT

- adopt the findings of fact;
- accept the application, testimony, exhibits, and other evidence presented into the record;
 and

Recommend the County Board of Commissioners **APPROVE** the CUP request, submitted by Kent Billman (Applicant) on behalf of Billman Farms LLC (Owners), to establish a hog finishing Feedlot Outside of a Farmyard for up to 720 Animal Units and construction of an animal waste storage pit of up to 1,100,000 gallons.

Subject to the following conditions:

- 1. The Feedlot shall be constructed according to submitted plans, specifications, and narrative unless modified by a condition of this CUP;
- 2. Applicants shall obtain Building Permit approvals from the Goodhue County Land Use Management Department prior to establishing the use;
- 3. A stormwater management and erosion control plan shall be submitted for administrative review as part of the Building Permit Application for the project;
- 4. Compliance with Goodhue County Zoning Ordinance including, but not limited to, Article 21 (Agriculture Protection District) and Article 13 (Confined Feedlot Regulations); and
- 5. Compliance with all necessary State and Federal registrations, permits, licensing, and regulations.

Motion carried 7:0

PUBLIC HEARING: IUP Request for a Utility-Scale Solar Energy System (SES)

Request submitted by Sturgeon Garden LLC (Brendan Dillon, Applicant) and Seth & Lisa Thomforde (Owners) for a Utility-Scale Photovoltaic Ground 1-Megawatt Solar Energy System (SES) occupying approximately 8.0-acres. Parcel 33.026.0600. TBD 230th AVE Goodhue, MN 55027. The S ½ of the SE ¼ of Section 26 TWP 111 Range 15 in Goodhue Township. A-1 Zoned District.

Koberoski presented the staff report and attachments.

Commissioner Miller requested clarification of the agricultural fence construction.

Nate Bell (Applicant) replied that the agricultural fence would consist of wooden posts and steel mesh, as depicted on plans provided to the Board.

Chair Stark Opened the Public Hearing

No one spoke for or against the request

⁵After Chair Stark called three times for comments it was moved by Commissioner Stenerson and seconded by Commissioner Fox to close the Public Hearing.

Motion Carried 8:0

⁶It was moved by Commissioner Greseth and seconded by Commissioner Nystuen for the Planning Advisory Commission to:

PLANNING COMMISSION GOODHUE COUNTY, MN February 14, 2022 MEETING MINUTES

Request for a CUP, submitted by Bryan and Kent Billman (Applicants) on behalf of Billman Farms LLC, to establish a hog finishing Feedlot for up to 2,400 head (720 Animal Units) outside of a Farmyard and construction of an animal waste storage pit exceeding 500,000 gallons.

Pierret presented the staff report and attachments.

Chair Stark Opened the Public Hearing

Bauer presented public comments and questions received via email.

Keith and Laura Swenson (48020 County 10 Blvd, Zumbrota, MN) emailed questions and concerns on behalf of Eileen Bjorngaard, 14710 County 12 Blvd, Zumbrota, MN, Vickie Bjorngaard, David and Elizabeth Brodhead, 15458 475th Street, Zumbrota, MN, Roger and Carol Frederickson, 14159 County 12 Blvd, Zumbrota, MN, Steven and Michelle Sandeen, and James and Taryn Thoreson, 14304 County 12 Blvd., Zumbrota, MN. They are not in favor of the proposed Billman feedlot; sharing concern for the harm to the environment, property values, odor, and potential groundwater/water contamination.

Jeanette and Mark Passow (48689 150th Avenue, Pine Island, MN) are opposed to the proposed feedlot. They have concerns with field tiling and the impact on the groundwater and Pine Island Creek, the size of the manure storage tank, manure management including manure spreading, odors, and the number of animals allowed. The Passows are concerned with the disposal of deceased animals, where the composting will occur, and an increase in varmint population. They questioned where the hogs will be sourced from, if there are plans in place for any potential diseases, and if there are County policies or buffer requirements for landowners and renters receiving manure that protect neighboring properties.

Scott and Katie Morgan (48280 County 10 Blvd, Zumbrota, MN) have read and are in support of the Passows' concerns and also oppose the proposed feedlot.

Roscoe Center Farms, Brian and Bart Hoven (47471 County 10 Blvd., Zumbrota, MN) emailed with a concern for future building eligibility and the potential for expansion of their farming operation, which is north and west of the proposed feedlot.

Pastor Kathleen Lowery (Stordahl Lutheran Church) shared opposition of the feedlot noting concerns for the proximity of the barn to the church and the odor from the proposed feedlot.

Dan Bjorngaard (855 Folsom Street, Suite 912, San Francisco, CA) is a beneficiary of the trust that is adjacent to the Billman property and has concerns about the impact on the drinking water, groundwater contamination, the geology of the parcel, and the economic impact this proposed feedlot would have.

PLANNING COMMISSION GOODHUE COUNTY, MN February 14, 2022 MEETING MINUTES

Hanni stated most topics brought up at the Public Hearing are verified with the MPCA, the

Hanni stated most topics brought up at the Public Hearing are verified with the MPCA, the Planning Advisory Commission will discuss the proposed feedlot and can decide whether to table this agenda item to a future meeting or recommend approval.

Shawn Carter (address not provided), stated he felt as if concerns were not being addressed at this meeting.

Hanni reiterated that discussion had to happen between board members after the close of the public hearing, and they may decide to table this agenda item until the next Planning Advisory Commission Meeting.

⁷After Chair Stark called three times for comments it was moved by Commissioner Miller and seconded by Commissioner Stenerson to close the Public Hearing.

Motion carried 6:0 (Fox left the meeting briefly)

Hanni stated this agenda item could be tabled at this time and these questions can be addressed and answered for the next PAC meeting in March.

⁸It was moved by Commissioner Greseth and seconded by Commissioner Miller for the Planning Advisory Commission to:

TABLE the CUP requests, submitted by Bryan and Kent Billman (Applicants) on behalf of Billman Farms LLC (Owners), to establish a hog finishing Feedlot Outside of a Farmyard for up to 720 Animal Units and construction of an animal waste storage pit of up to 1,100,000 gallons.

Subject to the following conditions:

- 1. The Feedlot shall be constructed according to submitted plans, specifications, and narrative unless modified by a condition of this CUP;
- 2. Applicants shall obtain Building Permit approvals from the Goodhue County Land Use Management Department prior to establishing the use;
- 3. A stormwater management and erosion control plan shall be submitted for administrative review as part of the Building Permit Application for the project;
- 4. Compliance with Goodhue County Zoning Ordinance including, but not limited to, Article 21 (Agriculture Protection District) and Article 13 (Confined Feedlot Regulations);
- 5. Compliance with all necessary State and Federal registrations, permits, licensing, and regulations.

Motion carried 5:2 (Stenerson and Nystuen opposed)

<u>PUBLIC HEARINGS: Cannon Falls Veterans Memorial Park (Jim Boo, Applicant and James Edlund, Owner)</u>

TBD CTY 14 BLVD, Cannon Falls, MN 55009. Parcel 28.031.1801. Part of Government Lots 4 and 5 Section 31 TWP 112 Range 17 in Cannon Falls Township. A-2 Zoned District.

1. Map Amendment (Rezone)

From:

Laura and Keith Swenson

Sent:

Sunday, February 13, 2022 7:35 PM

To:

Pierret, Samantha

Subject:

Letter for Feb 14 Billman Farms hog finishing feedlot public hearing

External Email - Use caution opening links or attachments!

Dear Planning Advisory Commission,

On behalf of our families and surrounding neighbors, we wish to share our concerns about the Billman Farms proposal for a hog finishing feedlot to be established on parcel 40.015.0400 at 150th Ave, Pine Island. None of us have been contacted by Billman Farms about this proposal and none listed on this letter are in favor of this feedlot.

Future of our community: This hog finishing feedlot does not meet compatibility for our critial needs as neighboring property owners with residence in the vicinity of the proposed hog finishing lot for the following reasons:

It will affect the quality of our environment and property values. Can the Board explain how property values will not go down if this feedlot is constructed?

Odor: The odor from this hog finishing lot is of high concern for the quality of life for our families. It appears the setback of 1469 ft is barely met from our property. This does not account for wind carrying odors. Stordahl Lutheran Church is also very close to this property and odor would unpleasant for their events.

Groundwater/water contamination: It is very close to Pine Island Creek. How can you ensure the water will not be contaminated by the tile runoff from this property? Children and families from the surrounding farms swim, play and fish in this creek.

Additionally, the water level for wells is quite shallow in this area. How can you ensure it will not impact our water quality? At minimum, you should verify the water quality of the well water on surrounding properties as a baseline prior to any construction and annually thereafter. Please advise who will be responsible for water quality monitoring and define how this will be done (MPCA?).

Soil contamination: Have soil borings been done in the area? Will this be done to ensure safety of soil integrity and contamination and susceptibility for ground water contamination? Will they be monitoring the ground underneath the lagoon to ensure integrity of the holding structure? How will this be done? How does this support our plant-based needs?

Waste/manure management- Will soil be tested to determine appopriate manure disposal prior to installation to know appropriate amount to apply? Removing and disposal of manure stinks-regardless of the process used. It is also unclear where the manure would be disposed of and if the locations would be rotated or changed.

Mortality plan for deceased animals: There does not seem to be a defined plan for disposal of deceased animals. Again, there is concern for odor from dead animals as well as the attraction of coyotes to the area. Disposal needs to occur off-site and in a timely manner.

Trucking: The need to haul the hogs will mean increased traffic, noise, dust and road maintenance to roads travelled.

Light: Light is pollution to those of us that choose to live in the country. We do not want additional lights or "glow" from this lot.

Septic system: There needs to be a septic system on-site for staff to shower prior to leaving the facility.

Please share the experiences and complaints with other hog finishing feedlots in southern Minnesota.

References of interest:

www.mprnews.org/story/2018/12/18/mpca-denies-southern-minn-sow-farm-permit

www.minnpost.com/politics-policy/2021/09/epa-nixes-minnesota-legistlatures-bid-to-relax-feedlot-regulations/

Thank you for carefully considering the impact of this proposal on us as Roscoe township residents and property owners.

Again, we are not in favor of the proposal for this hog finishing feedlot.

Respectfully submitted,

Keith and Laura Swenson 48020 Cty 10 BIVD Zumbruta MN Eileen Bjorngaard 14710 County 12 Blud Zumbruta MN Vickie Bjorngaard address unavailable

David and Elizabeth Brodhead 154 58 475th ST Zumbrota, MN Roger and Carol Frederickson 14159 CTY 12 Blvd Zumbrota, MN Steven and Michelle Sandeen address washlable.

James and Taryn Thoreson 14304 CTY 12 Blvd Zumbrota, MN

From: Eckel Passow, Jeanette E., Ph.D.

Sent: Monday, February 14, 2022 8:06 AM

To: Pierret, Samantha
Cc: Mark Passow

Eckel Passow, Jeanette E., Ph.D.

Subject: Public comments/questions for Billman Farms proposal

External Email - Use caution opening links or attachments!

Samantha,

Below are our questions for tonight's meeting.

Please confirm that you received this email.

Thank you, Jeanette & Mark Passow 48689 150th Ave, Pine Island, MN

- The letter that was mailed to residences (dated February 2, 2022) was inaccurate, and thus,
 deceptive. Specifically, the bright green colored figure on the letter does not reflect the accurate location of the
 proposed facility. Since the letter does not accurately, nor precisely, define the location of the proposed facility,
 it is unclear how a vote can happen at Monday's meeting? Residences who received this letter could have very
 easily looked at the bright green map and concluded that this letter did not apply to them; we initially made this
 exact mistake.
- 2. This past fall, Billman Farms, LLC, appeared to have removed the intermittent stream (Billman et al. refer to this as a drainage ditch in their application) to the east of the proposed facility that runs directly into Pine Island Creek. Is this correct? If it is correct, then why was this stream removed, and was it done appropriately so that it does not negatively affect the shoreland, the Pine Island Creek, and environments downstream? The application by Billman Farms states that "No vegetation to be removed"; however, this vegetation was removed fall 2021. According to the EPA (https://www.epa.gov/cwa-404/streams-under-cwa-section-404), "streams, headwaters and streams that flow only part of the year (which by definition is an intermittent stream) provide many upstream and downstream benefits. They protect against floods, filter pollutants, recycle potentially-harmful nutrients (including run offs from fields), and provide food and habitat for many types of fish. These streams also play a critical role in maintaining the quality and supply of our drinking water, ensure a continual flow of water to surface waters, and help recharge underground aquifers".
- 3. 80% of the acres that Billman Farms plans to spread manure are in an environmentally sensitive area (400 acres of the proposed 503 acres): lake, river, stream or intermittent stream. This includes 22 acres (Strand), 210 acres (Kvalong -Strand), 60 acres (Haugen Strand), 53 acres (Lystrom), 55 acres (Bryans). What are the corresponding environmental affects to the shoreland, Pine Island Creek, wildlife, downstream areas, and drinking water?
- 4. At least one of the fields that the manure will be spread on is tiled, where the tiling is drained directly into Pine Island Creek. This includes the 60 acres field of David R. Morisette, referenced in the figure denoted as (Roscoe Sec 15 & 16). Is the field owned by Raymond Kvalvog (>100 acres) also tiled to drain directly into Pine Island Creek?
- Does field tiling increase the natural filtering process and flow rates through soils, or does it decrease the filtering time? Please explain how manure being drained directly into Pine Island Creek due to field tiling will

- affect the protected shoreland around Pine Island Creek? Please also explain how this will or will not increase potentially harmful nutrients, which will affect local and downstream aquatic life, and downstream shoreline and stream aquatic life.
- 6. All cement cracks, and unfortunately, sometimes much sooner than expected. The location of the proposed facility (directly adjacent and uphill from Pine Island Creek and the corresponding protected shoreland) makes a 1.1 million gallon holding tank very risky to our environment. While we wholeheartedly support farming, as lifelong farmers ourselves, this is not the location to build such a facility. Who is responsible for any of the potential environmental tragedies, and what is the proposed plan if an environmental tragedy happens?
- 7. Goodhue County Feedlot Officer Kelsey Petite stated the following in the Billman Farms application, "...there are land maps and land application agreements with land owners in the area of the proposed swine facility." This statement is inaccurate; the attached agreements are signed by Mr. Brian Haugen. Importantly, Mr. Haugen does not own any of the land that is being proposed to spread the manure. If Mr. Haugen is renting the land, such documentation is not provided. Additionally, renting is for a finite period of time; thus, renters cannot guarantee long-term commitments. Just as concerning is that few, if any, of the land owners actually live in the immediate area. Mr. Haugen himself does not live in the direct area where the manure will be spread.
- 8. Kelsey Petite's statement in the application also states, "...if used appropriately...". What assurance is made that manure management will be planned appropriately?
- 9. The OFFSET summary provides two figures of % odor annoyance-free versus distance (ft). A statistic (average % odor annoyance free) without a measure of variability (i.e., precision) is not informative. Corresponding confidence intervals are necessary to know the precision of these estimates.
- 10. Similarly, curves with confidence intervals are necessary for noise-free versus distance (ft); data on noise are missing all together.
- 11. What is management's expected mortality rate for the facility? For example, some finishing hog farms have a 10% maximum mortality rate. With 2,400 hogs, this is 240 hogs.
- 12. How many total hogs will be at the facility each year; i.e., how many rotations of 2,400 hogs per year? If the facility is rated to 2,400 head of feeder hogs, does this imply that 2,400 hogs will be moved through the facility in a year? If hogs of the rated nature for this facility are rated at 0.3 AU's and 2 rotations of 2,400 hogs, would this increase the suggested animal units to 1,440 AU's (2 rotations) or even 2,160 AU's (3 rotations)? This would be beyond the natural carrying capacity of pastured beef cattle on the proposed 503 acres that manure is being swept into.
- 13. This facility plans to use composting as the primary method of disposal of deceased animals. Where will composting be done? Will composting be done across the multiple facilities that Billmans Farm, LLC, own; if so, at what facility will this be done?
- 14. Was water and soil tested before and after the construction of the facility at 460th Ave, Zumbrota, MN, to determine the effect of manure, composting, etc on the environment?
- 15. How will the facility control varmints and local opportunistic predators who could spread pathogens by both foot and aerial transportation?
- 16. What management plans are in place for this facility to eliminate, or reduce, an increase in the varmint population that can directly affect the neighboring smaller farm operations? Importantly, there are multiple small farm operations within one mile of the proposed facility.
- 17. Where will the hogs be sourced from?
- 18. In regard to the sourcing swine institution, what disease mitigation plans are in place for PRRS, PEDV and for the possibility if the African Swine Fever made it into the Unites States.
- 19. Are there county policies or buffer requirements for land owners, land renters, or custom farm operations receiving manure, that help to respect neighbor's quality of living space when displacing manure directly around neighboring buildings?

From:

Morgan, Katie M., M.S.N., R.N.

Sent:

Monday, February 14, 2022 10:14 AM

To:

Pierret, Samantha

Cc:

Subject:

Public comments and questions for Billman Farms Proposal

Good Morning Samantha,

We want to share that we have read and reviewed Mark and Jeanette Passow's questions and concerns about the proposal. We share those same concerns and will also be present at the meeting tonight.

Thank you,

Scott and Katie Morgan

48280 County 10 Blvd Zumbrota

From:

Robyn J Hoven

Sent:

Monday, February 14, 2022 10:26 AM

To:

Pierret, Samantha

Subject:

comments for CUP submitted by Bryan and Kent Billman

Samantha,

Our major concern is the ability for us to build a dwelling or to expand our farming operation on our property which is parcel #R40.009.0700 which is north and west of the proposed feedlot by Bryan and Kent Billman. We do not want this new facility to affect our existing facility.

Thank you,

Roscoe Center Farms

Brian and Bart Hoven

47471 County 10 Blvd Zumbrota

From:

Stordahl Lutheran

Sent:

Monday, February 14, 2022 11:08 AM

To:

Pierret, Samantha

Subject:

CUP Request submitted by Bryan and Kent Billman

As the Pastor of Stordahl Lutheran Church, I am deeply concerned about the proximity of a hog finishing barn so close to our church. I fear the stench will adversely affect our ability to have outdoor activities, which include funerals, picnics, even opening our windows on a lovely day.

Please reconsider this request.

Pastor Kathleen Lowery

From:

David Bjorngaard <david@bjorndesign.net>

Sent:

Monday, February 14, 2022 11:53 AM

To:

Pierret, Samantha

Cc:

Michelle Sandeen; Mom

Subject:

Comments for Today's Meeting Re: CUP Request Animal Unit Feedlot Greater than 500

Animals

Dear Sir/Madam,

I state comments as a direct beneficiary of the trust holding an adjacent parcel to Parcel 40.015.0400.

I take the following concerns:

- 1. Drinking Water Impact I ask for further study of impact to the aquifers and ground water. Specifically, the introduction of a risk of added nitrate levels to future wells.
- 2. Possibility of Ground Water Contamination I ask for further study of impact to ground water into creek adjacent to the parcel. I, also, question the need for a secondary spillage containment structure in the event of the primary failing.
- 3. Geology I ask for further study to the parcel's underlying geology and consideration of any information currently held by the Minnesota Pollution Control Agency. Specifically, I'm concerned the underlying geology may contain sinkholes and caves, that go beyond the applicant's parcel.
- 4. Economic Impact I am concern of direct economic impact if this feedlot is approved. I am concerned of direct personal monetary impact including submarket crop prices on adjacent fields and permanent reduction to land value. I ask for guarantees, if this is approved, for compensation.

Sincerely,

David Bjorngaard

DAVID BJORNGAARD

855 Folsom Street, Suite 912 San Francisco, CA 94107

Goodhue County Land Use Management

Goodhue County Government Center | 509 West Fifth Street | Red Wing, Minnesota 55066

Lisa M. Hanni, L.S. Director

Building | Planning | Zoning Telephone: 651.385.3104

Fax: 651.267.4875



County Surveyor / Recorder

Environmental Health | Land Surveying | GIS Telephone: 651.385.3223

Fax: 651.267.4875

TO: Planning Advisory Commission FROM: LUM Staff/Goodhue SWCD

RE: Billman Feedlot Public Comment Responses

Date: March 11, 2022

Please note: These responses include references to engineering plans which have been provided to staff however, due to copyright laws staff is unable to publish proposed construction plans for public review. Staff has reviewed all plans and has verified compliance with all local and state regulations. Reviews will continue during the construction and operation of the facility as required by County Ordinances and State laws.

1. Can the Board explain how property values will not go down if this feedlot is constructed?

Individual property owners would need to contact the County Assessor's office for property value questions.

2. The public hearing letter mailed by staff on February 2, 2022, was inaccurate.

The inaccuracy on the mailed public hearing notices was the inset map provided did not show the parcel in question. Minnesota State Statutes require written notice of a public hearing to be mailed to property owners within a certain distance of a request. State statute does not require maps to be provided for public notices. The written address and legal descriptions were correct as required by statute, any inaccuracies on the map included with the public hearing notice do not invalidate public hearing proceedings.

3. Dwelling eligibility of parcel 40.009.0700.

This parcel would qualify as an Abandoned Homestead site where there is clear evidence of a dwelling on the parcel in the past (pre-2000s imagery) and a new dwelling may be established. Any dwelling established on this parcel would not require an odor-offset variance to the proposed Billman feedlot as it would be greater than 1,469-feet from the feedlot. A future dwelling on this parcel may require a variance to odor-offsets to the Hoven feedlot on parcel 40.010.0300 (the Hovens also own parcel 40.009.0700) depending on offset calculations performed at the time of application.

4. This past fall, Billman Farms, LLC, appeared to have removed the intermittent stream (Billman et al. refer to this as a drainage ditch in their application) to the east of the proposed facility that runs directly into Pine Island Creek. Is this correct? If it is correct, then why was this

stream removed, and was it done appropriately so that it does not negatively affect the shoreland, the Pine Island Creek, and environments downstream?

The Billmans contacted the Goodhue SWCD office for technical assistance regarding erosion concerns and extensive gullying on this property. SWCD staff visited the site with Mr. Billman to review and provide technical assistance and suggestions to address the concern. The area in question was observed as having excessive gully erosion and cutting causing water to jump out into the field to the west, causing sediment to erode. The suggestion was to establish a grassed waterway to help protect from future gullying and convey the large contributing watershed from the north, approximately 160 acres, through the area in a controlled manner. Mr. Billman did not request any financial assistance to implement the project and has done similar conservation projects in the past on other lands to protect his fields from erosion.

- 5. 80% of the acres that Billman Farms plans to spread manure are in an environmentally sensitive area (400 acres of the proposed 503 acres): lake, river, stream or intermittent stream. This includes 22 acres (Strand), 210 acres (Kvalong -Strand), 60 acres (Haugen Strand), 53 acres (Lystrom), 55 acres (Bryans). What are the corresponding environmental affects to the shoreland, Pine Island Creek, wildlife, downstream areas, and drinking water? There are protective measures that are required for land application near these sensitive features that will be taken into effect when the Billmans incorporate swine manure. Under MN Statute 7020.2225 minimum setbacks for the land application of manure or processed wastewater from livestock and poultry operations is 300ft from a lake/river/stream or if the manure is incorporated within 24 hours it can be incorporated within 25 feet of these sensitive features. MN Statute 103F.48 Buffer Law requires that all identified public waters have a 50-foot average width of perennial vegetation with no areas below 30 feet in width. The parcel has an identified public water and meets the buffer requirement.
 - The Goodhue County Zoning Ordinance Article 13 section 8 "Manure Application Setbacks" requires a 300-foot setback from any dwelling (other than the operator's dwelling), church, or school (as defined in MN Statutes 120A.05), and private schools excluding home school sites for surface, incorporated, or injected manure applications. There shall be a 1,000-foot setback from any dwelling (other than the operator's dwelling), church, or school (as defined in MN Statutes 120A.05), and private schools excluding home school sites, for irrigation manure application. There shall be a 200-foot setback from any public or private well for surface, incorporated, injected, or irrigation manure application. Written agreements between affected neighbors may allow an exception to minimum setback requirements for the land application of manure, provided the setback complies with the MN Statute 7020 feedlot rules and the Goodhue County Environmental Health ordinance.
- 6. Does field tiling increase the natural filtering process and flow rates through soils, or does it decrease the filtering time? Please explain how manure being drained directly into Pine Island Creek due to field tiling will affect the protected shoreland around Pine Island Creek? Please also explain how this will or will not increase potentially harmful nutrients, which will affect local and downstream aquatic life, and downstream shoreline and stream aquatic life. It does increase the natural filtering process. With manure being organic fertilizer, the fertilizer is tied up compared to commercial fertilizer which tends to leech into the soil faster. The land application of manure has long been viewed to improve crop production and soil properties, such as infiltration, aggregation, and bulk density due to the presence of nutrients and organic

matter. The SWCD encourages all producers applying manure to do it in such a way as as to minimize soils disturbance if possible (reduced tillage application). However, this is not always possible with many producers' equipment.

7. Who is responsible for any of the potential environmental tragedies (spills), and what is the proposed plan if an environmental tragedy happens?

An Emergency Response Plan has been developed for this site addressing these concerns. The County Feedlot Officer and MPCA may review these materials at any time.

8. What assurance is made that manure management will be planned appropriately?

Manure management planners are required by MPCA as specified in Minn. R. ch 7020.2225 when manure is produced from a feedlot capable of holding 300 or more animal units. Once a manure management planner is required for a facility the plan must be updated and retained on file. Producers using the manure management planner need to review the planner at least once a year and modify it appropriately to include any changes in cropping rotations, manure amounts, manure nutrient levels, fields for application, or other practices that affect the available nutrient amounts or crop nutrient needs. A manure management planner must contain all elements in Minn. R. ch. 7020.2225 subp. 4, item D. Planners include the following four general parts:

- -Manure storage, handling, and testing practices.
- Field locations and acreage used for spreading manure.
- Field-specific nutrient management.
- Sensitive areas management.

These records are reviewed during County Feedlot Officer feedlot inspections for compliance and may be adjusted if cropping system/landowners/ nutrient availability/ etc. change over time.

9. The OFFSET summary provides two figures of % odor annoyance-free versus distance (ft). A statistic (average % odor annoyance free) without a measure of variability (i.e., precision) is not informative. Corresponding confidence intervals are necessary to know the precision of these estimates. (Maybe explain how the offset is calculated?)

The Odor Offset was developed by the Department of Bioproducts and Biosystems Engineering through grant funds provided by the Minnesota Department of Agriculture via the MN State Legislature. OFFSET is intended to provide farmers, consultants, regulators, and concerned citizens in Minnesota with a simple and quick means of assessing the air quality impacts from animal feeding operations. OFFSET estimates average odor impacts from a variety of animal facilities and manure storage sites. The OFFSET is based on odor measurements from Minnesota farms and Minnesota climatic conditions. If interested you can find more information on the University of Minnesota Extension Manure Management website for more details. https://extension.umn.edu/livestock-operations/manure-management

10. Similarly, curves with confidence intervals are necessary for noise-free versus distance (ft); data on noise are missing all together.

Odor Offset does not estimate noise. One of the CUP findings is "adequate measures have been or will be taken to prevent or control offensive odor, fumes, dust, noise, and vibration so none of

these will constitute a nuisance..." County staff proactively addresses any complaints regarding noise.

11. If the facility is rated to 2,400 head of feeder hogs, does this imply that 2,400 hogs will be moved through the facility in a year? If hogs of the rated nature for this facility are rated at 0.3 AU's and 2 rotations of 2,400 hogs, would this increase the suggested animal units to 1,440 AU's (2 rotations) or even 2,160 AU's (3 rotations)?

No, this facility can only house 2,400 head at a time, they could house less than 2,400 head of swine but could not have more than 2,400 head of swine at this site. Animal unit numbers are calculated based on the maximum number of animals permitted on a site and are not compounded due to rotations.

12. Where will composting be done?

Onsite composting will be utilized. The bunker will be located on the southeast corner of the building.

13. How will the facility control varmints and local opportunistic predators who could spread pathogens by both foot and aerial transportation?

The operators utilize bait stations around and inside the barn for mice and rats.

14. How can you ensure the water in Pine Island Creek will not be contaminated by the tile runoff from this property?

There will be perimeter tile around the manure storage structure area. To check to make sure the structure is working properly the producer uses a measuring device to identify the amount of manure in the liquid manure storage area. Utilizing best management practices the producers have to check the perimeter tile routinely.

15. Additionally, the water level for wells is quite shallow in this area. How can you ensure it will not impact our water quality?

Landowners/residents can purchase water sampling/testing kits to test their drinking water or well water for nitrate levels. Required setbacks from wells for manure application are 200-feet, the proposed manure management plan meets these requirements. Animal feedlots with over 300 animal units must be setback 100-feet from residential wells, the proposed feedlot meets these setbacks. The University of Minnesota has developed an interactive map of the Zumbro Watershed. Zumbro River Watershed 3D Geological Model (arcgis.com) this map is a 3D map that displays the different "Surficial Glacial Geology" of an area and how it may pertain to groundwater or how it reacts with groundwater. The Minnesota Geological Survey published Geologic atlas of Goodhue County which also displays geological resources of the County https://conservancy.umn.edu/handle/11299/58551. Can also refer to the engineering plans that display the Bedrock Geology with the plans.

16. Have soil borings been done in the area? Will this be done to ensure safety of soil integrity and contamination and susceptibility for ground water contamination? Will they be monitoring the ground underneath the lagoon to ensure integrity of the holding structure? How will this be done?

Soil borings have been done. Refer to the engineering plans of the proposed barn. There is perimeter tile around the manure storage structure area. To check to make sure the structure is working properly the producer uses a measuring device to identify the amount of manure in the

liquid manure storage area. Utilizing best management practices the producers have to check the perimeter tile often.

17. Will soil be tested to determine appropriate manure disposal prior to installation to know appropriate amount to apply?

Refer to the manure management planner. The Goodhue SWCD provided the Billmans with an initial review of the manure management planner for the proposed barn. The manure management planner follows and meets all County and State requirements.

18. It is also unclear where the manure would be disposed of and if the locations would be rotated or changed. Please refer to the manure management planner.

The Goodhue SWCD provided the Billmans with an initial review of the manure management planner for this proposed barn. The manure management planner follows and meets all County and State requirements.

19. There does not seem to be a defined plan for disposal of deceased animals. Again, there is concern for odor from dead animals as well as the attraction of coyotes to the area. Disposal needs to occur off-site and in a timely manner.

There is a mortality plan for this proposed site, compost would be the primary method. The proposal complies with County and State disposal requirements.

20. I, also, question the need for a secondary spillage containment structure in the event of the primary failing.

The manure waste storage structure has been designed in accordance with MINN. R. CH 7020.2100 requirements for design, specifications, construction, maintenance, and operation of liquid manure storage areas. These plans include all assumptions and calculations while meeting the requirements.

- 21. Can the manure application agreements be signed by Brian Haugen who is renting the land?

 Yes
- 22. Some questions addressed items that are considered "private data" and are not able to be shared with the public. Staff would like to reiterate that these items have been reviewed and will continue to be reviewed during Feedlot operation according to all County and State rules:
 - a. Is the field owned by Raymond Kvalvog (>100 acres) also tiled to drain directly into Pine Island Creek?
 - b. What is management's expected mortality rate for the facility?
 - c. How many total hogs will be at the facility each year; i.e. how many rotations of 2400 hogs per year?
 - d. Where will the hogs be sourced from?
 - e. What disease mitigation plans are in place for PRRS, PEDV and for the possibility if the African swine fever made it into the United States?

500,000,991



Parcel # 400150400

GOODHUE COUNTY CONDITIONAL/INTERIM USE PERMIT APPLICATION

PROPERTY OWNER INFORMATION	N	
Last Name Billman	First Bryan	Email:
Street Address 13358 460	th st	Phone
City Wanamingo	State MN Zip 55933	Attach Legal Description as Exhibit "A"
~	men	Phone
Mailing Address of Landowner: 13359	460Th St Want	minys, MN 55993
Mailing Address of Agent: 47174	170th Ave Zumb	10th MN 55992
PROJECT INFORMATION		
Site Address (if different than above):	Parcel # 40015040	٥
Lot Size Struct	ure Dimensions (if applicable)	102' x200'

What is the conditional/interim use permit request for? Construction of Hog Born, Manure Storage exceeding Written justification for request including discussion of how any potential conflicts with existing nearby land uses will be minimized 500,000

Permit# <u>Z22</u>-0005

DISCLAIMER AND PRO	OPERTY OWNER SIGNATURE		
acknowledge that this appli	cation is rendered invalid and void shoul is inaccurate or untrue. I hereby give a	d the County determin	nagement Department is accurate and true. I e that information supplied by me, the applica ove mentioned agent to represent me and my
Signature of Landowner:	MA		Date
Signature of Agent Authoriz	ed by Agent:		
TOWNSHIP INFORMA	TION Township Zoning P	ermit Attached?	If no please have township complete below:
	Township acknowledges being mac he Township's official approval or d		est stated above. In no way does signing
Signature	Title		Date
Signature Comments:	Title		Date
			Date DATE PAID 1-21-22
County Section		EIPT #17516 1	
County Section	COUNTY FEE \$350 REC	EIPT #17516 1	DATE PAID 1-21-22
COUNTY SECTION Applicant requests a CUP/IL What is the formal wording	COUNTY FEE \$350 REC	EIPT # 17516 r Subdivision of the	DATE PAID 1-21-22



GOODHUE COUNTY CONDITIONAL/INTERIM USE PERMIT APPLICATION

PROJECT SUMMARY

Please provide answers to the following questions in the spaces below. If additional space is needed, you may provide an attached document.

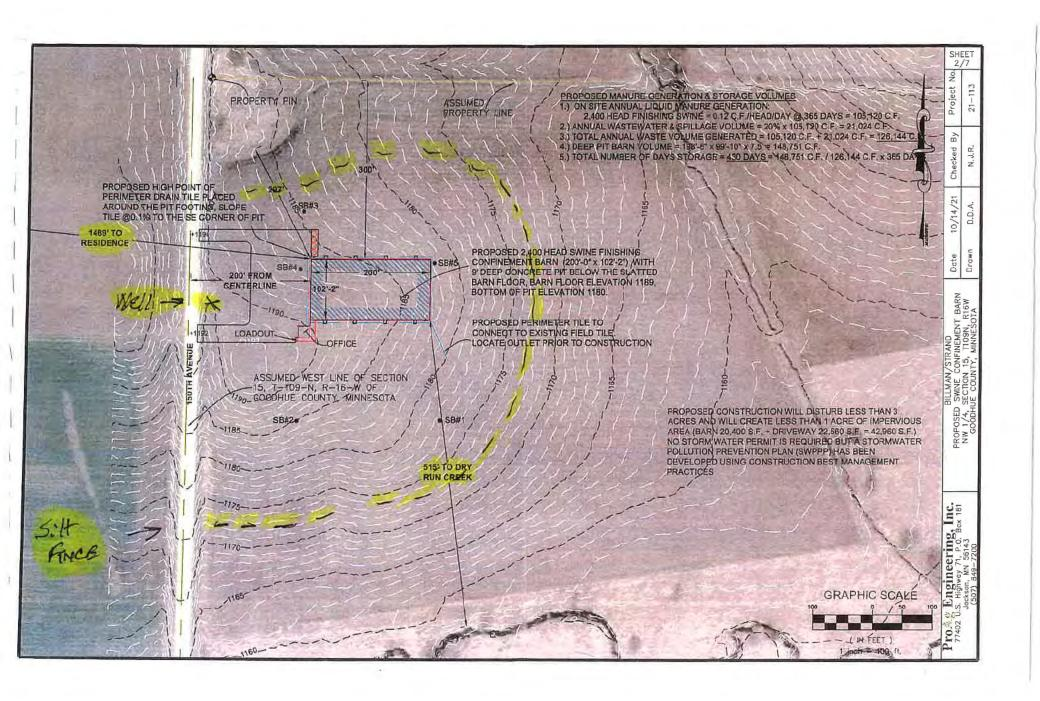
	Custom raise 2,400 head of Finishing Hogs
2.	
	no existing buildings
	Proposed number of non-resident employees.
	Zero
	Proposed hours of operation (time of day, days of the week, time of year) including special events not within the normal operating schedule. Charas in the marning (roughly 1 hr/day) · loadouts every 4 m
	Planned maximum capacity/occupancy.
	2400 head (720 Arimal Units)
j.	Traffic generation and congestion, loading and unloading areas, and site access. Traffic: Feed truck weekly, unloading area faces West side
7.	of barn. Site acess uses current field drive- Off-street parking provisions (number of spaces, location, and surface materials). Large gravel parking lot large for semis to manuser around
,	Proposed solid waste disposal provisions. 9' concrete pit under building
8.	

	none existing. One light on barn for driveway
11	. Existing and proposed exterior signage.
12	biosecurity sign by driveway Existing and proposed exterior storage.
_	4 feed bins North side of barn
13.	. Proposed safety and security measures.
	all doors will have locks. There will also be security cam
14	. Adequacy of accessibility for emergency services to the site.
	Potential for generation of noise, odor, or dust and proposed mitigation measures. Noise will be minimal for majority of the time. Barn will have manure pumped out in fall and possibly spring. Anticipated landscaping, grading, excavation, filling, and vegetation removal activities. See plans. Water will shed to North and South No vegetation to be removed.
17.	Existing and proposed surface-water drainage provisions. Waterway East of bonn. Will be installing tile
_	around perimeter of barn-
18	. Description of food and liquor preparation, serving, and handling provisions.
	None
_	
_	. Provide any other such information you feel is essential to the review of your proposal. 2400 head tunnel barn - The manua will go well with the current

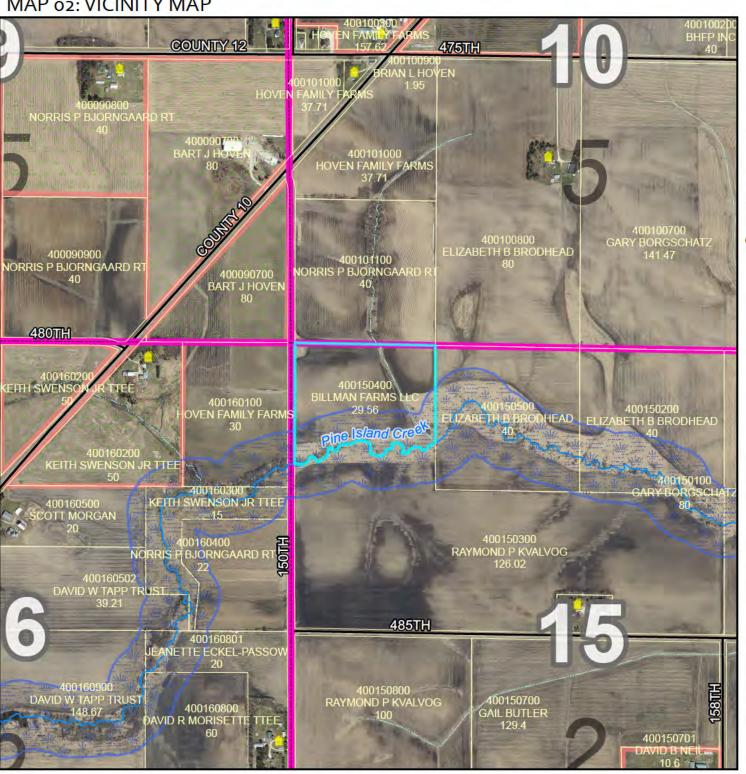
JAN 2 1 2022

APPLICANT INFORMATION						
ast Name Billman		First K	ent		M.I. W	
treet Address 47174	70th St				Phone	
ity Zumbrota		State M	N		ZIP 55	992
mail Address						
ownship 109 Range 160	U			Section	15	
PROJECT INFORMATION					7 2	
ite Address parcel 400	150400					
oning District	Lot Size			Structure Dim	ensions 102 x	200
ype of Project Building	F	roposed Use	Hoa	Barn		
tructure Type	Replacement?	YES 🗆	NO X		2.7	
ariance #		C	onditional Use	Permit #	A a -0005	
lame of Property Owner: B:	Iman Far	ms				
DISCLAIMER AND SIGNATUR			200			
hereby apply for a zoning permit are conformance with the ordinances and the held responsible as representative county. This permit may be suspender in violation of any profinance or recomplied with whether specified here ignature	d codes of Goodhue C e of this project for ar ded or revoked if the gulation of Goodhue	County. The a ny violation of permit has be	pplicant also compliance w en issued in e	understands by s ith all applicable rror or on the ba v and ordinances	signing this application laws and ordinances asis of incorrect inform	on he / she could s of Goodhue mation supplied of work will be
OWNSHIP APPROVALS					11111	
hereby certify by signing that I am Township Codes and Ordinances if co			the Township	Board, and the s	tructure and use will	meet all
signature Survay Ken	<u> </u>		Title C	erk	Date	2029
ignature			Title		Date	
		Danaluk	Number	osh	Check#	= 2052
application fee 35.00		Keceipt	THUILDE			

Form Updated June 8, 2020



MAP 02: VICINITY MAP




PLANNING COMMISSION

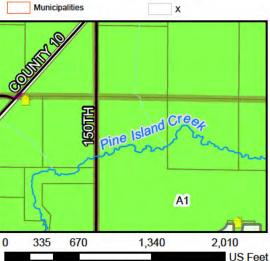
Public Hearing February 14, 2022

Bryan & Kent Billman A1 Zoned District

NW 1/4 of the NW 1/4 Sect 15 TWP 109 Range 16 in Roscoe Township

CUP request to establish a hog finishing Feedlot for up to 2,400 head (720 Animal Units) outside of a Farmyard and construction of an animal waste storage pit exceeding 500,000 gallons.





DATA DISCLAIMER: Goodhue County assumes NO liability for the accuracy or completeness of this map OR responsibility for any associated direct, indirect, or consequential damages that may result from its use or misuse. Goodhue County Copyright 2022.

2018 Aerial Imagery Map Created January, 2022 by LUM



MAP 03: ELEVATIONS 400201100 FINISHING BAR **BILLMAN** RAYMOND P KVALVOG 126.02

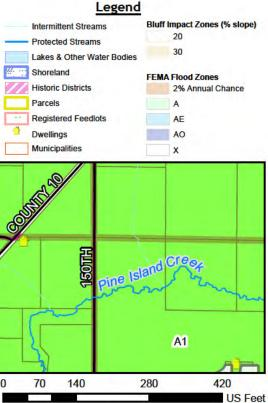
PLANNING COMMISSION

Public Hearing February 14, 2022

Bryan & Kent Billman A1 Zoned District

NW 1/4 of the NW 1/4 Sect 15 TWP 109 Range 16 in Roscoe Township

CUP request to establish a hog finishing Feedlot for up to 2,400 head (720 Animal Units) outside of a Farmyard and construction of an animal waste storage pit exceeding 500,000 gallons.



DATA DISCLAIMER: Goodhue County assumes NO liability for the accuracy or completeness of this map OR responsibility for any associated direct, indirect, or consequential damages that may result from its use or misuse. Goodhue County Copyright 2022.

2018 Aerial Imagery Map Created January, 2022 by LUM

1166

VII. Animal numbers and animal unit (AU) calculation

Complete the table below to identify the **maximum** number of animals housed at that facility. All animal numbers and animal sizes used to complete this table should reflect the animal holding **capacity** of the facility even if the facility does not currently house or propose to house that number of animals. At no time is the number of animals at the facility allowed to exceed the capacity provided below without first obtaining a permit or permit modification.

Current Capacity - List the current head count capacity for each animal type in column 3 below. For sites with a permit, this should match the currently permitted number of animals. Next, multiply the AU Factor in column 2 by the number of animals listed in column 3 to get the Current AU Capacity for each animal type (column 4). Finally, add together all AU's in column 4 to get a total at the bottom of the chart. If this application is for a brand-new feedlot site leave columns 3 and 4 blank. (ie. bare piece of ground)

Final Capacity - List the final head count capacity for each animal type in column 5 below. This number should include current animals plus or minus any expansion or reduction in each animal type. This should reflect the maximum AU capacity requested with this permit application. Next, multiply the AU Factor in column 2 by the number of animals listed in column 5 to get the *Final AU Capacity* for each animal type (column 6). Finally, add together all AU's in column 6 to get a total at the bottom of the chart.

		Current faci	lity capacity	Final facility capacity (Current +/- Changes)		
1. Animal type	2. Animal unit factor	3. Head count	4. Animal units = column 2 x column 3	5. Head count	6. Animal units = column 2 x column 5	
A. Dairy cattle			,		,	
Mature cow (milked or dry) over 1,000 lbs.	1.4					
Mature cow (milked or dry) under 1,000 lbs.	1.0					
Heifer	0.7					
Calf	0.2					
B. Veal						
Veal	0.2					
C. Beef cattle						
Slaughter steer/heifer, stock cow, or bull	1.0					
Feeder cattle (stocker or backgrounding), heifer	0.7					
Cow and calf pair	1.2					
Calf (weaned)	0.2					
D. Swine						
Over 300 lbs.	0.4					
Between 55 and 300 lbs.	0.3	: 0	90	2400	720	
Under 55 lbs.	0.05					
E. Horses					-	
Horse	1.0					
F. Sheep						
Sheep or Lamb	0.1					
G. Chickens with a liquid manure system						
Layer Hens or Broilers	0.033					
H. Chickens with a dry manure system			-			
Broilers over 5 lbs.	0.005					
Broilers under 5 lbs.	0.003					
Layer Hens over 5 lbs.	0.005					
Layer Hens under 5 lbs.	0.003					
I. Turkeys	1 1/2/201					
Over 5 lbs.	0.018					
Under 5 lbs.	0.005					
J. Ducks	313.53					
Duck (with a liquid manure handling system)	0.01					
Duck (with a dry manure handling system)	0.01					
K. Animals not listed in A to J (AU factor in column		weight of the ani	mal type divided b	v 1 000 lbe \		
	z = average	weight of the ani	inai type divided b	y 1,000 ibs.)		
Animal type:			Current All		Fine! All	
Total animal unit capacity Add all numbers in column 4 for Current AU total			Current AU capacity		Final AU capacity	
Add all numbers in column 6 for Final AU total			. 0		100	

RECEIVED

Animal Mortality Plan

Stat. § 35.82 a	and Minn. R. chs	. 1719.0	100 to 17	19.460	0 and 7011.1	215.				cluding Minn.
Facility name:	2114	no	1109	0.11	arn		Fee	dlot registration	on no	
Owner/Operate	or name:	K	N+	1311	men			Feedlot perm	nlt no	
secondary mel requirements for incinerators, terministrophic of animal morta of Public Safety	alities shall be re Duly Officer at	of dead a ment op by storag i. trophic e ported w	animels a tion are de e, and/or vent such ithin 24 h -0798 and	escribe compos as a fli ours af	eedlot. The lid on the follost areas are in the collapse, ter the event PCA.	egal m owing p indicate tomad	ethods of di age. Please ed on the sli o, floods or d. Notificatio	sposal are list make sure the e sketch of your loss of power ns should incl	ed below and to e locations of ur facility inclu- that results in ude the Minne	the minimum burial sites, ided with the i a mass amount sota Department
	al type	+-		ry met	hod	-	Secondar		Catas	strophic loss
Butcher	Hog	-	Com	whosi			Rend	×-		
		+		_		-				ta Duty Officer: 0:422-0798
Check here: X	second page agree to adh	of this ere to a	form for	the de	ad animal d	isposi	al options i	dentified abo	ve for my op	eration. I
	Species			Division			Parada		Exempt by	
_	2. 1			Bury	Incher	ate	Render	Compost	Law	•
-	Poultry			V	N N	-	Ø	☑ ☑		
-	Swine ,					-	V.			ja e
	Cattle			V	V	+	V	- H-		
				IVI	1 1/1		IVI	1111	1.1	
1_	lorses					-				
-	lorses Sheep/Goats						团口	团		* -:

Animal carcasses should be disposed of as soon as possible, within 48-72 hours. Any vehicles transporting carcasses must be: leak proof, covered, inspected, and permitted by the Minnesota Board of Animal Health (If owner is transporting his own dead animals a permit is not required).

*If composting cattle, horses, or game/exotic animals, contact the Minnesota Board of Animal Health at 651-296-2942 or 800-627-3529.

V

V

Wild animals

Game farm/Exotic animals

Page 1 of 2

Bury

Operators choosing to bury enimals must select sites very carefully due to the high risk of ground-water contamination. Buried CATCARRAR must:

Stay five (5) feet above seasonal high water table.

Stay 1000' away from lakes and 300' away from rivers, streams, ditches, etc.

Be covered immediately with enough soil to keep scavengers out (Minnesota Board of Animal Health guidelines indicate three (3) feet is sufficient).

Not be placed in sandy or gravelly soil types.

Maintain at least ten (10) feet vertical separation between dead enimals and bedrock.

Compost

The composting process must, at a minimum, meet the following:

The owner of the compost facility shall have a written protocol for the operation containing at least the minimum steps listed below and instructing all employees to follow the protocol.

Mortalities must be processed daily.

A base of litter is required. The carcasses or discarded animal parts and litter plus bulking agent are added in layers so that the carbon to nitrogen ratio is in the range of 15:1 to 35:1 (optimal 23:1).

The carcasses or discarded animal parts must be kept six (6) inches from the edges and sealed with litter each day.

- The temperature must be taken and recorded on site daily. The compost temperature mustireach a minimum of 130 degrees Fahrenheil. Approximately seven (7) to ten (10) days are needed in each heat cycle to process the carcasses and kill the pathogens. The temperature drop indicates the time to mix and move the compost. A minimum of two (2) heat cycles is required.
- The finished compost must not contain visible pieces of soft tissue and must be handled, stored, and used according to all other applicable rules.

In addition, composting facilities must be:

Built on an impervious, weight-bearing pad that is large enough to allow equipment to maneuver.

Covered with a roof to prevent excessive moisture on the composting material, but if sawdust or other water-repelling material is used as the building agent, a roof may not be necessary.

Built of rot-resistant material that is strong enough to withstand the force exerted by equipment.

Large enough to handle each day's normal mortality through the endpoint of the compositing which consists of a minimum of two (2) heat cycles.

Incinerate

Incinerator must be:

Capable of producing emissions not to exceed 20 percent opacity.

Fitted with an afterburner that maintains five cases at 1,200 degrees Fahrenheit for at least 0,3 seconds.

Ash from the incherator must be handled in such a manner as to prevent particulate matter from becoming airborne.

in addition, it is recommended that the incinerator is large enough to hendle each day's mortalities.

Render

Carcasses left at an off-site pickup point must be:

- Kept in an animal-proof, enclosed area. At least 200 yards from a neighbor's buildings.

Picked up within 72 hours.

If the enclosed area is refrigerated to less than 46 degrees Fahrenhalt, the carcasses must be picked up within seven (7) days.

Alternative methods

Alternative methods of monality disposal including, but not limited to, pet food processing, fur farm consumption, tactio fermentation, extrusion, and experimental composting, require a permit from the Minnesota Board of Animal Health. For more information on alternative methods of carcass disposal, contact the Board of Animal Health at 651-298-2942.

Page 2 of 2

^{*}For the purpose of compost pad construction, Class V gravel material is not considered to be impervious.

Manure Storage, Handling, and Testing Information



Facility Name: Strand Hog Barn		NPDES or SDS Permit?		
Owner/Operator Name: Kent Billman		Date Last Revised:	Registration Number:	
Version 9.0 Last Updated: 12/2/21				wq-f6-12
Manure Sources	Manure Source #1	Manure Source #2	Manure Source #3	Manure Source #4
Description of Manure Source Group sources with similar nutrient content if they have identical animal type, water usage, feed rations, and manure storage	Finish Hogs			
Livestock Information				
Predominate Animal Type (Contributing to Manure Source)	Swine- Grow/Finish (wet/dry feed)			
Average Animal Weight	135 lbs	Ibs	lbs	lbs
Animal Number	2,400			
Length of Time Livestock Spend In Facility Additional Animal Type (Contributing to Manure Source)	340 days/yr	days/yr	days/yr	days/yr
Average Animal Weight	lbs	lbs	lbs	lbs
Animal Number				
Length of Time Livestock Spend In Facility	days/yr	days/yr	days/yr	days/yr
Storage Information				
Storage Type	Underfloor Concrete Pit			
Capacity	1,100,000 gals			
Storage Length	12 months			
Application Methods				
Commercial Applicator (Yes/No or Name)	No			
Spreader Type	Towed Hose			
How Volume/Tonnage Determined per Load	Other			
How Application Rate is Calibrated	Flowmeter			
Manure Analysis - Existing facilities should			Vicinity of the second of the	
Sampling Frequency	Every Year			
Sampling Methods	Well Agitated Single Sample			
Date Last Analyzed	10/28/21			
Basis for N,P, & K Values Below	This Year's Sample			
Total N - (do not enter lab estimated availability)	45 lbs/1000 gal		1	
Total P ₂ O ₅ - (do not enter lab estimated availability)	29 lbs/1000 gal	, temperature (1997)		
Total K ₂ O - (do not enter lab estimated availability)	28 lbs/1000 gal			
Annual Generation - Existing facilities shou		May be seen as the		
Total Manure Produced per Year (Estimated)	655,684 gals			
Total Manure Produced per Year (Actual)	700,494 gals			
Annual N Produced	31,522 lbs	lbs	lbs	lbs
Annual P ₂ O ₅ Produced	20,314 lbs	lbs	lbs	Ibs
Annual K ₂ O Produced	19,614 lbs	lbs	lbs	lbs
		Average Bally(day)	Average Desta Value	
	Average Book Values	Average Book Values	Average Book Values	Average Book Values
	N 75	N D O		N
	P ₂ O ₅ 54	P ₂ O ₅	P ₂ O ₅	P ₂ O ₅
	K ₂ O 40	K ₂ O	K ₂ O	K ₂ O

General Field Information (Fields 1-35)



Sensitive Features (Identify on Aerial Photo or Sketch)							ch)			Soils	Informat	ion		I II CON		Winter						
<u>Unique</u> <u>Field ID</u>	eage		***Inse	rt a ch	neck m	ark by	double	e-click	ing the	appro	priate	cells*	**		st require	ed once ev	ery 4 yrs)	n?	Anticipated Manure Application Timing			on
Attach Aerial Photo or Map With Location Description (twp-rng-sec)	Field Acreage	Tile Intakes	Drainage Ditch	Lake, River, Stream	Intermittent Stream (If farmed call MPCA)	Wetland (non-farmed)	Coarse-Textured Soil (soil type ends in "sand")	Floodplain	Public Well Management Area	Shallow Bedrock	Sinkhole	Well, Mine, or Quarry	Other Conduit to Water	Year of Soil Test (red if outdated)	Phos Field	phorus (P) Average opm)	Organic Matter	Irrigation?	NOTE: NPDES & SDS permitted sites cannot apply liquid manure in the winter (unless emergency)	Distan from Fi to Wate	ce eld ers	Field Slope (%)
Example	80	~		***Yo	u mus	t doub	le-click	cells	to inse	rt a ch	eck m	ark***		2005	30	Olsen	Med/High	No	Late Fall	800	ft	3%
Strand	22			~												1		No	Early Fall			
Kvalong (strand)	210				~													No	Early Fall			
Haugen (strand)	60				~													No	Early Fall			
Vang Farm	58																	No	Early Fall			
Lystrom	53				~													No	Early Fall			
South Farm	45				1													No	Early Fall			
Bryans	55				~													No	Early Fall			
		1 1																				
			-						-			-	-							-		
	-												-									-
										-	-	_					-					
																					-	
	-								-													
		-			-		_															
							_															
		-																				
																	T 1					
		7.4																				
													1	-								
	-																					_
										-										1	-	_
														-						1	1	-
	-		-	_				-		-											-	
																				-	-	-
																						_
																					-	

Sensitive Features Management Worksheet



This worksheet identifies all allowable techniques that can be used to provide protection to sensitive features **as required** in Minnesota Rules and/or permit conditions. One of the following measures must be employed for the applicable sensitive feature. Any of the identified practices are acceptable.

Tile Intakes

- Option A Inject or incorporate within 24 hours and prior to rainfall within 300 ft, observe a 25 ft non-manured setback, and avoid long term soil P build-up
- Option B Inject or incorporate within 24 hours and prior to rainfall within 300 ft.
- Option C 35 ft grassed buffer
- Option D 100 ft setback with at least 16.5 ft as grassed buffer

Drainage Ditches

- Option A Inject or incorporate within 24 hours and prior to rainfall within 300 ft, observe a 25 ft non-manured setback, and avoid long term soil P build-up
- Option B 50 ft wide grassed buffer
- Option C 100 ft setback with at least 16.5 ft as grassed buffer
- Option D Protective Berm (prohibits runoff from entering the ditch)

Lakes, Rivers, and Streams

- Option A Inject or incorporate within 24 hours and prior to rainfall within 300 ft, observe a 25 ft non-manured setback, and avoid long term soil P build-up
- Option B 100 ft wide grassed buffer
- Option C 100 ft setback with at least 16.5 ft as grassed buffer

Intermittent Streams and/or Public Waters Wetlands (over 10 acres)

- Option A Inject or incorporate within 24 hours and prior to rainfall within 300 ft, observe a 25 ft non-manured setback, and avoid long term soil P build-up
- Option B 50 ft wide grassed buffer
- Option C 100 ft setback with at least 16.5 ft as grassed buffer

Wells, Mines, or Quarry

Option A - 50 ft setback - minimum (100 ft if NPDES permitted)

Sinkholes

- Option A Inject or incorporate within 24 hours and prior to rainfall upslope and within 300 ft and observe a 50 ft non-manured setback (100 ft non-manured setback for NPDES)
- Option B Berm that prevents runoff from entering the sinkhole

Application of Manure During the Summer Months (June, July, and August) - This also includes September for NPDES permitted sites

Option A - A cover crop will be planted on all fields that receive manure applications during June, July, and August

Other Conduits to Water

- Option A Inject or incorporate within 24 hours and prior to rainfall within 300 ft, observe a 25 ft non-manured setback, and avoid long term soil P build-up
- Option B 50 ft wide grassed buffer
- Option C 100 ft setback with at least 16.5 ft as grassed buffer
- Option D Protective Berm (prohibits runoff from entering the waters)

Early Fall Land Application - Unless otherwise required, this only applies to early fall manure application at NPDES or SDS permitted facilities

Option A - Fall Application onto fields that are dominated by coarse-textured soils shall be delayed until soil temperatures in the upper six (6) inches, are less than 50 degrees Fahrenheit, unless otherwise first approved by the MPCA.

Crop and Nutrient Planning Worksheet (Fields 1-35)



Cropping Year: September 1, 2022

to August 31, 2023

Crop Land Manager's Name:

Field Information	Cover crop in		Information on the land application	n records form	(N	utrients for	Last Year's Manure App (Nutrients for 2022 Crop) leave blank if none applied Nutrient Recommendations and Credit N (lb/ac) P2									
Field ID	Crop Grown to Utilize the Nutrients Applied 2023 Crop	Expected Yield (per acre) crop receiving nutrients	Crop Most Recently Harvested 2022 Crop	Crop Grown 2 Years Ago 2021 Crop	Last Year's Manure Test N	Animal Type of Manure Applied Last Year	Last Year's Application Rate (per acre) Typically 9/1/21 to 8/31/22	N Recommendation after 2022 crop credits	Legume-N Credit from the 2021 Crop	N Credit from Manure Applied to 2022 Crop	N Credit from Irrigation Water	N Needs after all credits	N Removal after all credits	P ₂ O ₅ Needs (based on soil test data)	P ₂ O ₅ Removal (based on crop uptake)	
Strand	Soybeans	65 bu	Corn	Soybeans					0				228	0	53	
Kvalong (strand)	Soybeans	65 bu	Corn	Soybeans					0		-	ļ	228	0	53	
Haugen (strand)	Corn	180 bu	Soybeans	Corn				150	0		-	150	-	0	61	
Vang Farm	Corn	180 bu	Soybeans	Corn				150	0		_	150	1	0	61	
Lystrom	Soybeans	70 bu	Corn	Soybeans					0	_	1-2	+	245	0	57	
South Farm	Corn	180 bu	Soybeans	Corn				150	0		-	150		0	61	
Bryans	Corn	180 bu	Alfalfa	Alfalfa				40	0		-	40	1	0	61	
										-		1			-	
									10		******	-				
											(TV				1	

Nutrient Application Planning Worksheet (Fields 1-25)

PPA	MINNESOTA POLLUTION
	CONTROL AGENCY

Manure Source Summary										
Source 1: Finish Hogs (45-29-28)	Source 5:	Source 9:								
Source 2:	Source 6:	Source 10:								
Source 3:	Source 7:	Source 11:								
Source 4:	Source 8:	Source 12:								

| I will transfer ownership of some of the manure.

													of some of the manure.						
Field Information Sur	mmary	Crops Grow	n Summary	Nutrients Needed to Meet Yield Goal				Manure Applicat (Nutrients for t	he 202	23 Crop)				ogen N/ac)				ohorus O₅/ac)	
Field ID	Acres After Setbacks	Crop Grown to Utilize the Nutrients Applied	Crop Most Recently Harvested	afte nutrien crop a	s and ma	for previous anure ns	ource (1-	Method of Application and Incorporation NPDES/SDS permitted sites cannot apply liquid	iving Manure split the field)	7	ion Rate per acre)	N from Manure (Available this year)	Fert Appli (lbs/	otal ilizer cation acre) publication	Excess Available N (negative for deficiency)	P from Manure (Available this year)	Fert Appli (lbs/	otal cilizer cation (acre) ptuemelddns	in Excess of Removal (negative for deficiency)
	Acre	2023 Crop	2022 Crop	Nitrogen Needs	Nitrogen (Removal)	Phosphorus (Needs)	(Needs)	manure in the winter (unless emergency)	Acres Rece (reduce to	based on Nitrogen	max used if blank	ZE	Starter	Supple	Exc (nega	₽ §	Starter	Supple	P in E
Strand	22	Soybeans	Corn		228	0			1000						-228				-53
Kvalong (strand)	290	Soybeans	Corn		228	0									-228				-53
Haugen (strand)	60	Corn	Soybeans	150		0	1	Sweep Injection	60	4,444	4000	135	0	0	-15	93	0	0	32
Vang Farm	58	Corn	Soybeans	150		0	1	Sweep Injection	58	4,444	4000	135	0	0	-15	93	0	0	32
Lystrom	53	Soybeans	Corn		245	0									-245				-57
South Farm	45	Corn	Soybeans	150		0	1	Sweep Injection	45	4,444	4000	135	0	0	-15	93	0	0	32
Bryans	55	Corn	Alfalfa	40		0									-40				-61

Odors From Feedlots Setback Estimation Tool

Farm Name Billman 99% odor offset Zta

Address or County
Evaluator
Date 1/11/2022

Clear All

OFFSET Ver 2.0 University of Minnesota 021/2817

OFFSET
Annoyance-free
more than 99%

Source Edge to Nearest Neighbor (ft)
Source Edge to Property Line (ft)

14541.96 200

Building Sources

Building Type		Width (ft)	Length (ft)	# of Similar Sources	Total Area (sqft)	Control Technology	% air treated
Swine Finishing - deep pit	•	102	200	1	20400	None	
None	~				0	None	
None	~				0	None	
None	-				0	None	
None	-				0	None	
None	-				0	None	
None	~				0	Biofilter	

AREA SOURCES

Source Description		Shape		Width (ft) (or Dia)	Length (ft)	Area (sqft)	Control Technology		
Steel or concrete tank		Rectangle		102	200	20400	None		
None	-	Rectangle	-			0	None		
None	•	Rectangle	-			0	None		
None	-	Rectangle	-			0	None 🔻		
None	-	Rectangle				0	None		
None	-	Rectangle	-			0	None 🔻		
None	-	Rectangle	-			0	None		

Building Sour	ces
Add Source T	уре
Name of Source	
Odor Flux (ou/s/m2)	
H2S Flux (ug/s/m2)	
NH3 Flux (ug/s/m2)	
Documentation	
,	
Add a Control T	Technology
Add a Control T	Technology
The state of the s	Technology
Name of technology	echnology
Name of technology Odor reduction (%)	Technology
Name of technology Odor reduction (%) H2S reduction (%)	

Area Sources	
Add a Source	Гуре
Name of Source	
Odor Flux (ou/s/m2)	
H2S Flux (ug/s/m2)	
NH3 Flux (ug/s/m2)	
Documentation	
Documentation Add Control Tec	hnology
Add Control Tec	hnology
Add Control Tec Name of technology Odor reduction (%)	hnology
Add Control Tec Name of technology Odor reduction (%) H2S reduction (%)	hnology
Add Control Tec Name of technology Odor reduction (%)	hnology

OFFSET Summary and Results

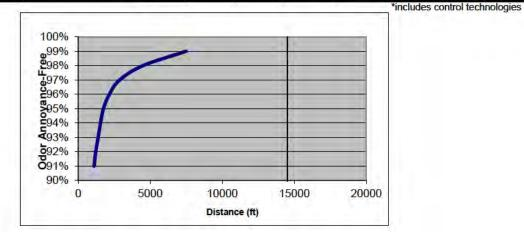
Farm Name
County
Goodhue County
Evaluator
Date
Billman 99% odor offset Zta
Goodhue County
K. Petit
1/11/2022

OFFSET Ver 2.0
University of Minnesota
1/21/2017

Source Characteristics Summary					Flux Ra	ites (with d	control tech	nology)	Source Er	nission Rate	25*
	Similar	Emit Area	Control Technology	Percent	Odor	OFFSET	H2S	Ammonia	Odor	H2S	Ammonia
	Sources	sq ft	Туре	Treated	ou/s/m2	OER	ug/s/m2	ug/s/m2	ou/s	ug/s	ug/s
Buildings											
Swine Finishing - deep pit	1	20400	None	0%	10.5	34.2	6.0	99.0	19910	11377	187723
Area Sources											
Steel or concrete tank	- 5	20400	None		30.0	28	38.0	194.0	56886	72055	367861
								7			
								1			
	-										

Site Emissions	1000
Total Site Area (ft2)	40,800
Total Odor Emission Factor (TOEF)	127
Total Site H2S Emissions (mg/s)	83
Total Site H2S Emission AVERAGE (lbs/day)	16
Total Site H2S Emission MAX (lbs/day)	32
Total Site H2S Emissions (tons/yr)	3
Total Site Ammonia Emissions (mg/s)	556
Total Site Ammonia Emission AVERAGE (lbs/day)	106
Total Site Ammonia Emissions MAX (lbs/day)	211
Total Site Ammonia Emissions (tons/yr)	19

Source Edge to Nearest Neighbor (ft)	14542
OFFSET Annoyance-free frequency	0%



Odors From Feedlots Setback Estimation Tool

Farm Name Billman Farms LLC

Address or County
Evaluator
Date Billman Farms LLC

Goodhue County Roscoe-15

K. Petit

12/7/2021

Clear All

OFFSET Ver 2.0
University of Minnesota
()2()28()7

OFFSET

OFFSET
Annoyance-free
94%

Source Edge to Nearest Neighbor (ft) 1469
Source Edge to Property Line (ft) 200

Building Sources

Building Type		Width (ft)	Length (ft)	# of Similar Sources	Total Area (sqft)	Control Technology	% air treated
Swine Finishing - deep pit	•	102	200	1	20400	None	
None	~				0	None	
None	~				0	None	
None	-				0	None	
None	-				0	None	
None	-				0	None	
None	~				0	Biofilter	

AREA SOURCES

Source Descript	tion	Shape		Width (ft) (or Dia)	Length (ft)	Area (sqft)	Control Technology
Steel or concrete tank	-	Rectangle	-	102	200	20400	None
None	-	Rectangle	-			0	None
None	-	Rectangle	-			0	None
None	-	Rectangle	-			0	None 🔻
None	-	Rectangle				0	None
None	-	Rectangle	-			0	None 🔻
None	-	Rectangle	-			0	None

Building Sour	ces
Add Source T	
Name of Source	
Odor Flux (ou/s/m2)	
H2S Flux (ug/s/m2)	
NH3 Flux (ug/s/m2)	
Documentation	4
Add a Control	echnology
Name of technology	echnology
	echnology
Name of technology	echnology
Name of technology Odor reduction (%)	echnology
Name of technology Odor reduction (%) H2S reduction (%)	

Area Sources	
Add a Source T	уре
Name of Source	
Odor Flux (ou/s/m2)	
H2S Flux (ug/s/m2)	
NH3 Flux (ug/s/m2)	
Documentation	
Add Control Tecl	hnology
Add Control Tecl	hnology
Name of technology Odor reduction (%)	hnology
Name of technology Odor reduction (%) H2S reduction (%)	hnology
Name of technology Odor reduction (%) H2S reduction (%) NH3 Reduction (%)	hnology
Name of technology Odor reduction (%) H2S reduction (%)	hnology

OFFSET Summary and Results

Farm Name
County
Goodhue County Roscoe-15
Evaluator
Date
Billman Farms LLC
Goodhue County Roscoe-15
K. Petit
12/7/2021

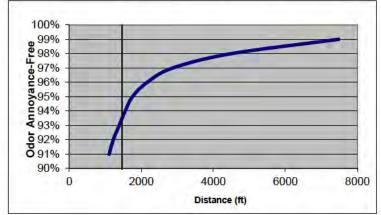


Source Characteristics Summa	ry				Flux Ra	tes (with o	control tech	nology)	Source Er	nission Rate	es*
	Similar	Emit Area	Control Technology	Percent	Odor	OFFSET	H2S	Ammonia	Odor	H2S	Ammonia
	Sources	sq ft	Туре	Treated	ou/s/m2	OER	ug/s/m2	ug/s/m2	ou/s	ug/s	ug/s
Buildings											
Swine Finishing - deep pit	1	20400	None	0%	10.5	34.2	6.0	99.0	19910	11377	187723
Area Sources	- 1	Same of the last	100							1000	la la vance
Steel or concrete tank		20400	None		30.0	28	38.0	194.0	56886	72055	367861

*includ	es con	trol tec	hno	logies
---------	--------	----------	-----	--------


Site Emissions	-
Total Site Area (ft2)	40,800
Total Odor Emission Factor (TOEF)	127
Total Site H2S Emissions (mg/s)	83
Total Site H2S Emission AVERAGE (lbs/day)	16
Total Site H2S Emission MAX (lbs/day)	32
Total Site H2S Emissions (tons/yr)	3
Total Site Ammonia Emissions (mg/s)	556
Total Site Ammonia Emission AVERAGE (lbs/day)	106
Total Site Ammonia Emissions MAX (lbs/day)	211
Total Site Ammonia Emissions (tons/yr)	19

Source Edge to Nearest Neighbor (ft)	1469
OFFSET Annoyance-free frequency	94%



Land Application Agreement For Receiving Manure on Cropland

of his/her land located in the	
The undersigned manure recipient agrees to manage or allow manure to be managed accordingly for the duration of this agreement on	00/50400
The undersigned manure recipient agrees to manage or allow manure to be managed accordingly for the duration of this agreement on	5992
managed accordingly for the duration of this agreement on	Date:
Township of Rosest County. Please attach a map with fields identified. The manure spreading agreement is good until: 100 expiration Is the recipient also receiving manure from another producer? If receiving manure from another producer, please list the number and types of livestock.	
Please attach a map with fields identified. The manure spreading agreement is good until: expiration Is the recipient also receiving manure from another producer? If receiving manure from another producer, please list the number and types of livestock.	one quarter of 28 section
The manure spreading agreement is good until: expiration Is the recipient also receiving manure from another producer? If receiving manure from another producer, please list the number and types of livestock	County.
Is the recipient also receiving manure from another producer?	
If receiving manure from another producer, please list the number and types of livestock.	il: no expiration
livestock.	nother producer?
	lease list the number and types of
Name of manure recipient: Ann pro2 Ag Suc LLC	Ag Suc LLC
Address: 14050 7907 57	
City, State, Zip: Ping, Island Mn. 55963	Mn 55963
Signature: Mattern MgR. Date: 12-21	Date: 12-21-21



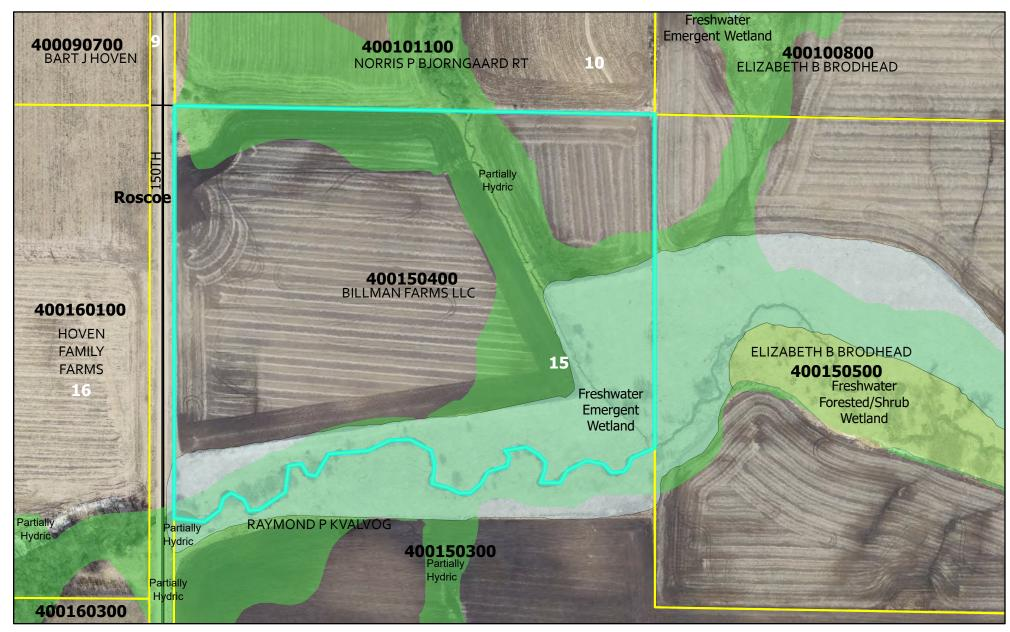
880 FRoscoe Sec 28 South Farm



Land Application Agreement For Receiving Manure on Cropland

Participant:Rev	it Billma	in		
Address of Feedlot Facil	lity: parcel	# 400150400		
City, State, Zip: Zum	onota, Mu	55992		
Signature:			Date:	
The undersigned manure managed accordingly for of his/her land located in	r the duration of the SE	this agreement on one quarter of	60+100+ 210 15	_ acres
Please attach a map with			, and the second	
The manure spreading ag			ration	
Is the recipient also recei	ving manure fro	om another produce	er?	
If receiving manure from livestock.	another produc	er, please list the n	umber and type	s of
Name of manure recipier Address: <u>1405</u> 0	490th 5	7.		
City, State, Zip:	ne Islan	UO, MN. 3	5963	
City, State, Zip:	efn, mg	R.	Date: 12-	-21-21








Billman Farms LLC (PIN 400150400) Roscoe Township, Section 15





SUBSURFACE SOIL LOG

PROJECT: Kent Billman	BORING NO:	1	_
PROJECT NO: 21-113	DATE DRILLED:	10/8/2021	

CLASSIFIED BY: Travis Anderson

DRILLED BY: Contractor

ProAg Engineering, Inc. 77402 Highway 71 P.O. Box 181 Jackson, MN 56143 (507-849-7200)

ELEVATION (USGS)	DEPTH BELOW SURFACE	SOIL DESCRIPTION	USCS Symbol
1177.4 GRADE			-
1180.0 PROPOSED	0	(TOPSOIL) DARK BROWN SILTY CLAY LOAM	CL
BOTTOM OF PIT	2	BROWN SILTY CLAY LOAM, MEDIUM CONSISTENCY	CL
	4		
~NO GROUNDWATER MEASURED, HOLE WAS DRY	6	(GLACIAL TILL) BROWNISH YELLOW CLAY LOAM, TRACE Fe CONCRETIONS, MASSIVE,	011
10/8/2021	8	STIFF CONSISTENCY	СН
	10		
	12	(GLACIAL TILL) BLUE CLAY LOAM, MASSIVE, STIFF CONSISTENCY	СН
	14		
	16		
1159.4 BOTTOM	18		
OF TEST HOLE	20	*TEST HOLE DUG & FILLED BY EXCAVATOR TO PREVENT VERTICAL GROUNDWATER TRANSPORT, PER MN RULES*	
		*SOILS ARE SUITABLE FOR PROPOSED PIT FOUNDATION	
	24	**PERIMETER TILE REQUIRED**	
	26		
	28		
	30		
	32		

SUBSURFACE SOIL LOG

PROJECT: Kent Billman	BORING NO: 2
PROJECT NO: 21-113	DATE DRILLED: 10/8/2021
DRILLED BY: Contractor	ProAg Engineering, Inc.
CLASSIFIED BY: Travis Anderson	77402 Highway 71 P.O. Box 181 Jackson, MN 56143 (507-849-7200)

	ELEVATION (USGS)		DEPTH BELOW SURFACE	SOIL DESCRIPTION			
1184.8	GRADE						
		0		(TOPSOIL) DARK BROWN SILTY CLAY LOAM	CL		
				BROWN SILTY CLAY LOAM, MOIST			
		2		MEDIUM CONSISTENCY	CL		
					CL		
1180.0	PROPOSED	4		\\\\\\\\\\\\\\\\\\\\\\\\\\\\\\\\\\\\\\			
	BOTTOM OF PIT						
		6	-	SAND POCKET, BROWNISH YELLOW MEDIUM	SM		
	GROUNDWATER			SAND, TRACE COBBLE STONE, MOIST			
MEASURE	D, HOLE WAS DRY	8		(GLACIAL TILL)			
	10/8/2021	0		BROWNISH YELLOW CLAY LOAM, TRACE Fe CONCRETIONS, MASSIVE,	СН		
				VERY STIFF CONSISTENCY	OH		
		10					
				(GLACIAL TILL)			
		12		BLUE CLAY LOAM,	2		
			-	MASSIVE, STIFF CONSISTENCY	СН		
		14					
		17					
		16					
1166.8	воттом	18					
	OF TEST HOLE			*TEST HOLE DUG & FILLED BY EXCAVATOR TO			
		555		PREVENT VERTICAL GROUNDWATER			
		20		TRANSPORT, PER MN RULES*			
				*SOILS ARE SUITABLE FOR			
		22		PROPOSED PIT FOUNDATION			
				THE COLD IT I CONDATION			
			,	**PERIMETER TILE REQUIRED**			
		24 -					
		00					
		26 -	-				
				AT .			
		28 -	-	.1			
		-					
				100			
		30 -	-				
		32 -					

SUBSURFACE SOIL LOG

PROJECT: Kent Billman	BORING NO:	3
PROJECT NO: 21-113	DATE DRILLED:	10/8/2021

DRILLED BY: Contractor

CLASSIFIED BY: Travis Anderson

ProAg Engineering, Inc. 77402 Highway 71 P.O. Box 181 Jackson, MN 56143 (507-849-7200)

ELEVATION (USGS)	DEPTH BELOW SURFACE	SOIL DESCRIPTION	USCS Symbo
1184.4 GRADE			
	0	(TOPSOIL) DARK BROWN SILTY CLAY LOAM	CL
		BROWN SILTY CLAY LOAM, FEW FE	CL
	2	CONCRETIONS, MOIST, MEDIUM CONSISTENCY	
		GRAY SILTY CLAY LOAM, FEW Fe	
1180.0 PROPOSED		CONCRETIONS, MOIST,	CL
BOTTOM OF PIT	4	SOFT CONSISTENCY	
		BROWNISH YELLOW MEDIUM SAND,	
		WET	SC
1177.4 MEASURED	6		
GROUNDWATER ON 10/8/21		BROWNISH SANDY CLAY LOAM,	
CHOOMBWATER ON 10/0/21	8	MOIST, MEDIUM CONSISTENCY	
		more, medicin contain renot	CL
	0.0		-
	10		
		(GLACIAL TILL)	
	12	BLUE CLAY LOAM,	
		MASSIVE, STIFF CONSISTENCY	CH
	14		
1166.8 BOTTOM	16		
OF TEST HOLE		*TEST HOLE DUG & FILLED BY EXCAVATOR TO	
		PREVENT VERTICAL GROUNDWATER	
	18	TRANSPORT, PER MN RULES*	
		*SOILS ARE SUITABLE FOR	
	20	PROPOSED PIT FOUNDATION	
		PERIMETER TILE REQUIRED	
	22		
	24		
	24		
		"	
	26		
		1	
	28	1	
	_ [] [] []		
	30		
	:: H		
	32		

SUBSURFACE SOIL LOG

PROJECT: Kent Billman	BORING NO: 4
PROJECT NO: 21-113	DATE DRILLED: 10/8/2021
DRILLED BY: Contractor	ProAg Engineering, Inc.
	77402 Highway 71 P.O. Box 181
CLASSIFIED BY: Travis Anderson	Jackson, MN 56143 (507-849-7200)


ELEVATION (USGS)	DEPTH BELOW SURFACE	SOIL DESCRIPTION	USCS Symbo
1187.1 GRADE	-	W 11 6 7 7 7 7 7 7 7 7 7 7 7 7 7 7 7 7 7	
	2	(TOPSOIL) DARK BROWN SILTY CLAY LOAM BROWN SILTY CLAY LOAM, MOIST MEDIUM CONSISTENCY	CL
	4		OL.
	6		
1180.0 PROPOSED BOTTOM OF PIT		(GLACIAL TILL)	
BOTTOM OF PIT	8	BROWNISH YELLOW CLAY LOAM, TRACE Fe CONCRETIONS, MASSIVE,	
		VERY STIFF CONSISTENCY	СН
	10 1		
NO OPOUNDMATER	10		
~NO GROUNDWATER MEASURED, HOLE WAS DRY		(GLACIAL TILL)	
10/8/2021	12	BLUE CLAY LOAM,	
		MASSIVE, STIFF CONSISTENCY	СН
	14		
	16		
1169.1 BOTTOM _	18		
OF TEST HOLE		*TEST HOLE DUG & FILLED BY EXCAVATOR TO PREVENT VERTICAL GROUNDWATER TRANSPORT, PER MN RULES*	
		*SOILS ARE SUITABLE FOR PROPOSED PIT FOUNDATION	
		PERIMETER TILE REQUIRED	
	24		
	26		
	28		
	30		
	32		

SUBSURFACE SOIL LOG

	ODDOCITI MOE OCIE EOC		
PROJECT: Kent Billman	BORING NO:	5	_
PROJECT NO: 21-113	DATE DRILLED:	10/8/2021	
DRILLED BY: Contractor	ProAg Engineering Inc		

DRILLED BY: Contractor
ProAg Engineering, Inc.
77402 Highway 71 P.O. Box 181
CLASSIFIED BY: Travis Anderson
Jackson, MN 56143 (507-849-7200)

ELEVATION (USGS)	DEPTH BELOW SURFACE	SOIL DESCRIPTION			
1182.2 GRADE					
	0	(TOPSOIL) DARK BROWN SILTY CLAY LOAM	С		
1180.0 PROPOSED BOTTOM OF PIT	2	BROWN SILTY CLAY LOAM, MOIST MEDIUM CONSISTENCY	C		
	4				
	6	SAND POCKET, BROWNISH YELLOW MEDIUM SAND, TRACE COBBLE STONE, MOIST	SI		
~NO GROUNDWATER MEASURED, HOLE WAS DRY 10/8/2021	8	(GLACIAL TILL) BROWNISH YELLOW CLAY LOAM, TRACE Fe CONCRETIONS, MASSIVE, VERY STIFF CONSISTENCY	CI		
	10	VERT STIFF CONSISTENCT			
	12	(GLACIAL TILL) BLUE CLAY LOAM, MASSIVE, STIFF CONSISTENCY	CI		
	14				
	16				
1164.2 BOTTOM_	18				
OF TEST HOLE	20	*TEST HOLE DUG & FILLED BY EXCAVATOR TO PREVENT VERTICAL GROUNDWATER TRANSPORT, PER MN RULES*			
	22	*SOILS ARE SUITABLE FOR PROPOSED PIT FOUNDATION			
	24	**PERIMETER TILE REQUIRED**			
	26				
	28				
	30				
	32				



Goodhue County Land Use Management

Goodhue County Government Center | 509 West Fifth Street | Red Wing, Minnesota 55066

Lisa M. Hanni, L.S. Director

Building | Planning | Zoning Telephone: 651.385.3104 Fax: 651.385.3106

County Surveyor / Recorder

Environmental Health | Land Surveying | GIS Telephone: 651.385.3223

Fax: 651.385.3098

County Board To:

From: Land Use Management Meeting Date: April 5, 2022 Report date: March 28, 2022

CONSIDER: Request for IUP for a Utility-Scale Solar Energy System (SES)

Request for IUP, submitted by Sturgeon Garden LLC (Applicant) and Seth and Lisa Thomforde (Owners), for a Utility-Scale Photovoltaic Ground 1-Megawatt Solar Energy System occupying approximately 8 acres.

Application Information:

Applicant: Sturgeon Garden LLC (Applicant) and Seth and Lisa Thomforde (Owners)

Address of zoning request: TBD 230th AVE, Goodhue, MN 55027

Parcel(s): 33.026.0600

Abbreviated Legal: Part of the S ½ of the SE ¼ of Section 26 TWP 111 Range 15 in Goodhue

Township.

Township Information: Goodhue Township received the application materials from the applicant

and signed the acknowledgment form with no objections.

Zoning District: A-1 (Agricultural Protection District)

Attachments and links:

Applications and submitted project summary (excerpt of materials; full submittal available upon request)

Site Map(s)

March 21, 2022, Planning Commission DRAFT meeting minutes

Goodhue County Zoning Ordinance (GCZO):

http://www.co.goodhue.mn.us/DocumentCenter/View/2428

Background:

The Applicant has submitted an IUP request to construct and operate a 1 Megawatt (MW) photovoltaic (PV) utility-scale solar garden on approximately 8 acres of leased land located in Goodhue Township that is currently owned by Seth and Lisa Thomforde. The project would be developed in conjunction with the State of Minnesota Solar Garden program and Xcel Energy's Solar Rewards Community Program. The program allows developers to design, permit, own, and operate solar energy systems and sell the generated power directly to consumers. Upon completion, the Solar Garden would connect to Xcel Energy's distribution grid and generate up to 1 MW of energy annually over the next 35 years.

Per Goodhue County regulations, Solar Energy Systems (SES) that are the primary use of the land and are designed to primarily provide energy to off-site users or export to the wholesale market may be conditionally permitted as a "Utility-Scale SES" within the County's A-1 zoned districts.

Project Summary:

Property Information:

The approximately 8-acre site to be leased by the applicant is currently used for row-crop agriculture.

The nearest residence to the south is owned by Melanie Hinsch (Parcel 33.035.0100) and is located approximately 144-feet from the proposed facility. The nearest residence to the east is located 210-feet from the proposed facility and is owned by Michael Hinsch (PID 33.025.0600).

Adjacent land uses include row-crop agriculture and animal agriculture (feedlots) among medium-density residential uses.

 The property is surrounded by A-1 zoned properties. Section 26 and all neighboring sections of Goodhue Township are considered "full" for dwelling development.

Solar Array:

• The solar array is proposed to include 2,800 single-axis tracking panels installed in 40 rows. Steel-driven posts will hold up solar panels, reaching 11 feet above grade at the maximum configuration. The solar panels will be equipped with a silicone-based anti-glare coating.

The racking will be installed with piles that are anchored into the ground to an appropriate depth based on soil and geotechnical analysis.

The solar array will interconnect to the power grid via a concrete equipment pad in the northeast corner of the project area, facilitating connection to the existing Xcel Energy grid.

A 14-foot wide crushed aggregate access road will be provided to access the leased project area.
 The Applicant will need to work with Goodhue Township to permit the new access road onto 230th AVE. Emergency vehicle access appears adequate to service the facility.

A recorded ingress/egress easement is not required for the property given the site is to be leased and all land to be crossed to access the site will remain under common ownership.

A separate fire number will be required for the site.

 Once constructed, traffic to the site would be limited to periodic visits by maintenance and landscaping personnel to perform routine maintenance, in addition to any unplanned maintenance.

Landscaping/Drainage:

- The site slopes generally from northwest to southeast.
- Apart from the meter pad (typically less than 500 square feet), the entire area within the project boundary will be seeded with low-growth native prairie plants and a pollinator mix. Specific seed types are typically reviewed by Goodhue County SWCD during the building permit phase.
- The Applicant stated a wetland delineation will be performed in the spring of 2022, and the project area will decrease to 7 acres if a wetland is not present (the northern panel rows as shown on the proposal would be shifted east). The number of solar collectors and rows installed would not increase if shifted east. Chad Hildebrand, SWCD Water Planner has reviewed the site and stated:

"After review of the site, the area identified as a "Potential Wetland Area" appears to be on the upper part of the knob and at the beginning of the concentrated flow point. The plans that I reviewed showed the solar panels are outside of that area and silt fences are proposed to be installed to protect any erosion concerns. To properly determine if that area has wetland characteristics, would likely need to complete a site visit in the spring or have a private company complete a wetland delineation and submit an application for boundary/type determination."

- An erosion control/stormwater management plan is customarily submitted for administrative review at the time of building permit application. An NPDES (National Pollutant Discharge Elimination System) and SWPPP will be required for this project and will need to be submitted by the Applicant prior to building permit approval.
- A 7-foot tall agricultural fence will be constructed around the perimeter of the project area for visual screening and site security.
- The Applicants have also proposed to install landscape screening south and east of the array to minimize visual impact. Screening would consist of a single row of evergreen/coniferous trees.
- The landscape has a shallow northern slope which will require some light grading to allow for

proper solar panel mounting.

- Ample room exists on the property to fulfill GCZO off-street parking requirements.
- Construction is expected to begin in the spring of 2023 and would conclude the same year.
 Proposed construction hours are 7 AM 7 PM Monday through Friday.

Maintenance/Decommissioning:

- The project is subject to the issuance of a Building Permit and must be constructed according to applicable building code requirements. The project will be inspected by County Building Inspections Staff and the State Electrical Inspector. In addition, Planning and Zoning Staff will inspect the project upon completion to ensure conformance with applicable zoning requirements.
- Mowing will be limited and utilized only when necessary for routine maintenance and potential
 weed and shrub control. The maintenance plan for the project includes provisions to replace dead
 or dying trees used as screening.
- The Applicant has drafted a Decommissioning Agreement between Sturgeon Garden LLC and Seth and Lisa Thomforde. Upon the end of the project's useful life, decommissioning would occur within 60 days and include removal and recycling of all non-biodegradable equipment including concrete foundations, access roads, fencing, cables, and other ancillary facilities owned by the solar garden.

Per GCZO Article 19, the applicant may be required to provide a financial surety at up to 125% of the estimated decommissioning cost. The county has not typically exercised the right to financial assurance requirements for similar solar installations. The County Board should consider if the County should require financial assurance to cover anticipated decommissioning costs.

PAC Findings of Fact:

- The proposed Solar Garden does not appear injurious to the use and enjoyment of properties in the immediate vicinity for uses already permitted, nor would it substantially diminish and impair property values in the immediate vicinity. The use appears harmonious with the established uses in the vicinity.
- 2. The establishment of the proposed Solar Garden is not anticipated to impede the normal and orderly development and improvement of surrounding vacant property for uses predominant to the area. The use is proposed to meet all development standards of the Goodhue County Zoning Ordinance and it does not appear incompatible with adjacent land uses.
- 3. A review of the applicant's submitted project summary indicates adequate utilities, access roads, drainage, and other necessary facilities are available to accommodate the proposed use.
- 4. The submitted plans identify means to provide sufficient off-street parking and loading space to serve the proposed use and meet the Goodhue County Zoning Ordinance's parking requirements.
- 5. The submitted plans detail adequate measures to prevent or control offensive odor, fumes, dust, noise, and vibration so that none of these will constitute a nuisance.

PAC Recommendation:

The Planning Advisory Commission recommends the County Board

- adopt the staff report into the record;
- adopt the findings of fact;
- accept the application, testimony, exhibits, and other evidence presented into the record; and

APPROVE the request for an IUP, submitted by Sturgeon Garden LLC (Applicant) and Seth and Lisa Thomforde (Owners) for a Utility-Scale Photovoltaic Ground 1 Megawatt Solar Energy System (SES) occupying approximately 8 acres. Subject to the following conditions:

- 1. Activities shall be conducted according to submitted plans, specifications, and narrative unless modified by a condition of this IUP;
- 2. The project shall be decommissioned according to Article 19 Section 6 of the Goodhue County Zoning Ordinance and submitted plans;
- 3. A decommissioning agreement between the landowner and Sturgeon Garden LLC shall be

- maintained to ensure reclamation of the area;
- 4. LUM staff shall be notified by the landowner or solar company 30 days prior to ownership transfer or operator changes;
- 5. Applicants shall work with the Goodhue Soil and Water Conservation District to determine an appropriate seed mix for disturbed areas of the site and should submit "seed tags" to the Land Use Management department prior to final inspection;
- 6. A stormwater management and erosion control plan shall be submitted for administrative review as part of the Building Permit Application for the project;
- 7. Applicants shall obtain Building Permit approvals from the Goodhue County Land Use Management Department prior to establishing the use;
- 8. Compliance with Goodhue County Zoning Ordinance including, but not limited to, Article 19 Solar Energy Systems (SES) and Article 21 (Agricultural Protection District). The Applicant shall request a final inspection of the project for compliance with applicable zoning requirements upon completion of the project;
- 9. Compliance with all necessary State and Federal registrations, permits, licensing, and regulations; and
- 10. This IUP shall expire 35 years from the date of approval unless terminated prior to that date.

PLANNING COMMISSION GOODHUE COUNTY, MN March 21, 2022 MEETING MINUTES DRAFT

- adopt the findings of fact;
- accept the application, testimony, exhibits, and other evidence presented into the record;
 and

Recommend the County Board of Commissioners **APPROVE** the CUP request, submitted by Kent Billman (Applicant) on behalf of Billman Farms LLC (Owners), to establish a hog finishing Feedlot Outside of a Farmyard for up to 720 Animal Units and construction of an animal waste storage pit of up to 1,100,000 gallons.

Subject to the following conditions:

- 1. The Feedlot shall be constructed according to submitted plans, specifications, and narrative unless modified by a condition of this CUP;
- 2. Applicants shall obtain Building Permit approvals from the Goodhue County Land Use Management Department prior to establishing the use;
- 3. A stormwater management and erosion control plan shall be submitted for administrative review as part of the Building Permit Application for the project;
- 4. Compliance with Goodhue County Zoning Ordinance including, but not limited to, Article 21 (Agriculture Protection District) and Article 13 (Confined Feedlot Regulations); and
- 5. Compliance with all necessary State and Federal registrations, permits, licensing, and regulations.

Motion carried 7:0

PUBLIC HEARING: IUP Request for a Utility-Scale Solar Energy System (SES)

Request submitted by Sturgeon Garden LLC (Brendan Dillon, Applicant) and Seth & Lisa Thomforde (Owners) for a Utility-Scale Photovoltaic Ground 1-Megawatt Solar Energy System (SES) occupying approximately 8.0-acres. Parcel 33.026.0600. TBD 230th AVE Goodhue, MN 55027. The S ½ of the SE ¼ of Section 26 TWP 111 Range 15 in Goodhue Township. A-1 Zoned District.

Koberoski presented the staff report and attachments.

Commissioner Miller requested clarification of the agricultural fence construction.

Nate Bell (Applicant) replied that the agricultural fence would consist of wooden posts and steel mesh, as depicted on plans provided to the Board.

Chair Stark Opened the Public Hearing

No one spoke for or against the request

⁵After Chair Stark called three times for comments it was moved by Commissioner Stenerson and seconded by Commissioner Fox to close the Public Hearing.

Motion Carried 8:0

⁶It was moved by Commissioner Greseth and seconded by Commissioner Nystuen for the Planning Advisory Commission to:

PLANNING COMMISSION GOODHUE COUNTY, MN March 21, 2022 MEETING MINUTES DRAFT

- adopt the staff report into the record;
- adopt the findings of fact;
- accept the application, testimony, exhibits, and other evidence presented into the record; and Recommend that the County Board of Commissioners **APPROVE** the request for an IUP, submitted by Sturgeon Garden LLC (Applicant) and Seth and Lisa Thomforde (Owners) for a Utility-Scale Photovoltaic Ground 1 Megawatt Solar Energy System (SES) occupying approximately 8 acres.

Subject to the following conditions:

- 1. Activities shall be conducted according to submitted plans, specifications, and narrative unless modified by a condition of this IUP;
- 2. The project shall be decommissioned according to Article 19 Section 6 of the Goodhue County Zoning Ordinance and submitted plans;
- 3. A decommissioning agreement between the landowner and Sturgeon Garden LLC shall be maintained to ensure reclamation of the area;
- 4. LUM staff shall be notified by the landowner or solar company 30 days prior to ownership transfer or operator changes;
- 5. Applicants shall work with the Goodhue Soil and Water Conservation District to determine an appropriate seed mix for disturbed areas of the site and should submit "seed tags" to the Land Use Management department prior to final inspection;
- 6. A stormwater management and erosion control plan shall be submitted for administrative review as part of the Building Permit Application for the project;
- 7. Applicants shall obtain Building Permit approvals from the Goodhue County Land Use Management Department prior to establishing the use;
- 8. Compliance with Goodhue County Zoning Ordinance including, but not limited to, Article 19 Solar Energy Systems (SES) and Article 21 (Agricultural Protection District). The Applicant shall request a final inspection of the project for compliance with applicable zoning requirements upon completion of the project;
- 9. Compliance with all necessary State and Federal registrations, permits, licensing, and regulations; and
- 10. This IUP shall expire 35 years from the date of approval unless terminated prior to tha

Motion carried 8:0

PUBLIC HEARING: "Gesme Second Addition" Preliminary and Final Plat Review

Request submitted by David Rapp (Authorized Agent/Surveyor) on behalf of Keith and Roger Gesme (Owners) for Preliminary and Final Plat review of the proposed Gesme Second Addition Plat comprising approximately 547.5-acres. Parcels 28.006.0100, 28.006.2000, 28.005.0900, 28.125.0010, 28.005.1000, 28.005.1400, 28.008.0400, and 28.008.0500. 28170 HWY 20 BLVD Cannon Falls, MN 55009. Part of the E $\frac{1}{2}$ of Section 06 and Part of the W $\frac{1}{2}$ of Section 05 and Part of the NW $\frac{1}{4}$ of Section 08 all in Township 112 Range 17 Cannon Falls Township. A-3 Zoned District.

Pierret presented the staff report and attachments

Commissioner Stenerson asked the Applicant for their intentions behind splitting the property.

Roger Gesme (Applicant) replied that estate planning was the main motivation for splitting the

Permit#

Solar Energy System Application

	9, -,		pphoati	.		
Owner/Applica						
PROPERTY OWNER						
Seth & Lisa Th	COLUMN TOTAL					
PROPERTY OWNER						
40133 County	4 Blvd, Good	hue, MN 5502	27	EMAIL:		
				EMAIL.		
APPLICANT OR AUT	THORIZED AGENT'S	NAME:				
Sturgeon Gar	den LLC				Sa	me as Above 🗌
APPLICANT'S ADDE	RESS:			TELEPHONE:		
2836 Lyndale	Ave S #132,	Minneapolis, I	MN 5	1		
			•	EMAIL:		
Location and	Classification					
STREET ADDRESS	OF PROJECT:				PARC	
Intersection o	f 230th Ave &	390th St, G			3302606	00
LEGAL DESCRIPTION						Attached [
S1/2 of the SI	E1/4 of S26, T	111N, R15W				
s. Supporting in	nformation					
	R COLLECTORS TO	BE INSTALLED			TOTAL SIZE O	F PROJECT
~2,700 arrang			king		1 MW	
DESCRIBE METHO	D OF CONNECTING	THE ARRAY TO A BI	UILDING OR SUBST	ATION		-
					Attach signed interconnecti-	on agreement L
4. Applicant's A	Affidavit					
Under penalty	of periury the follo	owing declarations	are made:			
1. The unders	signed is the owner nation presented is	r or authorized ag	ent of the owner	of this property	<i>'</i> .	
 The inform Other inform 	rmation or applica	tions may be requi	ired.	nomicage.		2
	2011	7/17		- 1-1	ate: 2/23	123
Signature:	1/12/1	PVC		Da	ate:	100
Print name: Br	. A.,					
			- 0		-	
County Section	Total Control of the	and or in min	n	4	Date	
SES Application	SES Zoning Permit: \$200	SES CUP/IUP: \$1000	Receipt Number	er	Date	
Fee:	Permit: \$200	\$1000				
Building permit #:						
Shoreland	Lake/Stream Nat	ne		Zo	ning District	-
	THE PERSON NAMED IN					
Conditions:						
Zanina Admin	ictrator Signati	IFO				

GOODHUE COUNTY CONDITIONAL/INTERIM USE PERMIT APPLICATION

Parcel #							Permit#	
PROPERTY OWNER INFORM	ATION							
Last Name Thomforde		First Seth & Lisa Email:						
Street Address 40122 County	4 Blvd	l					Phone	
^{City} Goodhue	State MN Zip 55027 Attach Lega					al Description a	s Exhibit "A" 🗖	
Authorized Agent Sturgeon Garden LLC Pho								
Mailing Address of Landowner: 40122 County 4 Blvd, Goodhue, MN 55027								
Mailing Address of Agent: 2836 Lynd	iale Ave S	#132, Mi	nneapo	olis, MN 55408				
PROJECT INFORMATION								
Site Address (if different than above	e): Inters	section	of 2	30th Ave & 3	90th	St,	Goodhue,	MN
Lot Size				applicable) 7 ac				
What is the conditional/interim use p	permit req	uest for?	Com	munity Solar (Garde	en		
Written justification for request inclu							ng nearby land	uses will be minimized
Approximate 7-acre Commun program. The site will be 1MV row of trees on the East and S neighboring landowners.	W AC in	size. T	here a	are no anticipate	d con	ıflidts	s with existing	ng nearby land uses. A
DISCLAIMER AND PROPERT	Y OWNI	ER SIGN	NATUI	RE				
I hereby swear and affirm that the i acknowledge that this application is in applying for this variance is inacc property in the above mentioned ma	rendered arurate or u	invalid aı	nd voia	d should the County	deten	mine t	hat information	n supplied by me, the applicant
Signature of Landowner:							Date	
Signature of Agent Authorized by Ag	gent: Stu	rgeon	Gard	den LLC				
TOWNSHIP INFORMATION				ning Permit Attache	ed?		If no please ha	ve township complete below:
By signing this form, the Towns this application indicate the Tow							t stated abov	e. In no way does signing
Signature				Title				Date
Comments:								
COUNTY SECTION COUN	NTY FEE	\$ <u>350</u>		RECEIPT #		_ DA	TE PAID	
Applicant requests a CUP/IUP pursu	ant to Art	icle	Section	n Subdivision		of the	Goodhue Coun	ty Zoning Ordinance
What is the formal wording of the re	equest?							
Shoreland Lake/Stream N	ame					Zon	ing District	
Date Received D	ate of Pul	olic Hearir	ng	DNF	R Notic	ce	City Notic	e
Action Taken:Approve	_ Deny	Condition	ns:					

GOODHUE COUNTY CONDITIONAL/INTERIM USE PERMIT APPLICATION

PROJECT SUMMARY

Please provide answers to the following questions in the spaces below. If additional space is needed, you may provide an attached document.

1. Description of purpose and planned scope of operations (including retail/wholesale activities). Approximate 7-acre Community Solar Garden in accordance with Xcel Energy's Solar Rewards Community program. The site will be 1MW AC in size.
2. Planned use of existing buildings and proposed new structures associated with the proposal. New structures will include ~ 2,700 solar panels arranged on ground-mounted racking.
3. Proposed number of non-resident employees. Please see proposal.
4. Proposed hours of operation (time of day, days of the week, time of year) including special events not within the normal operating schedule. Continuous operation.
5. Planned maximum capacity/occupancy. NA
6. Traffic generation and congestion, loading and unloading areas, and site access. During operation, an expected 3-6 visits will be made annually During construction an expected 5-10 personal vehicles for workers, along with 1-2 trucks bringing in
7. Off-street parking provisions (number of spaces, location, and surface materials). All parking will happen within the project area on the property.
8. Proposed solid waste disposal provisions. The solar project will create no general waste long term. During construction a dumpster will be maintained within the site for general waste and
garbage. Site will be walked routinely to keep the site free of debris.
9. Proposed sanitary sewage disposal systems, potable water systems, and utility services. The project will not generate any sewage.

10. Existing and proposed exterior lighting. Please see proposal.
Please see proposal.
11. Existing and proposed exterior signage. Signage will be present at the exterior of the project.
12. Existing and proposed exterior storage. NA
13. Proposed safety and security measures. A fence will surround the project to deter people and animals from entry.
14. Adequacy of accessibility for emergency services to the site. The project will be given an E911 address and will have adequate accessibility via the access road to be put in by the project.
15. Potential for generation of noise, odor, or dust and proposed mitigation measures. The project will not create any noise, odor, or dust.
16. Anticipated landscaping, grading, excavation, filling, and vegetation removal activities. Please see proposal.
17. Existing and proposed surface-water drainage provisions. Please see proposal.NA
18. Description of food and liquor preparation, serving, and handling provisions.
19. Provide any other such information you feel is essential to the review of your proposal. Please see proposal.

TOWNSHIP ZONING APPLICATION

TOWNSHIP NAME Goodhua Township

APPLICANT	INFORMATION									
Last Name Tho	Last Name Thomforde		First Seth and Lisa			M.I.				
Street Address 40133 County 4 Blvd			State MN			Phone				
CityGoodhue						^{ZIP} 55027				
Email Addres										
Township 26				Section			15W			
	PROJECT INFORMATION									
Site Address In	tersection of 23	Oth Ave & 39	90th S	, Go	odhue, N	ΛN				
Zoning District	A-1	Lot Size	Structure Dimension			nensions				
Type of Project	Solar Garden		Proposed Use 1 MW Solar Garden							
Structure Type Solar Garden Replacement?			A D 250 250 15052							
			Conditional Use Permit #							
Name of Prop	ame of Property Owner: Seth & Lisa Thornforde									
DISCLAIMER	SCLAIMER AND SIGNATURE									
I hereby apply for a zoning permit and I acknowledge that the information above is complete and accurate, that the work will be in conformance with the ordinances and codes of Goodhue County. The applicant also understands by signing this application he / she could be held responsible as representative of this project for any violation of compliance with all applicable laws and ordinances of Goodhue County. This permit may be suspended or revoked if the permit has been issued in error or on the basis of incorrect information supplied or in violation of any ordinance or regulation of Goodhue County. All provisions of law and ordinances governing this type of work will be complied with whether specified herein or not										
Complied with A	Signature 6			Dat	Date 2/15/22					
Karley Cond	1/2			OWNSHIP APPROVALS						
Signature /	APPROVALS									
Signature TOWNSHIP I hereby certify		thorized to act on structed as indicat	the behal	f of the	Township B	oard, and the s	tructure and use will meet all			
Signature TOWNSHIP I hereby certify	by signing that I am au	thorized to act on structed as indicat	the behal		_	oard, and the s	pate 72 6 1 5 ,22			

Receipt Number

Application fee

Conditional Use Permit Sturgeon Garden LLC Section 26 Township 111 Range 015

OVERVIEW

Sturgeon Garden LLC submits this application for a Conditional Use Permit (CUP) to the Goodhue County Planning Commission for a 1MW Utility Scale Solar Energy System under Goodhue County Zoning Ordinance Article 19 Solar Energy System (SES) Regulations. The project site plan, planting plan, and additional supplemental information is included in this submission.

As part of Xcel Energy's Solar*Rewards Community Program, Sturgeon Garden LLC will consist of approximately 2,800 panels on roughly 8 acres of land. The Community Solar Garden (solar farm) will have a useful life of 35+ years. Once operating, this project will deliver over 2,000MWh of clean, local energy annually to the surrounding community with only the sun as feedstock.

The solar farm consists of steel driven posts embedded in the ground, with solar modules attached to the top of the posts, tracking the sun east to west throughout the day, sitting approximately 11-ft off the ground at the highest point. This project utilizes silicon based solar panels which have an anti-glare coating. There are no hazardous materials in the system, and no noise other than typical transformer humming would be present within the fence. We have proposed to enclose the system with a 7-foot-tall agricultural fence to not only minimize the visual impact but also restrict access to the system from unqualified personnel. The cover crop inside the footprint of the system will be a combination of low growth native prairie plants_and a seed mix that promotes pollinator friendly habitats consistent with MN Stat. 216B.1642 as required.

3rd Party Engineering has been commissioned to perform wetland, hydrology, historical, ecological and an environmental survey to ensure the site is suitable for development. Construction is targeted for the early spring of 2023 and will conclude in the same year. Proposed working times would be between the hours of 7am-7pm on Monday thru Friday. Weekend work may take place if there are significant project delays due to weather. These hours are flexible and we intend to work with the community to control noise and disturbance. A more detailed construction schedule can be made available to the county as needed.

An Operations and Maintenance contractor will be hired by Sturgeon Garden LLC. This team would consist of an electrician, as well as, a groundskeeper to ensure the system is operating safely and the landscaping is properly maintained. Each would independently visit 3-6 visits a year depending on necessity. While onsite, the technician mows, manages vegetation, and verifies storm water management is properly working. A Maintenance Plan is included for more detail.

Interconnection

The solar farm is positioned favorably for interconnection to the Xcel grid. The access road will connect to 230th St, and the project will interconnect with existing Xcel overhead distribution lines and poles off 230th Ave. Three new poles will be added for interconnection as shown on the site plan, with the remainder of the collection line being underground. The 1 MW system will connect to the WEL021 feeder line for the Wells Creek Substation. Sturgeon

Conditional Use Permit Sturgeon Garden LLC

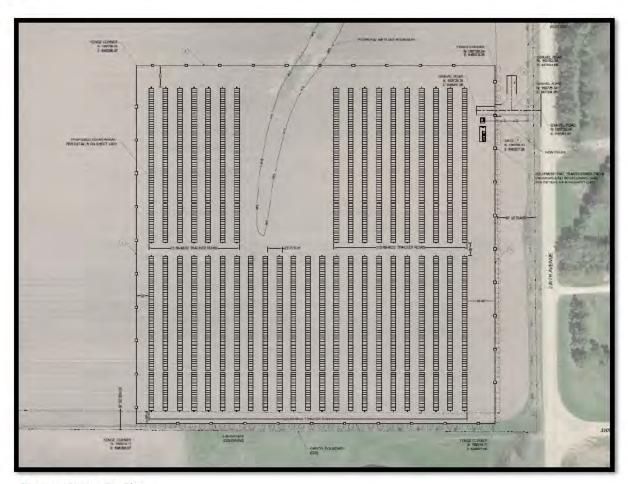
Garden LLC has a completed Facility Study and will have an Interconnection Agreement with Xcel Energy in early March 2023. The project has interconnection feasibility and we have included the confirmation of capacity at the Wells Creek substation.

Wetland Delineation

The solar farm has completed a desktop delineation review, which has been included in the site plan. There is a potential wetland within the fenced area, which will be delineated in the spring. We have adjusted our design to accommodate this in the event it is indeed a wetland. In the event it is not a wetland, the space would be used and the project area would shrink on the western portion. In either scenario, the solar farm will meet all requirements of the Wetland Conservation Act and Goodhue County SWCD.

Grading, Drainage, and Erosion Management

The site plan set includes and Erosion & Sediment Control and Grading and Erosion Control Plan. A SWPPP and Grading plan will be submitted with the plan set for the Building Permit and will comply with Goodhue County Zoning Standards. This site has a shallow northern slope to it which will require some light grading to allow for the proper mounting of the solar panels.



Sturgeon Garden Site Plan

Conditional Use Permit Sturgeon Garden LLC

Visual Analysis

Sturgeon Garden LLC has competed a visual analysis of the site and considered mitigations to visual impacts. We will use of vegetative screening and agricultural fence, and believe the project has mitigated visual impacts to remain compatible with the agricultural surrounding. Sturgeon Garden LLC will also be adhering to all required setbacks.

Decommissioning

Sturgeon Garden LLC commits to both our land owners and permitting authorities that we will decommission and restore the site at the end of the system's serviceable life or if the system becomes a discontinued use. The project owner will be responsible for all costs associated with decommissioning as outlined in the land owner lease agreement.

All equipment will be removed within one (1) year from the day the system is no longer in service or discontinued. A system shall be considered out of service at the end of the solar farm's useful life (35 years) unless a plan is submitted to the Goodhue County Board of Commissioners outlining the steps and the schedule for repowering the system.

Once initiated, decommissioning will occur within a period of sixty (60) days. Removal of modules, inverters, wiring, electrical equipment, racking and foundations, fencing, underground wires and conduit and concrete pads will be removed and recycled or disposed of in a suitable manner. After all equipment is removed, the Project site will be restored to a condition comparable to its pre-construction use if the Project site will once again be used for agricultural. If holes are created when infrastructure is removed, they will be back-filled and covered with topsoil. Unless requested otherwise, permanent access roads constructed on the Project will be removed.

Future use may determine the decommissioning scope. It may be advantageous to maintain roads, drainage features, and transmission facilities. Therefore, the plan will be updated regularly as understanding of removal costs and the equipment's residual value evolves over time.

Please see attached the Decommissioning Scope.

MAINTENANCE PLAN

Sturgeon Garden LLC will have a long-term maintenance plan to ensure safety, reliable operation, and production of the system. Monitoring and metering equipment installed on site will alert the maintenance team of any system issues. Maintenance teams are required to have proper safety plans and equipment in place to perform all work. Details of the plan are finalized at construction once final system design is complete. The final plan for the site can be requested at any time after construction. Maintenance of systems can be broadly defined in two buckets:

Preventative Maintenance

The following items are performed on a routine basis.

Conditional Use Permit Sturgeon Garden LLC

- Mechanical verification one to two times per year a technician visits the site. While on site the technician checks bolts and piers for any loosening or corrosion. When an issue is discovered a set of corrective actions is defined, executed and a full report is logged.
- Electrical one to two times per year a technician visits the site. While on site
 the technician checks the major electrical components (panels, inverters, safety
 switches) and connections to ensure proper working order. When an issue is
 discovered a set of corrective actions is defined, executed and a full report is
 logged.
- Landscape Maintenance three to six times per year a technician visits the site. While onsite, the technician mows, manages vegetation, removes weeds, replaces plants as needed, and verifies storm water management is properly working.

Reactive Maintenance

Monitoring equipment and preventative maintenance are used to identify potential system safety and performance issues. Once an issue is identified a technician is assigned to the issue and corrective actions are executed.



1MW CSG in Pope County

Conditional Use Permit Sturgeon Garden LLC

Table 2 - List of Commonly Performed Operations and Maintenance Activities

Item	Activity
Monitoring	On-going tracking and verification of system performance, weather and equipment alerts.
Grounds Keeping	Manage all vegetation including mowing. Maintain all vegetative screening.
Solar Module Inspection	Inspect for cracks and general damage. Inspect for dirt, vegetation and other potential shading issues. Perform electrical checks for proper performance characteristics. Cleaning will utilize only water from a sprinkler/hose head.
Racking & Mounting Inspection	Inspect for damage, corrosion and loose connections.
Inverter Inspection & Maintenance	Inspect for corrosion and general damage. Confirm proper ventilation and environmental seals. Inspect all electrical connections and wires coming into and out of the units. Complete manufacturer recommended maintenance activities.
DC Electrical Inspection	Inspect DC runs from solar panels to inverters for damaged/loose wires and debris.
AC Electrical Inspection	Inspect AC runs from inverter to switchgear for damage/loose wires and debris.
Switchgear Inspection	Inspect switches for proper functionality. Inspect connections for appropriate torque. Inspect latches and environmental seals.
Monitoring Inspection	Inspect existing monitoring systems for functionality. Complete manufacturer recommended maintenance activities.
System Repair	Perform all necessary work as determined by inspections.
Warranty Administration	Administer defective components and file warranty claims.

STURGEON GARDEN LLC - DECOMMISSIONING PLAN

A. Timeline

The decommissioning will occur at the end of the photovoltaic system's useful life or when the system has not been in use for twelve (12) consecutive months. Decommissioning is estimated to take two to three weeks to complete and the decommissioning crew will ensure that all equipment is recycled or disposed of properly.

B. Shutdown/Disconnection

Shut down system at all disconnect points (disconnect switch within fence and disconnect at switch gear).

NOTE: Per contract, utility has the ability to disconnect solar array from the utility's power grid for emergency purposes.

C. Removal and Disposal of Site Components

The removal and disposal details of the site components are found below. All removal and disposal of equipment shall meet the requirements of the Goodhue County's solid waste requirements.

- •Modules: Modules inspected for physical damage, tested for functionality, and removed from racking. Functioning modules packed and stored for reuse (functioning modules may produce power for another 25 years or more). Non-functioning modules packed and palletized and sent to the manufacturer or a third party for recycling.
- Racking: Racking uninstalled, sorted, and sent to metal recycling facility.
- Poles: Steel poles removed and sent to a recycling facility. Holes backfilled.
- •Wire: All wire sent to facility for proper disposal and recycling.
- •Conduit: Above-ground conduit disassembled onsite and sent to recycling facility.
- •Junction boxes, combiner boxes, external disconnect boxes, etc.: Sent to electronics recycler.
- •Inverter(s): Sent to manufacturer and/ or electronics recycler. Functioning parts can be reused.
- •Concrete pad(s): Sent to concrete recycler.
- •Fence: Sent to metal recycling facility.
- **Computers, monitors, hard drives, and other components:** Sent to

electronics recycler. Functioning parts can be reused.

D. Restoration/Reclamation of Site

After all equipment is removed the site will be restored to its pre-installation status. Holes created by poles, concrete pads, and other equipment will be filled in with soil to existing conditions and seeded. This will include the re-vegetation of the sit e.

AGREED and ACCEPTED,	
Sturgeon Garden LLC	
Date:	
Ву:	
Name:	
Title:	

- SEEDING). 3. PERMITTEES MUST STABILIZE ALL EXPOSED SOIL AREAS, INCLUDING STOCKPILES, STABILIZATION MUST BE INITIATED IMMEDIATELY TO LIMIT SOIL EROSION WHEN CONSTRUCTION ACTIVITY HAS PERMANENTLY OR TEMPORARILY CEASED ON ANY PORTION OF THE SITE AND WILL NOT RESUME FOR A PERIOD EXCEEDING 14 CALENDAR DAYS. STABILIZATION MUST BE COMPLETED NO LATER THAN 14 DAYS AFTER THE CONSTRUCTION ACTIVITY HAS CEASED. STABILIZATION IS NOT REQUIRED ON CONSTRUCTION BASE COMPONENTS OR ROADS, PARKING LOTS AND SIMILAR SURFACES. STABILIZATION IS NOT REQUIRED ON TEMPORARY STOCKPILES WITHOUT SIGNIFICANT SILT, CLAY OR ORGANIC COMPONENTS (E.G. CLEAN AGGREGATE STOCKPILES, DEMOLITION CONCRETE STOCKPILES, SAND STOCKPILES) BUT MUST PROVIDE SEDIMENT CONTROLS AT THE BASE OF THE
- 4. FOR PUBLIC WATERS DURING SPECIFIED FISH SPAWNING TIME FRAMES, PERMITTEES MUST COMPLETE STABILIZATION OF ALL EXPOSED SOIL AREAS WITHIN 200 FEET OF THE WATER'S EDGE, AND THAT DRAIN TO THESE WATERS, WITHIN 24 HOURS DURING THE RESTRICTION PERIOD.
- 5. PERMITTEES MUST STABILIZE THE NORMAL WETTED PERIMETER OF THE LAST 200 LINEAR FEET OF TEMPORARY OR PERMANENT DRAINAGE DITCHES OR SWALES THAT DRAIN WATER FROM THE SITE WITHIN 24 HOURS AFTER CONNECTION TO A SURFACE WATER OR PROPERTY EDGE. PERMITTEES MUST COMPLETE STABILIZATION OF REMAINING PORTIONS OF TEMPORARY OR PERMENANT DITCHES OR SWALES WITHIN 14 CALENDAR DAYS AFTER CONNECTING TO A SURFACE WATER OR PROPERTY EDGE AND CONSTRUCTION IN THAT PORTION OF THE DITCH TEMPORARILY OR PERMANENTLY CEASES.
- TEMPORARY OR PERMANENT DITCHES OR SWALES BEING USED AS A SEDIMENT CONTAINMENT SYSTEM DURING CONSTRUCTION (WITH PROPERLY DESIGNED ROCK-DITCH CHECKS, BIO ROLLS, SILT DIKES, ETC.) DO NOT NEED TO BE STABILIZED. PERMITTEES MUST STABILIZE THESE AREAS WITHIN 24 HOURS AFTER THEIR USE AS A SEDIMENT CONTAINMENT SYSTEM CEASES.
- 7. PERMITTEES MUST NOT USE MULCH, HYDROMULCH, TACKIFIER, POLYACRYLAMIDE OR SIMILAR EROSION PREVENTION PRACTICES WITHIN ANY PORTION OF THE NORMAL WETTED PERIMETER OF A TEMPORARY OR PERMANENT DRAINAGE DITCH OR SWALE SECTION WITH A CONTINUOUS SLOPE OF GREATER THAN 2 PERCENT.
- 8. PERMITTEES MUST PROVIDE TEMPORARY OR PERMANENT ENERGY DISSIPATION AT ALL PIPE OUTLETS WITHIN 24 HOURS AFTER CONNECTION TO A SURFACE WATER OR PERMANENT STORM WATER TREATMENT SYSTEM.
- 9. PERMITTEES MUST NOT DISTURB MORE LAND (I.E. PHASING) THAN CAN BE EFFECTIVELY INSPECTED AND MAINTAINED

SEDIMENT CONTROL

- 1. PERMITTEES MUST ESTABLISH SEDIMENT CONTROL BMPS ON ALL DOWNGRADIENT PERIMETERS OF THE SITE AND DOWNGRADIENT AREAS OF THE SITE THAT DRAIN TO ANY SURFACE WATER, INCLUDING CURB AND GUTTER SYSTEMS. PERMITTEES MUST LOCATE SEDIMENT CONTROL PRACTICES UPGRADIENT OF ANY BUFFER ZONES. PERMITTEES MUST INSTALL SEDIMENT CONTROL PACTICES BEFORE ANY UPGRADIENT LAND DISTURBING ACTIVITIES BEGIN AND MUST KEEP THE SEDIMENT CONTROL PRACTICES IN PLACE UNTIL THEY ESTABLISH PERMANENT COVER.
- 2. IF DOWNGRADIENT SEDIMENT CONTROLS ARE OVERLOADED, BASED ON FREQUENT FAILURE OR EXCESSIVE MAINTENANCE REQUIREMENTS, PERMITTEES MUST INSTALL ADDITIONAL UPGRADIENT SEDIMENT CONTROL PRACTICES OR REDUNDANT BMPS TO ELIMINATE THE OVERLOADING AND AMEND THE SWPPP TO IDENTIFY THESE ADDITIONAL PRACTICES.
- 3. TEMPORARY OR PERMANENT DRAINAGE DITCHES AND SEDIMENT BASINS DESIGNED AS PART OF A SEDIMENT CONTAINMENT SYSTEM (E.G. DITCHES WITH ROCK CHECK DAMS) REQUIRE SEDIMENT CONTROL PRACTICES ONLY AS APPROPRIATE FOR SITE CONDITIONS.
- 4. A FLOATING SILT CURTAIN PLACED IN THE WATER IS NOT A SEDIMENT CONTROL BMP EXCEPT WHEN WORKING ON A SHORELINE OR BELOW THE WATERLINE. IMMEDIATELY AFTER THE SHORT-TERM CONSTRUCTION ACTIVITIY (E.G. INSTALLATION OF RIPRAP ALONG THE SHORELINE) IN THAT AREA IS COMPLETE, PERMITTEES MUST INSTALL AN UPLAND PERIMTER CONTROL PRACTICE IF EXPOSED SOILS STILL DRAIN TO A SURFACE WATER.
- 5. PERMITTEES MUST RE-INSTALL ALL SEDIMENT CONTROL PRACTICES ADJUSTED OR REMOVED TO ACCOMMODATE SHORT-TERM ACTIVITIES SUCH AS CLEARING OR GRUBBING. OR PASSAGE OF VEHICLES, IMMEDIATELY AFTER THE SHORT-TERM ACTIVITY IS COMPLETED. PERMITTEES MUST RE-INSTALL SEDIMENT CONTROL PRACTICES BEFORE THE NEXT PRECIPITATION EVENT EVEN IF THE SHORT-TERM ACTIVITY IS NOT COMPLETE.
- 6. PERMITTEES MUST PROTECT ALL STORM DRAIN INLETS USING APPROPRIATE BMPS DURING CONSTRUCTION UNTIL THEY ESTABLISH PERMANENT COVER ON ALL AREAS WITH POTENTIAL FOR DISCHARGING TO THE INLET.
- 7. PERMITTEES MAY REMOVE INLET PROTECTION FOR A PARTICULAR INLET IF A SPECIFIED SAFETY CONCERN (E.G. STREET FLOODING/FREEZING) IS IDENTIFIED BY THE PERMITTEES.
- 8. PERMITTEES MUST LOCATE STOCKPILES OUTSIDE OF NATURAL BUFFERS OR SURFACE WATER, INCLUDING STORMWATER CONVEYANCES SUCH AS CURB AND GUTTER SYSTEMS UNLESS THERE IS A BYPASS IN PLACE FOR THE 1. PERMITTEES MUST PLACE BUILDING PRODUCTS AND LANDSCAPE MATERIALS UNDER COVER (E.G. PLASTIC
- 9. PERMITTEES MUST INSTALL A VEHICLE TRACKING BMP TO MINIMIZE THE TRACK OUT OF SEDIMENT FROM THE CONSTRUCTION SITE OR ONTO PAVED ROADS WITHIN THE SITE.
- PERMITTEES MUST USE STREET SWEEPING IF VEHICLE TRACKING BMPS ARE NOT ADEQUATE TO PREVENT SEDIMENT TRACKING ONTO THE STREET.
- 11. IN ANY AREAS OF THE SITE WHERE FINAL VEGETATIVE STABILIZATION WILL OCCUR, PERMITTEES MUST RESTRICT VEHICLE AND EQUIPMENT USE TO MINIMIZE SOIL COMPACTION.
- 12. PERMITTEES MUST PRESERVE TOPSOIL ON THE SITE, UNLESS INFEASIBLE.
- 13. PREMITTEES MUST DIRECT DISCHARGES FROM BMPS TO VEGETATED AREAS UNLESS INFEASIBLE.
- 14. PERMITTEES MUST PRESERVE A 50 FOOT NATURAL BUFFER OR, IF A BUFFER IS INFEASIBLE ON THE SITE, PROVIDE REDUNDANT (DOUBLE) PERIMETER SEDIMENT CONTROLS WHEN A SURFACE WATER IS LOCATED WITHIN 50 FEET OF THE PROJECT'S EARTH DISTURBANCES AND STORMWATER FLOWS TO THE SURFACE WATER. PERMITTEES MUST INSTALL PERIMETER SEDIMENT CONTROLS AT LEAST 5 FEET APART UNLESS LIMITED BY LACK OF AVAILABLE SPACE. NATURAL BUFFERS ARE NOT REQUIRED ADJACENT TO ROAD DITCHES, JUDICIAL DITCHES, COUNTY DITCHES, STORMWATER CONVEYANCE CHANNELS, STORM DRAIN INLETS AND SEDIMENT BASINS. IF PRESERVING THE BUFFER IS INFEASIBLE, PERMITTEES MUST DOCUMENT THE REASONS IN THE SWPPP. SHEET PILING IS A REDUNDANT PERIMETER CONTROL IF INSTALLED IN A MANNER THAT RETAINS ALL STORMWATER.
- 15. PERMITTEES MUST USE POLYMERS, FLOCCULANTS OR OTHER SEDIMENT TREATMENT CHEMICALS IN ACCORDANCE WITH ACCEPTED ENGINEERING PRACTICES, DOSING SPECIFICATIONS AND SEDIMENT REMOVAL DESIGN SPECIFICATIONS PROVIDED BY THE MANUFACTURER OR SUPPLIER. THE PERMITTEES MUST USE CONVENTIONAL EROSION AND SEDIMENT CONTROLS PRIOR TO CHEMICAL ADDITION AND MUST DIRECT TREATED STORMWATER TO A SEDIMENT CONTROL SYSTEM FOR FILTRATION OR SETTLEMENT OF THE FLOC PRIOR TO DISCHARGE.

INSPECTIONS AND MAINTENANCE

- 1. PERMITTEES MUST ENSURE A TRAINED PERSON WILL INSPECT THE ENTIRE CONSTRUCTION SITE AT LEAST ONCE EVERY SEVEN (7) DAYS DURING ACTIVE CONSTRUCTION AND WITHIN 24 HOURS AFTER A RAINFALL EVENT GREATER THAN ½ INCH IN 24 HOURS.
- 2. PERMITTEES MUST INSPECT AND MAINTAIN ALL TEMPORARY AND PERMANENT STORMWATER TREATMENT
- 3. PERMITTEES MUST INSPECT ALL EROSION PREVENTION AND SEDIMENT CONTROL BMPS AND POLLUTION PREVENTION MANAGEMENT MEASURES TO ENSURE INTEGRITY AND EFFECTIVENESS. PERMITTEES MUST REPAIR, REPLACE OR SUPPLEMENT ALL NONFUNCTIONAL BMPS WITH FUNCTIONAL BMPS BY THE END OF THE NEXT BUSINESS DAY AFTER DISCOVERY UNLESS ANOTHER TIME FRAME IS SPECIFIED. PERMITTEES MAY TAKE ADDITIONAL TIME IF FIELD CONDITIONS PREVENT ACCESS TO THE AREA.
- 4. DURING EACH INSPECTION, PERMITTEES MUST INSPECT SURFACE WATERS, INCLUDING DRAINAGE DITCHES AND CONVEYANCE SYSTEMS BUT NOT CURB AND GUTTER SYSTEMS, FOR EVIDENCE OF EROSION AND SEDIMENT DEPOSITION. PERMITTEES MUST REMOVE ALL DELTAS AND SEDIMENT DEPOSITED IN SURFACE WATERS, INCLUDING DRAINAGE WAYS, CATCH BASINS, AND OTHER DRAINAGE SYSTEMS AND RESTABILIZE THE AREAS WHERE SEDIMENT REMOVAL RESULTS IN EXPOSED SOIL. PERMITTEES MUST COMPLETE REMOVAL AND STABILIZATION WITHIN SEVEN (7) CALENDAR DAYS OF DISCOVERY UNLESS PRECLUDED BY LEGAL, REGULATORY OR PHYSICAL ACCESS CONSTRAINTS. PERMITTEES MUST USE ALL REASONABLE EFFORTS TO OBTAIN ACCESS. IF PRECLUDED, REMOVAL AND STABILIZATION MUST TAKE PLACE WITHIN SEVEN (7) DAYS OF OBTAINING ACCESS. PERMITTEES ARE RESPONSIBLE FOR CONTACTING LOCAL, REGIONAL, STATE AND FEDERAL AUTHORITIES AND RECEIVING ANY APPLICABLE PERMITS, PRIOR TO CONDUCTING ANY WORK IN SURFACE WATERS.
- 5. PERMITTEES MUST INSPECT CONSTRUCTION SITE VEHICLE EXIT LOCATIONS, STREETS AND CURB AND GUTTER SYSTEMS WITHIN AND ADJACENT TO THE PROJECT FOR SEDIMENTATION FROM EROSION OR TRACKED SEDIMENT FROM VEHICLES. PERMITTEES MUST REMOVE SEDIMENT FROM ALL PAVED SURFACES WITHIN ONE (1) CALENDAR DAY OF DISCOVERY OR, IF APPLICABLE, WITHIN A SHORTER TIME TO AVOID A SAFETY HAZARD TO USERS OF PUBLIC STREETS.
- 6. PERMITTEES MUST REPAIR, REPLACE OR SUPPLEMENT ALL PERIMETER CONTROL DEVICES WHEN THEY BECOME NONFUNCTIONAL OR THE SEDIMENT REACHES ½ OF THE HEIGHT OF THE DEVICE.
- 7. PERMITTEES MUST DRAIN TEMPORARY AND PERMANENT SEDIMENTATION BASINS AND REMOVE THE SEDIMENT WHEN THE DEPTH OF SEDIMENT COLLECTED IN THE BASIN REACHES ½ THE STORAGE VOLUME.
- 8. PERMITTEES MUST ENSURE THAT AT LEAST ONE INDIVIDUAL PRESENT ON THE SITE (OR AVAILABLE TO THE PROJECT SITE IN THREE (3) CALENDAR DAYS) IS TRAINED IN THE JOB DUTIES DESCRIBED HEREIN. PERMITTEES MAY ADJUST THE INSPECTION SCHEDULE AS FOLLOWS:
- A. INSPECTIONS OF AREAS WITH PERMANENT COVER CAN BE REDUCED TO ONCE PER MONTH, EVEN IF CONSTRUCTION ACTIVITY CONTINUES ON OTHER PORTIONS OF THE SITE; OR
- B. WHERE SITES HAVE PERMANENT COVER ON ALL EXPOSED SOIL AND NO CONSTRUCTION ACTIVITY IS OCCURRING ANYWHERE ON THE SITE, INSPECTIONS CAN BE REDUCED TO ONCE PER MONTH AND, AFTER 12 MONTHS, MAY BE SUSPENDED COMPLETELY UNTIL CONSTRUCTION ACTIVITY RESUMES; OR
- C. WHERE CONSTRUCTION ACTIVITY HAS BEEN SUSPENDED DUE TO FROZEN GROUND CONDITIONS, INPECTIONS MAY BE SUSPENDED. INSPECTIONS MUST RESUME WITHIN 24 HOURS OF RUNOFF OCCURRING, OR UPON RESUMING CONSTRUCTION, WHICHEVER COMES FIRST.
- 9. PERMITTEES MUST RECORD ALL INSPECTIONS AND MAINTENANCE ACTIVITIES WITHIN 24 HOURS OF BEING CONDUCTED AND THESE RECORDS MUST BE RETAINED WITH THE SWPPP. THESE RECORDS MUST INCLUDE:

A.DATE AND TIME OF INSPECTION

- B. NAME OF PERSONS CONDUCTING INSPECTIONS
- C. ACCURATE FINDINGS OF INSPECTIONS, INCLUDING THE SPECIFIC LOCATION WHERE CORRECTIVE ACTIONS ARE NEEDED
- D. CORRECTIVE ACTIONS TAKEN (INCLUDING DATES, TIMES AND PARTY COMPLETING MAINTENANCE
- E. DATE OF ALL RAINFALL EVENTS GREATER THAN ½ INCHES IN 24 HOURS, AND THE AMOUNT OF RAINFALL FOR EACH EVENT. PERMITTEES MUST OBTAIN RAINFALL AMOUNTS BY EITHER A PROPERLY MAINTAINED RAIN GAUGE INSTALLED ONSITE, A WEATHER STATION THAT IS WITHIN ONE (1) MILE OF YOUR LOCATION, OR A WEATHER REPORTING SYSTEM THAT PROVIDED SITE SPECIFIC RAINFALL DATA FROM RADAR SUMMARIES
- F. IF PERMITTEES OBSERVE A DISCHARGE DURING THE INSPECTION. THEY MUST RECORD AND SHOULD PHOTOGRAPH AND DESCRIBE THE LOCATION OF THE DISCHARGE (I.E. COLOR, ODOR, SETTLED OR SUSPENDED SOLIDS, OIL SHEEN AND OTHER OBVIOUS INDICATORS OF POLLUTANTS)
- G. ANY AMENDMENTS TO THE SWPPP PROPOSED AS A RESULT OF THE INSPECTION MUST BE DOCUMENTED WITH SEVEN (7) CALENDAR DAYS.

POLLUTION PREVENTION MANAGEMENT

- SHEETING OR TEMPORARY ROOFS) OR PROTECT THEM BY SIMILARLY EFFECTIVE MEANS DESIGNED TO MINIMIZE CONTACT WITH STORMWATER. PERMITTEES ARE NOT REQUIRED TO COVER OR PROTECT PRODUCTS WHICH ARE EITHER NOT A SOURCE OF CONTAMINATION TO STORMWATER OR ARE DESIGNED TO BE EXPOSED TO STORMWATER.
- 2. PERMITTEES MUST PLACE PESTICIDES, FERTILIZERS AND TREATMENT CHEMICALS UNDER COVER (E.G. PLASTIC SHEETING OR TEMPORARY ROOFS) OR PROTECT THEM BY SIMILAR MEANS DESIGNED TO MINIMIZE CONTACT WITH STORMWATER.
- 3. PERMITTEES MUST STORE HAZARDOUS MATERIALS AND TOXIC WASTE (INCLUDING OIL, DIESEL FUEL, GASOLINE, HYDRAULIC FLUIDS, PAINT SOLVENTS, PETROLEUM-BASED PRODUCTS, WOOD PRESERVATIVES, ADDITIVES, CURING COMPOUNDS AND ACIDS) IN SEALED CONTAINERS TO PREVENT SPILLS, LEAKS OR OTHER DISCHARGE. STORAGE INCLUDES SECONDARY CONTAINMENT AS APPLICABLE.
- PERMITTEES MUST PROPERLY STORE, COLLECT AND DISPOSE SOLID WASTE.
- 5. PERMITTEES MUST TAKE REASONABLE STEPS TO PREVENT THE DISCHARGE OF SPILLED OR LEAKED CHEMICALS, INCLUDING FUEL, FROM ANY AREA WHERE CHEMICALS OR FUEL WILL BE LOADED OR UNLOADED INCLUDING THE USE OF DRIP PANS OR ABSORBENTS UNLESS INFEASIBLE. PERMITTEES MUST ENSURE ADEQUATE SUPPLIES ARE AVAILABLE AT ALL TIMES TO CLEAN UP DISCHARGED MATERIALS AND THAT AN APPROPRIATE DISPOSAL METHOD IS AVAILABLE FOR RECOVERED SPILLED MATERIALS. PERMITTEES MUST REPORT AND CLEAN UP SPILLS IMMEDIATELY USING DRY CLEAN UP MEASURES WHERE POSSIBLE.
- 6. PERMITTEES MUST LIMIT VEHICLE EXTERIOR WASHING AND EQUIPMENT TO A DEFINED AREA OF THE SITE. PERMITTEES MUST CONTAIN RUNOFF FROM THE WASHING AREA IN A SEDIMENT BASIN OR OTHER SIMILARLY EFFECTIVE CONTROLS AND MUST DISPOSE WASTE FROM THE WASHING ACTIVITY PROPERLY. PERMITTEES MUST PROPERLY USE AND STORE SOAPS, DETERGENTS OR SOLVENTS.
- 7. PERMITTEES MUST PROVIDE EFFECTIVE CONTAINMENT FOR ALL LIQUID AND SOLID WASTE GENERATED BY WASHOUT OPERATIONS (E.G. CONCRETE, STUCCO, PAINT, FORM RELEASE OILS, CURING COMPOUNDS AND OTHER CONSTRUCTION MATERIALS) RELATED TO THE CONSTRUCTION ACTIVITIES. PERMITTEES MUST PREVENT LIQUID AND SOLID WASHOUT WASTES FROM CONTACTING THE GROUND AND MUST DESIGN THE CONTAINMENT SO IT DOES NOT RESULT IN RUNOFF FROM THE WASHOUT OPERATIONS OR AREAS. PERMITTEES MUST PROPERLY DISPOSE LIQUID AND SOLID WASTES IN COMPLIANCE WITH LOCAL REGULATIONS. PERMITTEES MUST INSTALL A SIGN INDICATING THE LOCATION OF THE WASHOUT FACILITY.
- 8. PORTABLE CONSTRUCTION TOILETS SHALL BE SECURED TO PREVENT TIPPING OR SPILLAGE.

PERMIT TERMINATION CONDITIONS

- 1. PERMITTEES MUST COMPLETE ALL CONSTRUCTION ACTIVITY AND MUST INSTALL PERMANENT COVER OVER ALL AREAS PRIOR TO SUBMITTING THE NOT. VEGETATIVE COVER MUST CONSIST OF A UNIFORM PERENNIAL VEGETATION WITH A DENSITY OF 70 PERCENT OF ITS EXPECTED FINAL GROWTH. VEGETATION IS NOT REQUIRED WHERE THE FUNCTION OF A SPECIFIC AREA DICTATES NO VEGETATION, SUCH AS IMPERVIOUS SURFACES OR THE BASE OF
- 2. PERMITTEES MUST CLEAN THE PERMANENT STORMWATER TREATMENT SYSTEM OF ANY ACCUMULATED SEDIMENT AND MUST ENSURE THE SYSTEM MEETS ALL APPLICABLE REQUIREMENTS AND IS OPERATING AS DESIGNED.
- 3. PERMITTEE MUST REMOVE ALL SEDIMENT FROM CONVEYANCE SYSTEMS PRIOR TO SUBMITTING THE NOT.
- 4. PERMITTEES MUST REMOVE ANY SYNTHETIC EROSION PREVENTION AND SEDIMENT CONTROL BMPS PRIOR TO SUBMITTING THE NOT. PERMITTEES MAY LEAVE BMPS DESIGNED TO DECOMPOSE ONSITE IN PLACE.
- 5. FOR CONSTRUCTION PROJECTS ON AGRICULTURAL LAND (E.G. PIPELINES ACROSS CROPLAND), PERMITTEES MUST RETURN DISTURBED LAND TO ITS PRE-CONSTRUCTION AGRICULTURAL USE PRIOR TO SUBMITTING THE NOT.

RECORD KEEPING

1. PERMITTEES MUST KEEP THE SWPPP, INCLUDING ALL CHANGES TO IT, AND INSPECTIONS AND MAINTENANCE RECORDS AT THE SITE DURING NORMAL WORKING HOURS BY PERMITTEES WHO HAVE OPERATIONAL CONTROL OF THAT PORTION OF THE SITE.

LEGEND:


LLOLIND.	
	EXISTING PARCEL LINE
	EXISTING RIGHT OF WAY
(—————————————————————————————————————	EXISTING EDGE OF ASPHALT
	EXISTING EDGE OF GRAVEL ROAD
·	EXISTING FENCE
	EXISTING MAJOR CONTOUR
	EXISTING MINOR CONTOUR
	EXISTING CULVERT
	EXISTING GAS LINE
	EXISTING FIBER OPTIONS LINE
	EXISTING OVERHEAD POWER
	EXISTING TELEPHONE
5	EXISTING UTILITY POLE
	EXISTING TELEPHONE PEDESTAL
	PROPOSED GRAVEL ROAD
	PROPOSED FENCE
>	PROPOSED GATE
	PROPOSED EQUIPMENT PAD
	PROPOSED ARRAYS

PROPOSED UTILITY POLE

Xcel Energy

MERIDIEM

ENGINEERING



PRELIMINARY

NOT FOR CONSTRUCTION

REVISIONS DESCRIPTION 01/28/2022 CONDITIONAL USE PERMIT 03/07/2022 SH FT SITE TO THE NORTH

DE|

EROSION & SEDIMENT CONTROL NOTES & LEGEND


I HEREBY CERTIFY THAT THIS PLAN, SPECIFICATION, OR REPORT WAS PREPARED BY ME OR UNDER MY DIRECT SUPERVISION AND THAT I AM A DULY LICENSED PROFESSIONAL ENGINEER UNDER THE LAWS OF THE STATE OF MINNESOTA.

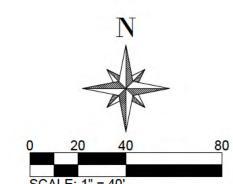
SARAH SMEDLEY, MINNESOTA LICENSE NO. 52904

DATE OF SIGNATURE: MARCH 7, 2022

C001

22"x34"





CONSTRUCTION NOTES

DATE OF SIGNATURE: MARCH 7, 2022

- CONSTRUCT 7' GAME FENCE PER DETAIL 1 & 2 ON SHEET C401
- 2) CONSTRUCT 16' WIDE DRIVE GATE PER DETAIL 3 ON SHEET C401
- 3) CONSTRUCT 14' WIDE GRAVEL ACCESS ROAD PER **DETAIL 4 ON SHEET C401**

PRELIMINARY

MERIDIEM

Nokomis Energy

Xcel Energy

NOT FOR CONSTRUCTION

REVISIONS				
NO.	DATE	DESCRIPTION		
0	01/28/2022	CONDITIONAL USE PERMIT		
1	03/07/2022	SH FT SITE TO THE NORTH		
	3			

N LLC (03895405)

STURGEON GARDEN SRC POI: 44.3834°, GOODHUE COUN

SITE PLAN

C201

22"x34"

Seeding Plan Example

PERMANENT SEEDING NOTES:

ARRAY AREA SEED MIX - TOTAL 1.22 ACRES

1000	COMMON NAME	SCIENTIFIC NAME		FLS (LES/ACRE)
	SIDE DATS GRAMA BLUE GRAMA BEVENUE SLENDER WHEATOR	SCHIZACHYRIUM SCOPARIUM BOUTELOUA CURTIPENDULA BOUTELOUA GRACIUS	33.00	
	OPEN AREA POLINATION COMMON MAME CLOVER BLACK EYED SLAM NO CLOVER BLACK EYED SLAM NO CLOCK ALEXANDER LEAPHANT FOR THE STANDARD COMMON STANDARD COMMON SLAM THE STANDARD COMMON SLAM THE STANDARD COMPANIE HOUSE STANDARD COMPA	DR SEED MIX — TOTAL 4 SIDENTIFIC MARCH DALEA PURPUREA RUDIECICIA HETTA ZUNA MARCA MENDALE CAMPIONA VERBERA STRICTA ANEMONE CONTUNENCA DALEA CANDIDA RUMINISTRIA RAMINISTRICTA ANEMONE CONTUNENCA DALEA CANDIDA ACHILLEA MARCHESIS ACHILLEA A	25.00 16.00 12.00 9.00	RS (IEC/ACRE) 8.00 5.12 3.84 2.88 1.80 1.80 1.28 0.72 0.64 0.64 0.64 0.64 0.64

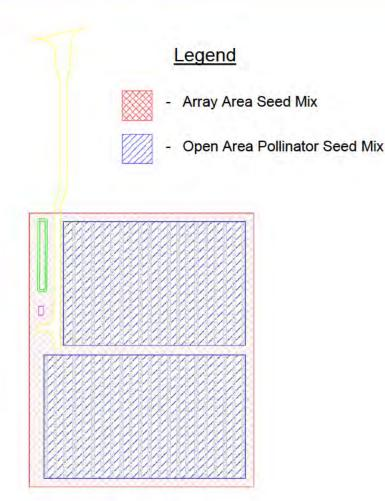
- *. SEED TO BE AS IDENTIFIED ON THE PLANTING PLAN.
- 2. CONTRACTOR TO PROVIDE UNIFORMLY BLENCED SEED MIXES AS REQUIRED BY THE CONTRACT AND MEETING THE REQUIREMENTS OF THE PROJECT.
- WINMOW PURE LIVE SEED (PLS): CONTRACTOR TO PROVIDE SEED MEETING THE MINIMUM PLRITY. AND GERMINATION REQUIREMENTS FOR CERTIFICATION IN ACCORDANCE WITH THE SEED CERTIFICATION STANDARD ON FILE WITH THE APPROPRIATE SEED CERTIFING AGENCY.
- PROVIDE SEED TESTED IN ACCORDANCE WITH THE OFFICIAL RULES FOR TESTING ON FILE WITH THE AGSA AND MEETING THE MISSIANIA GERMINATION REQUIREMENTS AS STATED ABOVE, PLANT SEED WITHIN 12 MONITES OF VABILITY TESTING EXCLUSING OF THE MOTHET HET TEST WAS COMPLETED.
- 5. LABEL EACH CONTAINER OF SEED WITH THE FOLLOWING INFORMATION

- SUBJECT OF THE CONTINUE FOR THE CONTINUE FOR THE FORM OF THE CONTINUE FOR THE FOR THE CONTINUE FOR THE BAG WHEN APPLIED AT THE RATE SPECIFIED FOR THE FORM THE FORM THE FUND FUND FUND
- 6. LIST THE FOLLOWING INFORMATION FOR EACH MIX COMPONENT THAT IS 5 PERCENT OR LESS OF THE SEED MIX:
- 6.1. SPECIES 6.2. VARIETY 6.3. ORIGIN
- 6.4. PURE SEED (%)
- 5.5. HARD (DOHMANT) SEED (%) 6.6. PLS (%) FOR EACH COMPONENT
- ATTACH APPLICABLE CERTIFICATION TAGS FROM APPROPRIATE SEED CERTIFYING AGENCIES TO EACH BAG CONTAINING CERTIFIED SEED OR PROVIDE A CERTIFICATION CERTIFICATE WITH THE CERTIFIED

GENERAL INSTALLATION OF SEED B.SEEDING IDENTIFIED SEED MIXES

- A1. SEED IDENTIFIED SEED MIXES WITH A SEED DRILLER, A DROP TYPE SEEDER, OR A HYDRO SEED DENNIFORD SEED MIXES WITH A SEED DRILLER, A BORD THE SEEDING, OF A HIDROLINE SEEDING, OF A HIDROLINE SEED OF A COUNTRY AT THE A GUISTED BULK A POPULATION RATE OF EACH SEED MIXE USE A DRILL DAMPHE OF ACCUMATELY WETERING THE THESE OF SEED PLANTED AND CAPABLE OF ACCUMATELY WETERING THE THEORY OF A SEED SEED MIXED A PACKER ASSEMBLY TO COUPACT THE SOIL DRIECHLY OVER THE DRILL HOW. SEED SEED MIXES IN POINTS SPACED ON OFFICIAL THAN 8 OF HORSES APART A RACE SEED SED. A FINAL PLANTING DEPTH FROM 1/8 INCH TO 3/8 INCH. PERFORM DRILL SEEDING AT A RIGHT ANGLE TO SUFFICE DRIVANGE. A DROP TYPE SEED WITH A SEPARATE SEED BOX FOR THE FLUFFY SEED AND A SOIL PROMER ASSEMBLY MAY BE USED IN LIBU OF A DRILL WITH DISC OPENERS, USE A CYCLONE OR SPINNER TYPE SEEDER ON AREAS NO GREATER THAN ONE ACRE OF ON AREAS INACCESSIBLE TO OTHER EQUIPMENT, AS APPROVED BY THE OWNER.
- 8.2. USE BLOWER EQUIPMENT TO PLACE TYPE 1 WULCH AT A TARGET APPLICATION RATE OF 2 TON PER ACRE, APPLY THE MULCH AT AN ACTUAL RATE AS DIRECTED BY THE CONNER TO MATCH PROJECT CONDITIONS. APPLY THE MULCH MATERIAL TO ENSURE 90 PERCENT COVERAGE OF THE SCIL SURFACE.
- 8.3. ANCHOR MULCH WITH A DISK ANCHORING TOOL AS REQUIRED IMMEDIATELY AFTER PLACEMENT UNLESS OTHERWISE APPROVED BY THE OWNER. PUNCH THE MULCH INTO THE SOIL TO A DEPTH FROM 2 INCHES TO 3 INCHES. SPACE THE BUNDES AND DISCS ON THE ANCHORING TOOL NO GREATER THAN B INCHES APART.

9.CONTRACTOR TO PROVIDE METHOD OF SEED INSTALLATION TO OWNER FOR APPROVAL PRIOR TO INSTALLING SEED.



Solar Garden



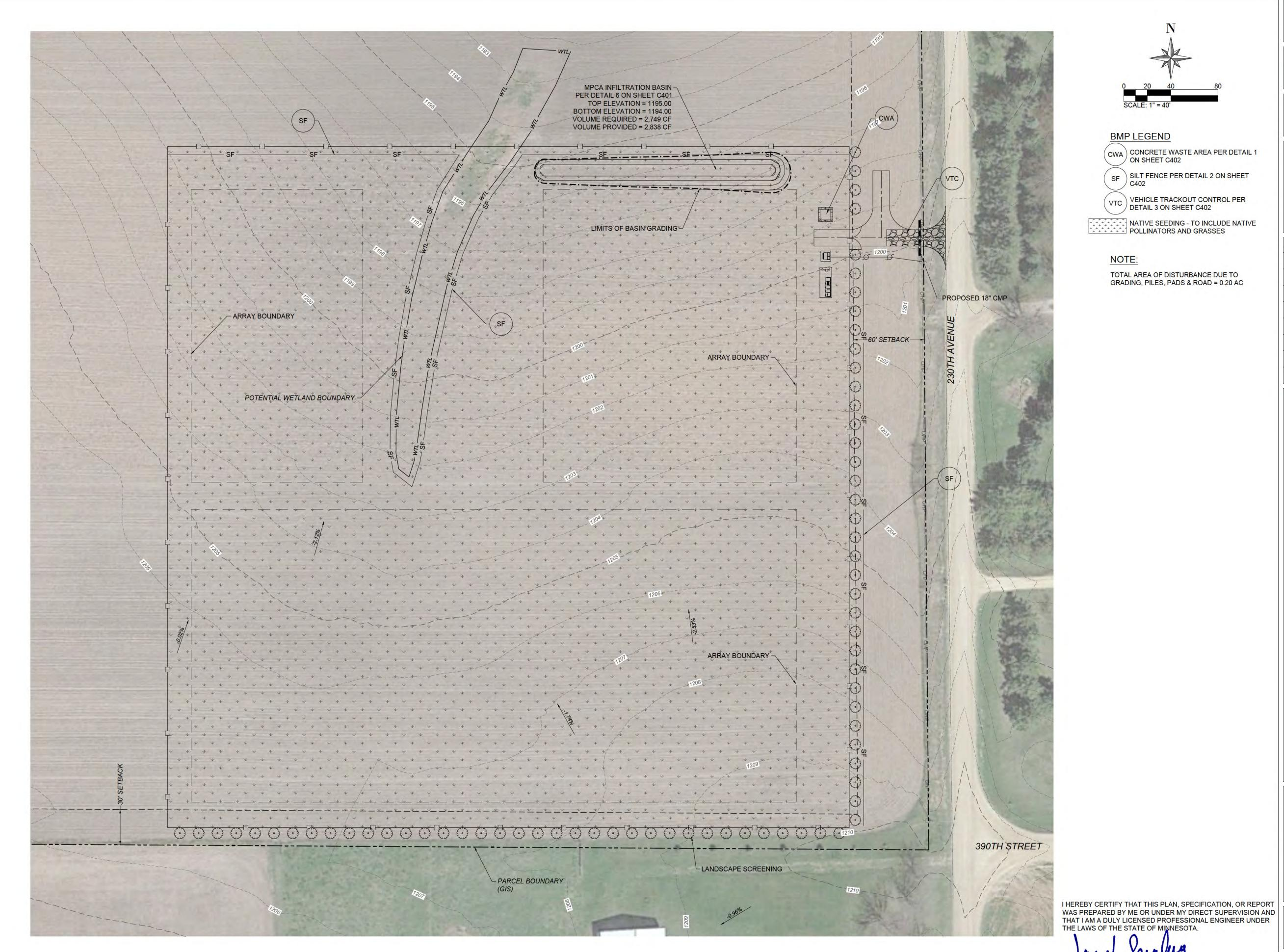
EROSION CONTROL BLANKET NOTES:

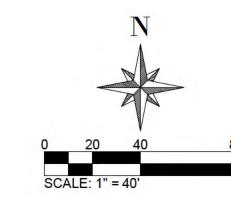
- BIODEGRADEABLE, OPEN WEAVE BLANKET SHOULD CONSIST OF A UNIFORM WEB OF INTERLOCKING FIBERS WITH NET BACKING, THE BLANKET SHOULD HAVE UNIFORM THICKNESS. THE BLANKET SHOULD BE POROUS ENOUGH TO PROMOTE PLANT GROWTH YET SHIELD THE UNDERLYING SOIL FROM SIURFACE EROSION, ALL BLANKET MATERIALS SHOULD BE PROPERLY GURED AND SMOLDER RESISTANT. FOR THIS SPECIFIC SITE A CATEGORY ! EROSION-CONTROL BLANKET CAN BE
- 2. FOR BLANKET CONSISTING OF 3-INCH MATERIAL FIBERS, THE BLANKET SHOULD BE FASTENED TOGETHER AT A SPACING NOT TO EXCEED 2 INCHES
- 3. STAPLES USED TO ANCHOR THE CATEGORY 1&Z BLANKETS USED SHOULD BE U-SHAPED, 11 GAUGE OR HEAVIER STEEL MIRE HAVING A SPAN WIDTH OF 1 INCH AND A LENGTH OF 6 INCHES OR MORE FROM TOP TO BOTTOM AFTER BENDING.
- 4. THE INSTALLATION PATTERN AND SPACING OF ANCHORING DEVICES SHOULD VARY ACCORDING TO THE SPECIFIED PRODUCT, SLOPE AND SOIL TYPE, AT MINIMUM, THE BLANKETS SHOULD BE INSTALLED ACCORDING TO THE MANUFACTURER'S RECOMMENDATIONS AND INCREASED BASED ON SITE CONDITIONS.
- 5. REFER TO MINNESOTA'S CONSTRUCTION SITE EROSION & SEDIMENT CONTROL MANUAL TABLE 6.55-2 SLOPED SURFACE SHOULD BE FREE OF ROCKS, STICKS AND GRASS, BLANKETS SHOULD HAVE DIRECT CONTACT WITH THE SOIL.
- 6. APPLY PERMANENT SEEDING BEFORE PLACING BLANKETS LOOSELY. THEN STAKE OR STAPLE TO MAINTAIN DIRECT CONTACT
- 7. IF INCLEMENT WEATHER IS IMENANT AND AT THE END OF EACH WORK DAY, THE BLANKET SHOULD BE INSPECTED AND RESTORED TO RECOMMENDED STANDARDS TO ENSURE MINIMAL SOIL LOSS FROM EROSION.

MULCHING NOTES:

- 1. MULCHING WILL TAKE PLACE AFTER THE PERMANENT SEEDING OCCURS.
- 2. MULCH SHOULD PLACED ANYWHERE THE GROUND HAS BEEN DISTURBED AND SEEDED THAT DOES NOT MEET THE REQUIREMENTS TO HAVE AND EROSION CONTROL BLANKET OR IS SOIL WILL BE EXPOSED FOR A LONG PERIOD OF TIME BEFORE BEING COVERED WITH THE
- 3. MULCH PROVIDES CONTINUOUS MOISTURE AND PROTECTS SOIL PARTICLES FROM BEING ERODED FROM RAIN, WIND OR SNOW.
- 4. MULCH ALSO CAN BE USED FOR TEMPORARY WORK LAY DOWN AREAS







BMP LEGEND

CWA CONCRETE WASTE AREA PER DETAIL 1 ON SHEET C402

VTC VEHICLE TRACKOUT CONTROL PER DETAIL 3 ON SHEET C402

NATIVE SEEDING - TO INCLUDE NATIVE

SF SILT FENCE PER DETAIL 2 ON SHEET

TOTAL AREA OF DISTURBANCE DUE TO GRADING, PILES, PADS & ROAD = 0.20 AC

Nokomis Energy

? Xcel Energy[™]

PRELIMINARY

NOT FOR CONSTRUCTION

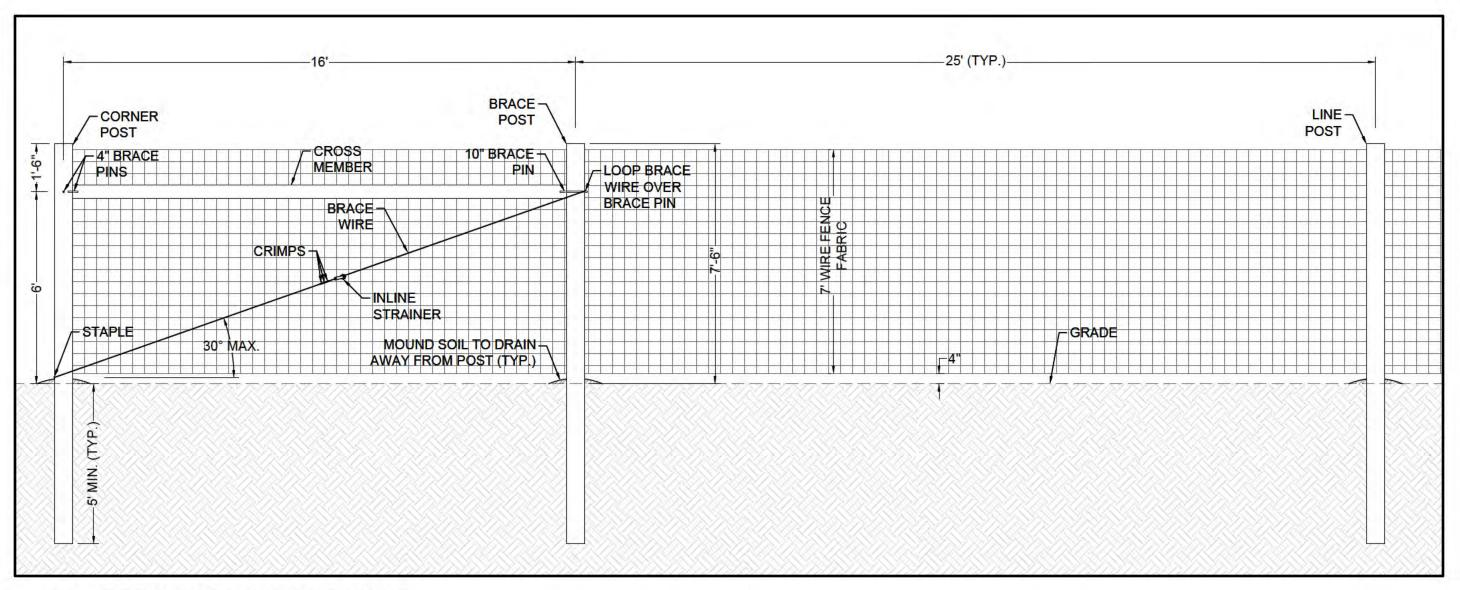
REVISIONS NO. DATE DESCRIPTION 0 01/28/2022 CONDITIONAL USE PERMIT 1 03/07/2022 SH FT SITE TO THE NORTH

(03895405)

GRADING & EROSION CONTROL **PLAN**

C301

22"x34"



-BRACE BRACE-CROSS -4" BRACE POST POST POST MEMBER PINS /−10" BRACE 10" BRACE + STRAINER -STAPLES - MOUND SOIL TO DRAIN -GRADE AWAY FROM POST

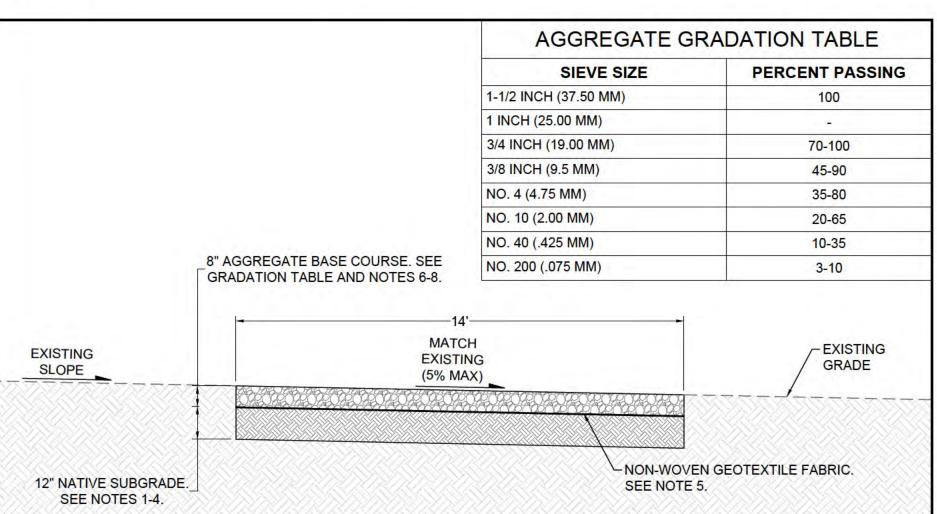
PERIMETER GAME FENCE VIEW: ELEVATION SCALE: 1"=3"

-CROSS -GATE **MEMBER** WELDED STEEL POST TUBE GATE FRAME /- 4" BRACE /-LOCK GATE WIRE -STAPLE CONCRETE GATE -POST FOOTING 16" DIA (TYP.)

GAME FENCE & GATE NOTES

- 1. FENCE DESIGN SHALL COMPLY WITH THE SPECIFICATIONS OF SECTION 110.31 "ENCLOSURE FOR ELECTRICAL INSTALLATIONS" FROM THE LATEST VERSION OF THE NATIONAL ELECTRIC CODE.
- ALL HARDWARE, FENCE FABRIC AND OTHER METAL COMPONENTS SHALL BE HOT-DIP GALVANIZED IN
- ACCORDANCE WITH ASTM A123. FENCE FABRIC SHALL BE 12-1/2 GAUGE HIGH TENSILE CLASS 3
- WELDED WIRE MESH WITH 4" OPENINGS. SOFTWOOD POSTS SHALL BE PRESSURE TREATED WITH CHROMATE COPPER ARSENATE WITH A MINIMUM LEVEL OF
- 0.40%. HARDWOOD POSTS DO NOT REQUIRE TREATMENT. VERTICAL POSTS (CORNER, BRACE, LINE, END, AND GATE) SHALL BE 7" DIAMETER HARDWOOD OR TREATED SOFTWOOD. CROSS MEMBERS SHALL BE 5" DIAMETER WOOD POSTS.
- BRACE PINS SHALL BE 1/2" DIAMETER OR GREATER. BRACE WIRE SHALL BE DOUBLE WRAPPED 12-1/2 GAUGE
- HI-TENSILE WIRE. STAPLES SHALL BE 1-3/4" DOUBLE BARBED SPACED AT 12"
- 10. BRACE SECTIONS SHALL BE USED AT TERMINAL AND ANGLE POINTS AND WHERE THE DISTANCE BETWEEN BRACED SECTIONS EXCEEDS 1320'.
- 11. GATES ALONG THE PERIMETER SHALL HAVE HEAVY DUTY **BOLT-CUTTER RESISTANT PADLOCKS**

GAME FENCE BRACE PANEL VIEW: ELEVATION SCALE: 1"=3"



ACCESS ROAD NOTES

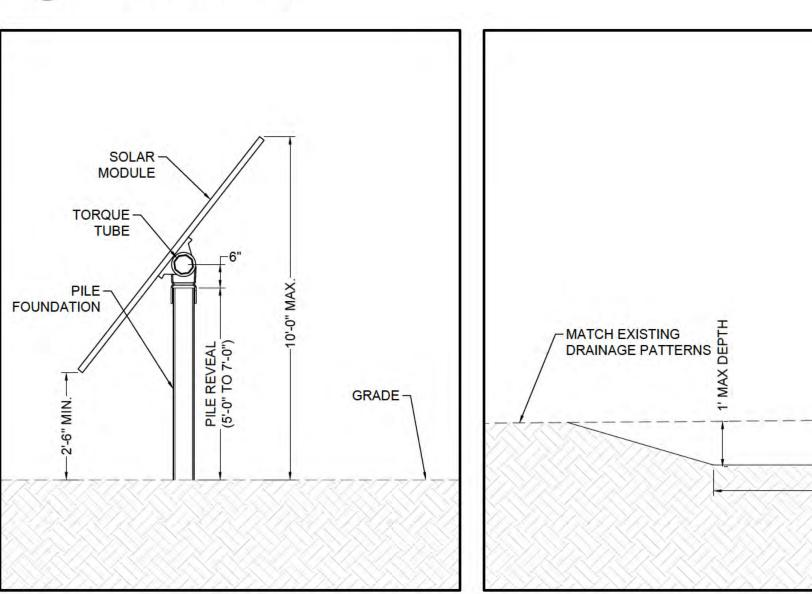
- 1. SOIL PREPARATION SHALL INCLUDE THE REMOVAL OF EXISTING VEGETATION, CULTIVATED SOIL, TOPSOIL, AND OTHER SOFT, UNSUITABLE OR DELETERIOUS MATERIAL AND CLODS OR FRAGMENTS LARGER THAN 3" IN ANY DIMENSION. 2. NATIVE MATERIAL SHALL BE SCARIFIED TO THE FULL DEPTH OF THE SUBGRADE AND MIXED TO ACHIEVE UNIFORM MOISTURE CONTENT AT ±3% OF OPTIMUM AND RECOMPACTED
- TO 95% OF THE MAXIMUM DRY DENSITY USING STANDARD PROCTOR METHOD (ASTM-D698). 3. THE COMPACTED SUBGRADE SHALL BE PROOF ROLLED AND SOFT OR UNYIELDING AREAS OR LOW POINTS WHICH MAY COLLECT WATER SHALL BE REPAIRED IN PLACE BY
- ADDITIONAL DENSIFICATION/COMPACTION, OR REPLACED WITH ENGINEERED FILL. 4. IF FROZEN SOILS ARE ENCOUNTERED THEY SHALL BE REMOVED AND REPLACED WITH SUITABLE FILL PRIOR TO
- PLACING SUBGRADE OR SURFACE MATERIAL. 5. PROTRUDING SHARP OBJECTS SHALL BE REMOVED FROM THE FINISHED SUBGRADE PRIOR TO PLACING THE GEOTEXTILE.
- 6. SURFACE AGGREGATE SHALL CONFORM TO MnDOT STANDARD SPEC 3138.
- AGGREGATES SHALL BE FREE FROM LARGE QUANTITIES OF DUST, SOFT OR FLAKY PARTICLES, LOAMS, ALKALI, ORGANIC MATTER, PAPER, WOOD, OR OTHER DELETERIOUS MATTER.
- SURFACE AGGREGATE SHALL BE COMPACTED TO 95% MAXIMUM DRY DENSITY AT ±3% OF THE OPTIMUM MOISTURE CONTENT USING STANDARD PROCTOR METHOD (ASTM-D698)
- UPON COMPLETION OF CONSTRUCTION THE ROAD SURFACE SHALL BE INSPECTED FOR RUTTING AND ANY LOW POINTS SHALL BE RESTORED TO FINISHED GRADE AND TEMPORARY ROADS UTILIZED DURING CONSTRUCTION SHALL BE REMOVED AND RESTORED TO PRE-CONSTRUCTION CONDITION.

DRIVE GATE SCALE: 1"=3' VIEW: ELEVATION

SINGLE-AXIS TRACKER

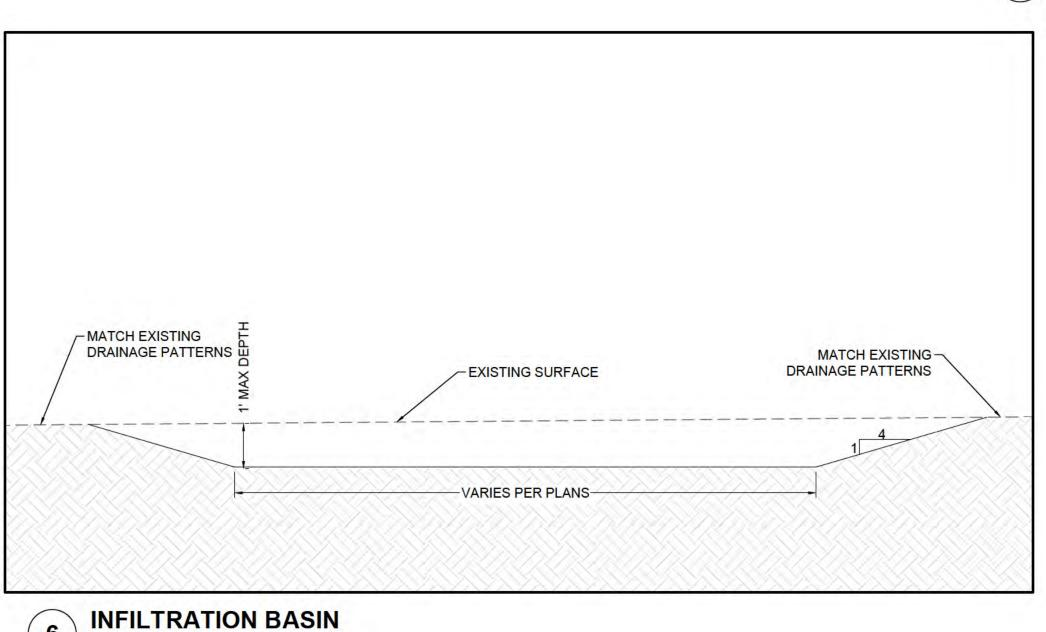
SCALE: 1"=2"

VIEW: ELEVATION



SCALE: 1"=2"

VIEW: SECTION



AT-GRADE ACCESS ROAD VIEW: SECTION SCALE: 1"=3'

THAT I AM A DULY LICENSED PROFESSIONAL ENGINEER UNDER THE LAWS OF THE STATE OF MINNESOTA.

I HEREBY CERTIFY THAT THIS PLAN, SPECIFICATION, OR REPORT WAS PREPARED BY ME OR UNDER MY DIRECT SUPERVISION AND

DATE OF SIGNATURE: MARCH 7, 2022

22"x34"

SHEET NAME

DETAILS 1

C401

MERIDIEM ENGINEERING

> Nokomis ENERGY

Xcel Energy*

PRELIMINARY

NOT FOR CONSTRUCTION

REVISIONS

01/28/2022 CONDITIONAL USE PERMIT

03/07/2022 SH FT SITE TO THE NORTH

PROJECT

40

83

3

9.5

SRC POI: 44.3834°, -

DESCRIPTION

MAP 01: PROPERTY OVERVIEW



PLANNING COMMISSION


Public Hearing March 21, 2022

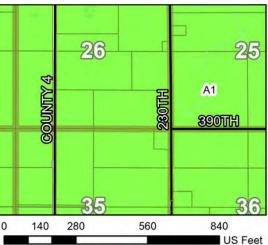
Sturgeon Garden LLC (Applicant) and Seth & Lisa Thomforde (Owners) A1 Zoned District

The S 1/2 of the SE 1/4 of Section 26 TWP 111 Range 15 in Goodhue Township

Request for a Utility-Scale Photovoltaic 1 MW SES occupying approximately 8 acres

Legend





DATA DISCLAIMER: Goodhue County assumes NO liability for the accuracy or completeness of this map OR responsibility for any associated direct, indirect, or consequential damages that may result from its use or misuse. Goodhue County Copyright 2022.

2020 Aerial Imagery Map Created March, 2022 by LUM



MAP 03: ELEVATIONS VILLARD B SCHUL WILLARD B SCH 1200 330260600 OMFORDE SETH K THOMFORDE Sturgeon Garden LLC 1170 1170

PLANNING COMMISSION


Public Hearing March 21, 2022

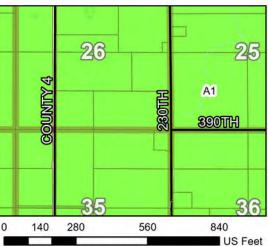
Sturgeon Garden LLC (Applicant) and Seth & Lisa Thomforde (Owners) A1 Zoned District

The S 1/2 of the SE 1/4 of Section 26 TWP 111 Range 15 in Goodhue Township

Request for a Utility-Scale Photovoltaic 1 MW SES occupying approximately 8 acres

Legend



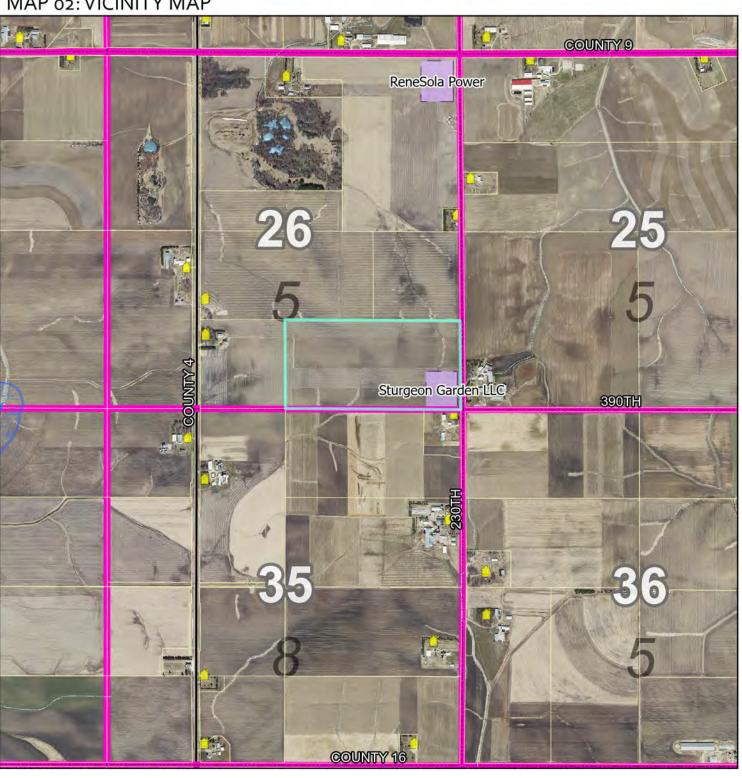


DATA DISCLAIMER: Goodhue County assumes NO liability for the accuracy or completeness of this map OR responsibility for any associated direct, indirect, or consequential damages that may result from its use or misuse. Goodhue County Copyright 2022.

2020 Aerial Imagery Map Created March, 2022 by LUM



MAP 02: VICINITY MAP



PLANNING COMMISSION


Public Hearing March 21, 2022

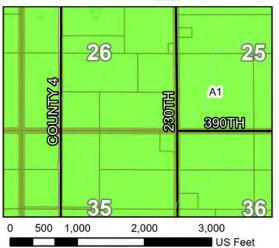
Sturgeon Garden LLC (Applicant) and Seth & Lisa Thomforde (Owners) A1 Zoned District

The S 1/2 of the SE 1/4 of Section 26 TWP 111 Range 15 in Goodhue Township

Request for a Utility-Scale Photovoltaic 1 MW SES occupying approximately 8 acres

Legend





DATA DISCLAIMER: Goodhue County assumes NO liability for the accuracy or completeness of this map OR responsibility for any associated direct, indirect, or consequential damages that may result from its use or misuse. Goodhue County Copyright 2022.

2020 Aerial Imagery Map Created March, 2022 by LUM



Melissa CushingGoodhue County Human Resource Director Goodhue County



Melissa.cushing@co.goodhue.mn.us 509 W. Fifth St. Red Wing, MN 55066 Office (651) 385.3031 Fax -- (651) 267.4872

TO: Goodhue County Commissioners

FROM: Melissa Cushing, Human Resource Director

DATE: April 5, 2022

RE: Recycling Center Operators

Compensation Study

Through the compensation study process, there were two job descriptions that changed because of the market study. Those two positions are Detention Deputy and Dispatcher. The Board has already approved these two changes and the changes have been implemented effective December 25, 2021.

In addition to these two jobs, the Recycling Equipment Operators should be moved to grade 81 due to the market study. The pay equity points for Dispatchers are 185. Detention Deputy pay equity points are 161 and Recycling Equipment Operators points are 191 which puts them into grade 81. This recommendation first came to the Board from the consultant during a meeting in November, 2021.

We ask the Board to move the Recycling Equipment Operators to a grade 81 effective December 25, 2021.

Recycling Equipment Operators are members of the AFSCME union and, if approved by the Board, will move when the other AFSCME jobs that were approved on February 15, 2022 move. If you recall, the jobs approved on February 15th were changed because there were significant changes to their job descriptions. The Recycling Equipment Operators are changing grades due to the market study. For reference, the February 15th report is attached to this memo.



Melissa.cushing@co.goodhue.mn.us 509 W. Fifth St. Red Wing, MN 55066 Office (651) 385.3031 Fax -- (651) 267.4872

TO: Goodhue County Commissioners

FROM: Melissa Cushing, Human Resource Director

DATE: February 15, 2022

RE: Re-Evaluation of Jobs

At the very beginning of the compensation study, Department Heads were asked to review all job descriptions and identify any positions with significant changes to job duties. Through that process, the consultant has identified 8 jobs which require a grade change.

The jobs that were re-evaluated are listed below with the current and recommended grade change. We recommend the Board approve the grade change as listed below. All of the positions listed will be paid on the old pay chart for 2022 unless the Board approves moving to the new pay chart. We recommend the changes be made effective December 25, 2022 which is the date the general wage adjustment went into effect for all employees.

JOB TITLE	CURRENT GRADE	NEW GRADE
Recorder Clerk	79	81
Adult Case Administrator	81	82
Legal Secretary/Database Admin	81	82
Executive Assistant I: Special Projects Lead	83	84
Human Resource Generalist	83	84
Financial Manager - Sheriff	83	84
Assistant to the Co Administrator	85	86
Communications Captain	85	86

Greg Isakson, P.E.



Public Works Director / County Engineer Goodhue County Public Works Department

> 2140 Pioneer Road Red Wing, MN 55066 Office (651) 385-3025

TO: Honorable County Commissioners

Scott Arneson, County Administrator

FROM: Greg Isakson, Public Works Director

RE: 05 Apr 22 County Board Meeting

Super Truck Interest

Date: 30 Mar 22

Summary

It is requested that the County Board consider authorizing staff to revise the use of 2022 and 2023 Capital Plan funds to purchase a Super Truck in 2022, and potentially purchase a second Super Truck in 2023.

Background

In a Committee of the Whole (COW) held on 15 Mar 22, staff presented information about a Super Truck which offers more flexibility and versatility than the standard tandem truck that Goodhue County has been purchasing for decades.

As mentioned during that COW, 2022 and 2023 Capital Plan funds could be reprioritized by:

- Not purchasing a new water truck in 2022 and a tandem in 2023; and,
- Purchasing a chassis for a Super Truck in 2022 and the plow, box, etc. along with a water tank and side dump trailer for use with this truck in 2023 at approximately the same capital outlay.

During that COW, there was a comment asking why we are waiting to shift to a Super Truck.

Based on that comment, staff analyzed the impact of these changes to the 2022 and the 2023 Capital Plan budgets. Our findings are listed on the next page.

Option 1 Purchase a tandem in 2022, cancel the purchase of the water truck in 2022, cancel the purchase of the tandem in 2023, and revise the use of those funds to purchase a Super Truck, water tank, and side dump box trailer, (as discussed at the 15 Mar 22 COW).

Cancel the purchase of:

2022 Cap Plan	Water Truck	\$150,000
2023 Cap Plan	<u>Tandem – no trade</u>	\$280,000
	Total funds available:	\$430,000

Use those funds to purchase a Super Truck

2022 Cap Plan	Chassis	\$135,000
2023 Cap Plan	Plow, etc.	\$143,000
2023 Cap Plan	Water Tank	\$ 70,000
2023 Cap Plan	Side Dump box	\$ 80,000
	Total Capital Outlay:	\$428,000

Option 2 Change course, cancel the purchase of a tandem in 2022, cancel the purchase of the water truck in 2022, cancel the purchase of the tandem in 2023, and revise the use of those funds to purchase two Super Trucks, a water tank, and a side dump box trailer.

Cancel the purchase of:

2022 Cap Plan	Tandem – w/ trade	\$224,000
2022 Cap Plan	Water Truck	\$150,000
2023 Cap Plan	<u>Tandem – no trade</u>	\$280,000
_	Total funds Available:	\$654,000

Use those funds to purchase a Super Truck in 2022 and a second Super Truck in 2023

2022 Cap Plan	Chassis	\$135,000
2022 Cap Plan	Plow, etc.	\$143,000
2023 Cap Plan	Chassis	\$135,000
2023 Cap Plan	Plow, etc.	\$143,000
2023 Cap Plan	Water Tank	\$ 70,000
2023 Cap Plan	Side Dump box	\$ 80,000
	Trade/Sell old tandems	<u>\$ -82,000</u>
	Total Capital Outlay	\$624,000

<u>Alternatives</u>

- As shown in Option 1 above, continue the plan to purchase a tandem in 2022, and authorize staff to revise the use of 2022 and 2023 Capital Plan funds to purchase a Super Truck in lieu of a tandem in 2023.
- As shown in Option 2 above, chance course, do not purchase a tandem in 2022 or 2023, and authorize staff to revise the use of 2022 and 2023 Capital Plan funds to purchase a Super Truck in 2022 and a second Super Truck in 2023.
- > Stay the course and continue to purchase one tandem truck per year without purchasing any Super Trucks.

Recommendations

It is the recommendation of staff to not purchase a tandem in 2022 or 2023, and authorize staff to revise the 2022 and 2023 Capital Plan funds as shown in Option 2 above and purchase a Super Truck in 2022 and a second Super Truck in 2023.

To: Goodhue County Board

From: Goodhue County Sexual Assault Multi- Disciplinary Action Response Team (SMART)

Subject: Sexual Assault Awareness Month

Date: March 22, 2022

The Goodhue County SMART was formed 15 years ago and the mission of the SMART is to foster a unified interagency, survivor centered, and culturally competent response to those experiencing sexual violence. Current members of the Goodhue County Safe Harbor Protocol Team in include: HOPE Coalition, Red Wing Police Department, Lake City Police Department, Goodhue County Health & Human Services (Child Protection and Public Health), Minnesota Department of Corrections (DOC), Mayo Clinic Health Systems- Red Wing, Goodhue County Attorney's Office, Goodhue County Sheriff's Office, Covered Bridge Family Resources, and Minnesota State College Southeast.

The attached Proclamation for Sexual Assault Awareness Month highlights that sexual violence can impact all residents and it is a community responsibility to work together to educate others about what can be done to prevent sexual assault and how to support survivors.

The members of the Goodhue County SMART ask the Goodhue County Board to sign the attached Proclamation, recognizing April as Sexual Assault Awareness Month.

Proclamation in Recognition of Sexual Assault Awareness Month

Whereas, sexual violence is a major public health, human rights and social justice issue that impacts every person in Goodhue County.

Whereas, nationally one in three women and one in four men will experience some form of sexual violence in their lifetime; and

Whereas, Sexual Assault Awareness Month draws attention to the fact that sexual violence is widespread and has implications for every community member; and

Whereas, the purpose of Sexual Assault Awareness Month is to raise public awareness about sexual violence, educate our community on how to prevent it and share resources available to those impacted by sexual assault.

Whereas, there is compelling evidence that we can be successful in reducing sexual violence through prevention education, increased awareness, and holding perpetrators who commit acts of violence responsible for their actions; and

Whereas, we should start the conversation about consent and healthy relationships when our children are young and continue having these discussions throughout the course of our lives, and

Whereas, ending sexual violence is a community responsibility. We must work together to educate our community about what can be done to prevent sexual assault and how to support survivors; and

Whereas, anyone can be a leader in preventing and ending sexual violence. As employers, educators, parents, and friends, we all have an obligation to uphold the basic principle that every individual should be free from violence and fear; and

Now therefore, be it resolved, that the Goodhue County Board, on behalf of all residents of Goodhue County, does hereby proclaim the month of **April 2022**, as

Sexual Assault Awareness Month

in Goodhue County, to keep our community members safe from this crime and to stand with survivors and victims of sexual assault.

		PLAN REPORT	Johnnan		
	2022	2021	2022	2022	2022
	Budget	Capital	Final	Amount	Budget
	Request	Carryovers	Budget	Expended	Balance
Administration	1,579.00	1,550.00	3,129.00	0.00	3,129.00
Attorney	3,904.00	185,550.00	189,454.00	0.00	189,454.00
Courts	28,009.00		28,009.00	0.00	28,009.00
Court Services	866.00		866.00	0.00	866.00
Extension	1,732.00		1,732.00	0.00	1,732.00
Facilities Maintenance	38,102.00	171,190.00	209,292.00	61,906.00	147,386.00
Finance & Taxpayer Services	152,672.00	123,487.00	276,159.00	7,235.00	268,924.00
Fleet	24,780.00	48,000.00	72,780.00	0.00	72,780.00
Health & Human Services	65,349.00		65,349.00	0.00	65,349.00
Human Resources	1,579.00		1,579.00	0.00	1,579.00
Information Technology	256,805.00	163,896.00	420,701.00	0.00	420,701.00
Planning/Building/Zoning/EH	12,323.00	33,450.00	45,773.00	26,462.16	19,310.84
Public Works	923,725.00	304,468.00	1,228,193.00	0.00	1,228,193.00
Recorder	27,499.50		27,499.50	0.00	27,499.50
Sheriff:					
ADC	89,150.00	10,850.00	100,000.00	13,690.00	86,310.00
Civil/Patrol Division	752,385.30	71,313.00	823,698.30	150,300.22	673,398.08
Communication Infrastructure	188,797.00		188,797.00	4,340.00	184,457.00
Seasonal B&W	113,315.00	3,000.00	116,315.00	4,091.96	112,223.04
Surveyor/GIS	3,006.00	3,950.00	6,956.00	0.00	6,956.00
Veterans Services	1,760.00		1,760.00	0.00	1,760.00
Waste Management	402,430.00	240,601.00	643,031.00	0.00	643,031.00
Total Capital Plan Budget	3,089,767.80	1,361,305.00	4,451,072.80	268,025.34	4,183,047.46
Future Fund Balance	0.00				0.00
Operating Levy	-195,317.00				0.00
Unassigned Fund Balance	-398,603.50				0.00
2021 Capital Carryover	0.00				0.00
Total Capital Plan Levy	2,495,847.30	1,361,305.00	4,451,072.80	268,025.34	4,183,047.46
		2022.6			
2022 Beleves Femal		2022 Summary			
2022 Balance Forward		\$ 1,674,166.05			
Funding Sources:					
Tax Settlement & Related Aids		A 7.00.41			
Sale of Capital Assets (net)		\$ 7,593.44			
Energy Rebates					
Other Reimbursements					
Transfers: Other Revenue Sources					
2022 Plan Purchases		\$ (268,025.34)			
1/31/2022		\$ 1,413,734.15			

	2022 CAPITAL PLAN	REPORT - SUMI	MARY			
		2022	Amount	Remaining		
Department		Budgeted Amount	Spent as of 1/31/2022	Balance 2022	Original Recommended Account	Vehicle #
'		Amount	1/31/2022	2022	Account	venicie #
Administration	DELL COMPUTER	1,579.00		1,579.00	34-031-000-0000-6480	
	LAPTOP:ADMIN CONF (2021 Carryover)	1,550.00		1,550.00	34-031-000-0000-6480	
		3,129.00	-	3,129.00		
Attorney						
	EPSON PROJECTOR	3,904.00		3,904.00	34-091-000-0000-6480	
	SURFACE PRO (2021 Carryover) SURFACE PRO (2021 Carryover)	1,850.00 1,850.00		1,850.00 1,850.00	34-091-000-0000-6480 34-091-000-0000-6480	
	SURFACE PRO (2021 Carryover)	1,850.00		1,850.00	34-091-000-0000-6480	
	SURFACE PRO (2021 Carryover) SURFACE PRO (2021 Carryover)	1,850.00 1,850.00		1,850.00 1,850.00	34-091-000-0000-6480 34-091-000-0000-6480	
	SURFACE PRO 4 (2021 Carryover)	1,850.00		1,850.00	34-091-000-0000-6480	
	SURFACE PRO 4 (2021 Carryover) DELL LAPTOP: LIBRARY (2021 Carryover)	1,850.00 1,700.00		1,850.00 1,700.00	34-091-000-0000-6480 34-091-000-0000-6480	
	CD PRINTER (2021 Carryover)	900.00		900.00	34-091-000-0000-6432	
	LAW LIBRARY/OFFICE REMODEL (2021 Carryover)	170,000.00		170,000.00	34-091-000-0000-6669	
		189,454.00	-	189,454.00		
Courts						
	(40) WAITING AREA CHAIRS	10,185.00		10,185.00	34-011-000-0000-6669	
	(70) JURY ASSEMBLY CHAIRS	17,824.00 28,009.00		17,824.00 28,009.00	34-011-000-0000-6669	
Court Services	GATEWAY COMPUTER:CONF RM	866.00		866.00	34-255-000-0000-6432	
	GATEVAL CONTROLEN.CONF RIVI	866.00	-	866.00	34-233-000-0000-0432	
Extension Services	COMPUTER	866.00		866.00	34-601-000-0000-6432	
	DELL COMPUTER	866.00		866.00	34-601-000-0000-6432	
		1,732.00	-	1,732.00		
Facilities Maint						
Tuestico munic	21" LAWN MOWER:STS	1,222.00		1,222.00	34-111-000-0000-6480	
	30" LAWN MOWER:STS 60" ROTARY BROOM	1,630.00 5,092.00		1,630.00 5,092.00	34-111-000-0000-6480 34-111-000-0000-6669	
	LAPTOP	1,579.00		1,579.00	34-111-000-0000-6689	
	LAPTOP	1,579.00		1,579.00	34-111-000-0000-6480	
	IT DATA CENTER BACK-UP A/C UNIT GOV CTR REPAIR & CAULK STEPS (2021 Carryover)	27,000.00 30,000.00		27,000.00 30,000.00	34-111-000-0000-6669 34-111-110-0000-6305	
	COMPUTER (2021 Carryover)	1,100.00		1,100.00	34-111-000-0000-6480	
	GOV CTR BD RM TECHNOLOGY UPGRADE (2021 Carryover)	134,712.00	47,407.00	87,305.00	34-111-000-0000-6669	
	GOV CTR BD RM PAINTING ENERGY IMPROVEMENTS (2021 Carryover)	5,378.00	6,700.00	(6,700.00) 5,378.00	34-111-000-0000-6669 34-111-000-0000-6305	
	WORKSTATIONS (Atty new employees)		7,799.00	(7,799.00)	34-111-000-0000-6480	
		209,292.00	61,906.00	147,386.00		
Finance & Taxpayer Services						
	TAX/CAMA SOFTWARE-PHASE 2	245,953.00	7,235.00	238,718.00		
	COMPUTER SOILS MAPS	1,200.00 9,778.00		1,200.00 9,778.00	34-055-000-0000-6480 34-055-000-0000-6669	
	HP M605 PRINTER	917.00		917.00	34-041-000-0000-6432	
	(4) COMPUTERS (6) SURFACE PRO TABLETS: APPRAISERS (2021 Carryover)	4,511.00 11,100.00		4,511.00 11,100.00	34-041-000-0000-6480 34-055-000-0000-6669	
	SURFACE PRO 4 (2021 Carryover)	1,850.00		1,850.00	34-055-000-0000-6480	
	COMPUTER (2021 Carryover)	850.00	7 225 00	850.00	34-055-000-0000-6432	
		276,159.00	7,235.00	268,924.00		
Fleet						
	2013 FORD TAURUS (Fund Balance)	24,780.00		24,780.00	34-130-000-0000-6663	
	ELECTRIC CAR (2021 Carryover) ELECTRIC CAR CHARGING STATION (2021 Carryover)	33,000.00 15,000.00		33,000.00 15,000.00	34-130-000-0000-6663 34-130-000-0000-6663	
	- 1 / /	72,780.00	-	72,780.00		
Health & Human Services						
neutin & numan services	COMPUTERS (18)	29,032.00		29,032.00	34-479-000-0000-6480	
	COMPUTERS (23) (Oper)	36,317.00 65,349.00		36,317.00 65,349.00	34-479-000-0000-6480	
		65,349.00	-	65,349.00		
Human Resources						
	LAPTOP:HR SPARE	1,579.00 1,579.00	-	1,579.00 1,579.00	34-061-000-0000-6480	
		1,379.00		1,579.00		
Information Technology						
	IT CONFERENCE ROOM COMPUTER PHONE CONFERENCE BRIDGE SERVER	800.00 2,500.00		800.00 2,500.00	34-063-000-0000-6432 34-063-000-0000-6480	
	COMPUTER FOR NEW EMPLOYEE	1,750.00		1,750.00	34-063-000-0000-6480	
	IT OFFICE AT LEC	800.00		800.00	34-063-000-0000-6432	
	FIBER CABLE INSTALLATION(1997) FIBER CABLE INSTAL (1997)	22,548.00 3,555.00		22,548.00 3,555.00	34-063-000-0000-6669 34-063-000-0000-6480	
	FIBER-CITY-CB,GOV (1997)	17,065.00		17,065.00	34-063-000-0000-6669	
	ALPINE SAN (2013)	22,478.00		22,478.00	34-063-000-0000-6669	
	COMPUTER (2015) COMPUTER (2015)	866.00 866.00		866.00 866.00	34-063-000-0000-6432 34-063-000-0000-6432	
	COMPUTER (2015)	866.00		866.00	34-063-000-0000-6432	
	COMPUTER:IT (2015) SCANNER (2015)	866.00 837.00		866.00 837.00	34-063-000-0000-6432 34-063-000-0000-6432	
	AS 400 (2015)	42,980.00		42,980.00	34-063-000-0000-6669	
	HP PRINTER (2015)	1,221.00		1,221.00	34-063-000-0000-6480	
	VMWARE HOST SERVER (2012) HW-COMPUTER TABLET	25,463.00 1,884.00		25,463.00 1,884.00	34-063-000-0000-6669 34-063-000-0000-6480	
				866.00		

	2022 CAPITAL PLAN	REPORT - SUM	MARY			
		2022	Amount	Remaining		
Danastanast		Budgeted Amount	Spent as of	Balance 2022	Original Recommended	Vehicle #
Department		Amount	1/31/2022	2022	Account	venicie #
	LENOVO LAPTOP:IT (2014)	1,579.00		1,579.00	34-063-000-0000-6480	
	DELL LAPTOP (2014)	1,579.00		1,579.00	34-063-000-0000-6480	
	COMPUTER (2014) VMWARE HOST SERVER (2017)	1,579.00 15,278.00		1,579.00 15,278.00	34-063-000-0000-6480 34-063-000-0000-6669	
	DELL LAPTOP (2018)	1,579.00		1,579.00	34-063-000-0000-6480	
	VOICE FIREWALL (Fund Balance)	2,000.00		2,000.00	34-063-000-0000-6480	
	VIDEO SECURITY STORAGE (Fund Balance)	15,000.00		15,000.00	34-063-000-0000-6669	
	DATA BACKUP STORAGE (Fund Balance) SECURITY SYSTEM HARDWARE UPGRADES (Fund Balance)	40,000.00 10,000.00		40,000.00 10,000.00	34-063-000-0000-6669 34-063-000-0000-6669	
	NETWORK SECURITY MONITORING (Fund Balance)	20,000.00		20,000.00	34-063-000-0000-6669	
	SWITCH PROJECT:LEC (2014) (2021 Carryover)	38,696.00		38,696.00	34-063-000-0000-6669	
	VMWARE HOST SERVER (2012) (2021 Carryover)	25,000.00		25,000.00	34-063-000-0000-6669	
	TAPE LIBRARY PROJECT (2017) (2021 Carryover)	20,000.00 12,500.00		20,000.00	34-063-000-0000-6669 34-063-000-0000-6669	
	VM HOST (2016) (2021 Carryover) MAIN WIFI (2016) (2021 Carryover)	10,000.00		12,500.00	34-063-000-0000-6669	
	NTWRK SWITCH REFRESH:GOV(2013) (2021 Carryover)	10,000.00		10,000.00	34-063-000-0000-6669	
	VIRTUAL EMAIL ARCHIVE SERVER (2017) (2021 Carryover)	7,000.00		7,000.00	34-063-000-0000-6669	
	SWITCH REFRESH:JUS (2013) (2021 Carryover)	5,700.00		5,700.00	34-063-000-0000-6669	
	CISCO SWITCH: PHS (2011) (2021 Carryover)	5,000.00 5,000.00		5,000.00 5,000.00	34-063-000-0000-6669 34-063-000-0000-6669	
	CISCO SWITCH:ATTY (2011) (2021 Carryover) CISCO SWITCH:COURTS (2011) (2021 Carryover)	5,000.00		5,000.00	34-063-000-0000-6669	
	CISCO SWITCH:IT (2011) (2021 Carryover)	5,000.00		5,000.00	34-063-000-0000-6669	
	CISCO SWITCH:SS (2011) (2021 Carryover)	5,000.00		5,000.00	34-063-000-0000-6669	
	CISCO SWITCH:WELFARE (2011) (2021 Carryover)	5,000.00		5,000.00	34-063-000-0000-6669	
	PW SWITCH (2014) (2021 Carryover)	5,000.00		5,000.00	34-063-000-0000-6669	
		420,701.00	-	420,701.00		
Planning/Building/Zoning &						
Environmental Health						
	CANON SCANNER	2,852.00		2,852.00	34-127-000-0000-6480	
	(3) COMPUTERS	3,360.00		3,360.00	34-127-000-0000-6480	
	COPIER SCANNER 2014 FORD P/U #1441 (2021 Carryover)	6,111.00 30,000.00	26,462.16	6,111.00 3,537.84	34-127-000-0000-6669 34-127-000-0000-6663	
	DELL LAPTOP (2021 Carryover)	1,550.00	20,402.10	1,550.00	34-127-000-0000-6663	
	COMPUTER: IT SCANNER (2021 Carryover)	1,100.00		1,100.00	34-127-000-0000-6480	
	DESKTOP COMPUTER:LUM FRONT COUNTER (2021 Carryover)	800.00		800.00	34-127-000-0000-6432	
		45,773.00	26,462.16	19,310.84		
Public Works	2007 TANDEM TRUCK W/SNOW PLOW	223,885.00		223,885.00	34-340-000-0000-6663	
	05 CAT 140H MOTOR GRADER	250,000.00		250,000.00	34-340-000-0000-6669	
	ROLLER/COMPACTOR	38,703.00		38,703.00	34-340-000-0000-6669	
	2006 FORD F-150 2WD PICKUP	47,753.00		47,753.00	34-340-000-0000-6663	
	2008 FORD PICKUP	47,753.00		47,753.00	34-340-000-0000-6663	
	CREWCAB PICK UP TRUCK I-R P250WJD AIR COMPRESS	69,694.00 28,009.00		69,694.00 28,009.00	34-340-000-0000-6663 34-340-000-0000-6669	
	HP DESIGNJET T1530	9,472.00		9,472.00	34-320-000-0000-6669	
	LAPTOP:PW GARAGE SPARE (2008)	1,579.00		1,579.00	34-330-000-0000-6480	
	LAPTOP (2015)	1,579.00		1,579.00	34-330-000-0000-6480	
	POLYCOM SOUNDSTATION	562.00		562.00	34-330-000-0000-6432	
	DESKTOP TOWER (2018) WORKSTATIONR TOWER (2018)	1,120.00 2,037.00		1,120.00 2,037.00	34-320-000-0000-6480 34-320-000-0000-6480	
	DELL LAPTOP (2018)	1,579.00		1,579.00	34-320-000-0000-6480	
	1986 FORD LT 9000 WATER TRUCK	150,000.00		150,000.00	34-340-000-0000-6663	
	4WD CHEVY EXT CAB TRUCK (Fund Balance 01)	50,000.00		50,000.00	34-340-000-0000-6663	
	KENWORTH SIGN TRUCK (2021 Carryover)	304,468.00 1,228,193.00		304,468.00 1,228,193.00	34-340-000-0000-6663	2103
		1,220,193.00	-	1,220,193.00		
Recorder						
	SERVER/HYPERCACHE MODULE (Fund Balance)	27,499.50			34-101-000-0000-6669	
		27,499.50	-	27,499.50		
Sheriff - ADC	CONVECTION STEAMER	12,500.00		12,500.00	34-207-000-0000-6669	
	HOT FOOD WELL UNIT	1,350.00		1,350.00	34-207-000-0000-6669	
	(3) COMPUTER	3,000.00		3,000.00	34-207-000-0000-6480	
	(2) TASERS: ADC	4,000.00		4,000.00	34-207-000-0000-6480	
	SCANNER	3,000.00		3,000.00	34-207-000-0000-6480	
	13 PORTABEL RADIOS (Fund Balance) ADC BIDIRECTIONAL ANTENNA SYSTEM (Fund Balance)	37,000.00 28,300.00	13,690.00	37,000.00 14,610.00	34-207-000-0000-6480 34-207-000-0000-6669	
	LAPTOP:EXTRA (2021 Carryover)	1,425.00	15,090.00	1,425.00	34-207-000-0000-6669	
	ADC: ITV (2021 Carryover)	1,425.00		1,425.00	34-207-000-0000-6480	
	COMPUTER:INTAKE #3 (2021 Carryover)	1,000.00		1,000.00	34-207-000-0000-6432	
	COMPUTER: CRT HOLDING (2021 Carryover)	1,000.00		1,000.00	34-207-000-0000-6432	
	COMPUTER (2021 Carryover) COMPUTER (2021 Carryover)	1,000.00 1,000.00		1,000.00	34-207-000-0000-6432 34-207-000-0000-6432	
	COMPUTER (2021 Carryover)	1,000.00		1,000.00	34-207-000-0000-6432	
	COMPUTER:INTAKE #2 (2021 Carryover)	1,000.00		1,000.00	34-207-000-0000-6432	
	COMPUTER:INTAKE #1 (2021 Carryover)	1,000.00		1,000.00	34-207-000-0000-6432	
	COMPUTER:SHIFT COMMAND (2021 Carryover)	1,000.00	42.000.00	1,000.00	34-207-000-0000-6432	
		100,000.00	13,690.00	86,310.00		
Sheriff - Civil/Patrol						
	NIGHT VISION MONOCULAR	3,889.65	3,336.50	553.15	34-201-000-0000-6480	
	NIGHT VISION MONOCULAR	3,889.65	3,336.50	553.15	34-201-000-0000-6480	
	SPEED MONITOR TRAILER	14,259.00		14,259.00	34-201-000-0000-6663	2221
	#1725 GRAND CHEROKEE #1722 FORD UTILITY	35,000.00 68,500.00		35,000.00 68,500.00	34-201-000-0000-6663 34-201-000-0000-6663	2221
	#1722 FORD UTILITY #1822 FORD EXPLORER	55,500.00	2,265.25	53,234.75	34-201-000-0000-6663	2228
	#1726 FORD EXPLORER	55,500.00	2,265.25	53,234.75	34-201-000-0000-6663	2224
	#1728 CHEVY TAHOE	43,000.00		43,000.00	34-201-000-0000-6663	2222
	#1821 FORD EXPLORER	56,700.00	2,265.25	54,434.75	34-201-000-0000-6663	2225
į	#1823 FORD EXPLORER	55,500.00	2,265.25	53,234.75	34-201-000-0000-6663	2226

	2022 CAPITAL PLA	AN REPORT - SUMI	VIARY			l
		2022	Amount	Remaining		
Danasterant		Budgeted Amount	Spent as of 1/31/2022	Balance 2022	Original Recommended	Vehicle #
Department		Amount	1/31/2022	2022	Account	venicie i
	#1824 FORD EXPLORER	55,500.00		55,500.00	34-201-000-0000-6663	2227
	POLE CAMERA (2016)	6,000.00		6,000.00	34-201-000-0000-6669	
	HANDHELD LIDAR RADAR (2013)	2,500.00		2,500.00	34-201-000-0000-6480	
	5 GUN SIGHTS (2004)	2,700.00		2,700.00	34-201-000-0000-6480	
	FORENSIC LAPTOP: (2014) FN15 RIFLE WITH SUPPRESSOR (5)	1,700.00 6,750.00		1,700.00 6,750.00	34-201-000-0000-6480 34-201-000-0000-6480	
	GPS TRACKER:INVESTIGATIONS (2017)	1,200.00		1,200.00	34-201-000-0000-6480	
	COMPUTER:(2018)	1,800.00		1,800.00	34-201-000-0000-6480	
	LESS-LETHAL KIT: 2 PEPPERBALL LAUNCHER	2,350.00		2,350.00	34-201-000-0000-6480	
	CAMERA: BEARCAT 25%	8,230.00		8,230.00	34-201-000-0000-6669	
	TACTICAL VEST:	2,700.00		2,700.00	34-201-000-0000-6480	
	BALLISTIC HELMETS: ERT (8) COMMUNICATION HEADSETS: ERT (8)	6,716.00 11,477.00	6,482.48 8,951.08	233.52 2,525.92	34-201-000-0000-6432 34-201-000-0000-6480	
	20 RADIOS (Oper)	107,000.00	3,975.00	103,025.00	34-201-000-0000-6480	
	25 PORTABLE RADIOS (Fund Balance)	136,524.00	111,531.25	24,992.75	34-201-000-0000-6669	
	MOBILE RADIO (Fund Balance)	7,500.00	217.53	7,282.47	34-201-000-0000-6669	
	#1622 CHEVY TAHOE (2021 Carryover)	50,445.00		50,445.00	34-201-000-0000-6663	2126
	#1625 FORD TAURUS (2021 Carryover)	6,993.00	287.88	6,705.12	34-201-000-0000-6663	2122
	#1723 FORD EXPLORER (2021 Carryover)	4,375.00	3,121.00	1,254.00	34-201-000-0000-6663	2123
	COMPUTER (2021 Carryover) COMPUTER (2021 Carryover)	1,750.00 1,750.00		1,750.00 1,750.00	34-201-000-0000-6480 34-201-000-0000-6480	
	COMPUTER (2021 Carryover) COMPUTER (2021 Carryover)	1,750.00		1,750.00	34-201-000-0000-6480	
	COMPUTER (2021 Carryover)	1,000.00		1,000.00	34-201-000-0000-6432	
	COMPUTER (2021 Carryover)	1,000.00		1,000.00	34-201-000-0000-6432	
·	COMPUTER: FRONT DESK (2021 Carryover)	1,000.00		1,000.00	34-201-000-0000-6432	
	COMPUTER (2021 Carryover)	1,000.00		1,000.00	34-201-000-0000-6432	
	COMPUTER (2021 Carryover)	1,000.00	150 200 22	1,000.00 673,398.08	34-201-000-0000-6432	
		823,698.30	150,300.22	6/3,398.08		
eriff - Communications						
eriii - Collilliullications	ASPEN MICROWAVE	61,297.00		61,297.00	34-211-000-0000-6669	
	PAGING QUANTAR: SANDHILL (BU SIREN)	14,000.00		14,000.00	34-211-000-0000-6669	
	RADIO SITE SECURITY ENHANCEMENT	11,500.00	3,440.00	8,060.00	34-211-000-0000-6669	
	CANNON FALLS TANK RECONDITIONING	50,000.00		50,000.00	34-211-000-0000-6669	
	CONSOLETTES (Oper)	48,000.00	900.00	47,100.00	34-211-000-0000-6669	
	TOWER ACCESS CONTROL (Oper)	4,000.00	4 240 00	4,000.00	34-211-000-0000-6669	
		188,797.00	4,340.00	184,457.00		
eriff - Seasonal B&W						
eriii - Jeasonai Dovv	NIGHTVISION BINOCULARS	3,800.00		3,800.00	34-205-000-0000-6480	
	HANDHELD LIDAR RADAR	2,500.00		2,500.00	34-205-000-0000-6480	
	OUTBOARD ENGINE: LOWE BOAT	4,000.00		4,000.00	34-205-000-0000-6480	
	SKI DOO SNOWMOBILE	12,000.00		12,000.00	34-205-000-0000-6669	
	SIDE SONAR: ALUMACRAFT BOAT	3,500.00		3,500.00	34-205-000-0000-6480	
	SIDE SONAR: LOWE BOAT	3,500.00		3,500.00	34-205-000-0000-6480	
	CREW CAB SIDE BY SIDE, WHEELS, TRACKS, MUNSON BOAT (DIVE BOAT) 25%	26,000.00 51,515.00		26,000.00 51,515.00	34-205-000-0000-6669 34-205-000-0000-6669	
	SHERIFF SHED OFFICE CONSTRUCTION	6,500.00	664.96	5,835.04	34-205-000-0000-6669	
	TOUGHPAD:WP BOAT (2021 Carryover)	3,000.00	3,427.00	(427.00)	34-205-000-0000-6480	
	(116,315.00	4,091.96	112,223.04		
rveyor/GIS						
	PICO DRILL	2,089.00		2,089.00	34-103-000-0000-6480	
	XEROX PRINTER	917.00		917.00	34-103-000-0000-6432	
	DELL LAPTOP (2021 Carryover)	1,550.00		1,550.00		
	PUBLIC ACCESS COMPUTER (2021 Carryover) COMPUTER:GIS/SURVEY INTERN (2021 Carryover)	1,400.00 1,000.00		1,400.00 1,000.00	34-103-000-0000-6480 34-103-000-0000-6432	
	SSAN OTEN.OBJ SONVET INTENN (2021 Callyover)	6,956.00	-	6,956.00	5 - 105 000-0000-0432	
		0,550.00		2,330.30		
terans Services						
	COMPUTER:PUBLIC	894.00		894.00	34-121-000-0000-6432	
-	DELL COMPUTER	866.00		866.00	34-121-000-0000-6432	
		1,760.00	-	1,760.00		
aste Management	PARKING LOT	152,775.00		152,775.00	34-398-000-0000-6669	
	2007 MACK HOOK TRUCK	202,370.00		202,370.00	34-398-000-0000-6663	
	30 CY BOX	8,148.00		8,148.00	34-398-000-0000-6669	
	VERTECH CONVEYOR	25,463.00		25,463.00	34-398-000-0000-6669	
	COMPARTMENT ROLLOFF (2012)	12,222.00		12,222.00	34-398-000-0000-6669	
	LAPTOP	1,452.00		1,452.00	34-399-000-0000-6480	
	AMERICAN HORIZON BALER (2021 Carryover)	240,601.00		240,601.00	34-398-000-0000-6669	
		643,031.00	-	643,031.00		
	Total Capital Plan Budget	\$ 4,451,072.80	\$ 268,025.34	\$ 4 183 047 46		
	USE OF FUND BALANCE-2021 BUDGET CARRYOVER	-1,361,305.00	200,023.34	y 4 ,103,047.40		
	OPERATING LEVY	-195,317.00				
	USE OF FUND BALANCE-APPROVED 2022 BUDGET	-398,603.50				
	TRANSFER SHERIFF FORFEITURE/CONTINGENCY	,				
	Capital Plan Levy	6 2 405 047 20	\$ 268,025.34	¢ 4 102 047 46	· · · · · · · · · · · · · · · · · · ·	1

	DEBT SERVICE												
	February 2022												
Date	Description of Activity	Dept. 820	Dept 821	Dept. 825	Dept. 830	Dept. 839	Dept. 840	Dept 845					
2012A G.O. 2014A G.O. CIP 2012B Taxable 2015A G.O. 1997A & B													
		2012A G.O.				1997A & B	Dia V		F. 1 (0 - M - 0				
		Highway	Bonds-Hwy	G.O. Bonds	Citizens Bldg &	G.O. Welch	Prior Years'		End of the Month				
4/1/2222		Projects	Projects	(QECB)	Other CIP	Sewer	Debt Residual	2020 Landfill	Balance				
	Balance Forward	551,822.91	,	,	338,823.50	-	324,081.56	208,190.13	3,135,749.06				
	US Bank-Princ	(430,000.00)	_ , ,		(195,000.00)								
.,,	US Bank-Int	(7,678.75)											
1/31/2022	Balance 1/31/22	114,144.16	64,959.90	819,813.56	(3,176.50)	0.00	324,081.56	208,190.13	1,528,012.81				
2/28/2022	Balance 2/28/22	114,144.16	64,959.90	819,813.56	(3,176.50)	0.00	324,081.56	208,190.13	1,528,012.81				
	2022 Activity	437,678.75	805,718.75	22,338.75	342,000.00	-	-	-	1,607,736.25				
NOTES:	No activity - February												
Department 825	 5, QECB Bonds will contain balances/funds carried	over from prior years	levy. The county budy	gets for the entire y	ear's allocated paym	ent but only pay the	interest.						
-	rtion of the levy for this debt will stay in the depart					,,,							
	uditors, any residual balances should be used to of												
Per bond counse	el, any residual balances can be used to fund proje	ects that would otherw	ise be funded with bor	nd proceeds									

Special Revenue Fund Fund Balance Report February 2022

		2021		2022		2022		2022	Balance
	Balance		Revenue		Expenses		Activity (net)	2/28/2022	
Ditch Fund	\$	421,325.74	\$	-	\$	16,676.57	\$	(16,676.57)	\$ 404,649.17

General Fund Fund Balance Report (Cash Basis) February 2022

Cash on Hand - General Fund Restrictions

Commitments Assignments

Unassigned Fund Balance (Cash on Hand)

\$ 26,950,860.35 (6,750,947.39) (2,847,180.43) (3,314,202.97) \$ 14,038,529.56

	2021	2022	2022	2022		2022	Balance
Restrictions	Balance	Levy	Revenues	Expenses	Α	ctivity (net)	2/28/2022
Unclaimed Funds	\$ 589.94	\$ -	\$ -	\$ -	\$	-	\$ 589.94
Gravel Pit Closure/Restoration	305,728.73	-	5,216.54	-		5,216.54	310,945.27
ARP - American Rescue Plan	4,407,854.09	-	-	20,653.73		(20,653.73)	4,387,200.36
Law Library	260,075.90	-	11,644.00	3,912.51		7,731.49	267,807.39
Attorney's Forfeiture Fund	27,861.91	-	501.20	-		501.20	28,363.11
Attorney Victim/Witness Assistance	6,058.23	-	70.55	-		70.55	6,128.78
Drug Treatment Court	271,367.08	100,000.00	23,098.00	13,061.92		110,036.08	381,403.16
Recorder's Technology Fund	122,951.65	-	13,560.00	-		13,560.00	136,511.65
Recorder's Compliance Fund	232,989.02	-	14,916.00	-		14,916.00	247,905.02
Veterans Operational Grant	8,453.62	-	=	-		-	8,453.62
Veterans Transportation (donations)	(3,729.67)	-	1,509.00	4,860.65		(3,351.65)	(7,081.32)
Buffer Initiative	253,871.00	-	=	-		-	253,871.00
Aquatic Invasive Species Prevention	263,369.51	-	=	10,120.00		(10,120.00)	253,249.51
Sheriff's Forfeiture Fund	=	-	=	-		-	-
Sheriff CounterAct	22,559.80	-	572.09	-		572.09	23,131.89
Sheriff's K-9 Account (donations)	18,713.00	-	1,200.00	-		1,200.00	19,913.00
Gun Permit Application Fees	60,624.78	-	10,340.00	450.71		9,889.29	70,514.07
Sheriff's Contingency	565.00	-	612.50	-		612.50	1,177.50
Enhanced 911 System	313,546.58	-	44,635.39	86,081.79		(41,446.40)	272,100.18
Correction Service Fee	18,756.00	-	480.00	-		480.00	19,236.00
Local Correctional Fees (Adult)	59,684.93	-	9,842.33	-		9,842.33	69,527.26
Restricted Fund Balance	\$ 6,651,891.10	\$ 100,000.00	\$ 138,197.60	\$ 139,141.31	\$	99,056.29	\$ 6,750,947.39

Commitments	2021 Balance	2022 Levy		2022 Revenues		2022 Expenses	^	2022 ctivity (net)		Balance 2/28/2022
	 	 Levy	_	ivevelines	_	Lybeliaea		ctivity (Het)	_	
Land Use/Environmental Ordinance	\$ 158,496.50	\$ -	\$	-	\$	-	\$	-	\$	158,496.50
Petty Cash Change Funds	1,675.00	-		-		-		-		1,675.00
Employee Wellness Committee	6,816.40	=		5,784.86		110.59		5,674.27		12,490.67
Byllesby Dam	18,216.24	-		=		-		-		18,216.24
Compensated Absences	161,527.36	375,000.00		=		7,551.34		367,448.66		528,976.02
27th Payroll	671,741.00	225,000.00		-		-		225,000.00		896,741.00
Tax Court Settlements	226,500.00	=		=		-		=		226,500.00
Natural, tech, human-caused hazards	1,000,000.00	=		-		-		=		1,000,000.00
Tax Forfeited Property Funding	4,085.00	-		-		-		-		4,085.00
Committed Fund Balance	\$ 2,249,057.50	\$ 600,000.00	\$	5,784.86	\$	7,661.93	\$	598,122.93	\$	2,847,180.43

	2021	2022	2022	2022		2022	Balance
Assignments	Balance	Levy	Revenues	Expenses	A	ctivity (net)	2/28/2022
Election Activities	\$ 108,535.67	\$ 35,642.00	\$ 2,865.87	\$ 5,396.97		33,110.90	141,646.57
County Motor Pool	128,336.62	=	6,285.00	3,656.26		2,628.74	130,965.36
Inmate Improvement Fund	106,000.12	=	6,648.09	6,945.85		(297.76)	105,702.36
Employee Training & Development	(7,900.20)	15,000.00	=	700.00		14,300.00	6,399.80
Radio Tower Repairs	63,593.88	20,000.00	=	-		20,000.00	83,593.88
County Program Aid Contingency	1,518,111.00	-	-	-		-	1,518,111.00
Building Contingencies	 1,327,784.00	-	-	-		-	1,327,784.00
Assigned Fund Balance	\$ 3,244,461.09	\$ 70,642.00	\$ 15,798.96	\$ 16,699.08	\$	69,741.88	\$ 3,314,202.97



509 W. Fifth St. Red Wing, MN 55066 Office (651) 385.3001 Fax (651) 385.4873

2023 Draft Budget Calendar

\checkmark	Jan 18	Fiscal Policies Approved
	April 8	Capital Plan distributed to Departments
	May 2	Capital Plan updates due to Finance
	June 7	Capital Plan Committee of the Whole
	June 14	External Agencies presentation to Budget Committee
	July 8	Materials out to all Department Heads
	July 22	Revised Departmental Budgets Due to Administration
	August 11	2023 Draft Budget to County Board
	August 16	Budget Workshop
	Sept 20	Establish 2023 Preliminary Levy
	October	Additional budget meetings if necessary
	November	Additional budget meetings if necessary
	Dec 8	Budget Public Comment Period
		✓ Consider adopting 2023 Levy
		✓ Consider adopting 2023 Capital Plan
	Dec 20	County Board Meeting
		✓ Final meeting to adopt 2023 Levy
		✓ Final meeting to adopt 2023 Capital Plan
	Dec 30	Deadline to Certify Levy to Auditor
	Dec 30	Deadline to Certify TNT Compliance to DOR
	Dec 30	Deadline to Certify Levy Report to DOR

GOODHUE COUNTY BOARD OF COMMISSIONERS

Goodhue County Public Works Project Status Report for April 5, 2022

ROUTE	TYPE OF WORK/PROJECT LOCATION	CURRENT STATUS
	Bidding	
CVT	Cannon Valley Trail Bridge Replacements R0896, R0897, R0899, & R0900	Project to be advertised April 1, 2022. Bid opening to take place on April 19, 2022 @ 10:00 A.M.
	Road Construction	
CSAH 11	CSAH 11: Emergency Bridge Repair Bridge L0463	ICON Constructors, LLC to begin work on March 31, 2022. Work anticipated to be completed by April 8, 2022.
Various	Aggregate Surfacing CR 23, 43, 47, 54, & 59	Project awarded to Bruening Rock Products. Work to begin June 6, 2022.
Various	Seal Coating CSAH 16 & 25 CR 56	Project awarded to ASTECH. Work to begin July 5, 2022.
Various	Traffic Marking County Wide	Project awarded to Sir-Lines-A-Lot. Work to begin May 16, 2022.
Various	2022 Bituminous Paving	Project awarded to Rochester Sand & Gravel. Work to begin July 5, 2022.
Twp	2022 Spring Box Culverts Wanamingo & Kenyon Twp's.	Project awarded to Fitzgerald Excavating & Trucking. Culvert delivery currently affecting project start time. Work anticipated to begin mid-July.
CSAH 9	Bank Stabilization North In-Slope of CSAH 9 from CSAH 7 to the West	Construction completed. Need to final once turf has been established in spring 2022.
CR 44	Bridge L0521	Construction began on August 16, 2021 with grading. Construction completed other than turf establishment and final bridge painting which will be completed in the spring of 2022 when weather conditions are warmer.
CSAH 24	CSAH 24: SEC-N Grading, Aggregate Base & Shouldering, Storm Sewer	Project awarded to Northland Grading & Excavating. The vast majority of the work is complete and the road will be open for traffic with a gravel surface. Project suspended until spring 2022 for turf establishment and minor cleanup.
3 rd Street Cannon Falls	Bridge L5391 Bridge Rehabilitation	The contractor's work for this year is complete. Several minor 'punch list' items will be finished next spring. The bridge is open for traffic.

ROUTE	TYPE OF WORK/PROJECT LOCATION	CURRENT STATUS		
	Maintenance Department			
Various	Bituminous Patching & Repairs CSAH 16	CSAH 16 to be completed spring of 2022.		
Various	Ditch Cleaning CR 49	CR 49 work to continue in 2022.		
Various	Brush Clearing & Trimming	Work to continue through spring 2022.		
	Planning & Studies			
St Paul - Chicago	Great River Rail Commission	The Commission continues to advocate for the Twin Cities – Milwaukee – Chicago Intercity City Passenger Rail Service, or the TCMC Second Train, or the TCMC second train to Chicago. The State Legislature approved funding of \$10 million to provide the final piece of funding for stops at points in southeast Minnesota and Wisconsin. If all plans materialize, rail service could begin as early as 2023.		
Red Rock Corridor	Commuter Rail Planning (RRC Commission)	The Commission determined Bus Rapid Transit to be the best alternative and has adopted the Final Report. An implementation plan for a future extension of the Bus Rapid Transit (BRT) line to Hastings is in various stages of implementation.		
Zip Rail Rochester – Twin Cities High Speed Rail Planning (OCRRA & Mn/DOT)		MnDOT announced their project is "shelved" and no further public work is to be done. A Tier 1 EIS was not completed. A private firm analyzed the feasibility of a zip rail along the same alignment, but their work was non-public and no communication has been made by them for some long time.		

The following is a summary of the claims to be reviewed and approved at the April 05, 2022 board meeting:

01	General Fund	\$ 368,927.61
03	Public Works	\$ 299,935.31
11	Human Service Fund	\$ 21,829.38
12	GC Family Services Collaborative	\$ -
15	County Ditch 1	\$ 1,818.50
21	ISTS	\$ -
25	EDA	\$ 933.00
30	Capital Improvement	\$ -
31	Capital Equipment	\$ -
34	Capital Equipment	\$ 90,417.31
35	Debt Service	\$ -
40	County Ditch	\$ -
61	Waste Management	\$ 14,746.36
62	Recycling Center	\$ -
63	HHW	\$ -
72	Other Agency	\$ 177,475.52
81	Settlement	\$ 739.11
	Totals	\$ 976,822.10

GROSS PAYROLL

(including Employer Related Tax Payments)

Period Ending			Paid Date	Amount
3/4/2022			3/17/2022	\$ 1,111,198.94
Checks (WFXX,WFXX-ACH)		\$	704,181.20	
EFT (Manual Warrants)		\$	272,640.90	
	Total:	\$	976,822.10	

9:37:08AM

Manual Warrants

Warr # Vendor # Vendor Name
12265 2783 Bmo P-Card Payment

Goodhue County

WARRANT REGISTER



Page 1

<u>Amount</u>	Description OBO# On-Behalf-of-	<u>Account Number</u> <u>Nam</u> e	Invoice # From Date	PO# To Date
6.00	Rec Docs: CPayne 2/18 5,259 Olmsted County Pro	25-710-000-0000-6850	Anderson Jill	0
27.83	Maint Supplies 2/24 50,705 Red Wing Ace Hard	01-111-113-0000-6305	Bach Bob	0
900.00	CIT Training 4/25-29 4,056 Mn Cit Officers Ass	01-201-000-0000-6357	Blue Tom	0
166.32	Med Pass Cups 2/3 27,672 Amazon.Com	01-207-240-0000-6434	Bolster Mark	0
48.45	Collar/Lock Protetrs 2/10 4,271 Elite K9 (OBO)	01-201-000-0000-6851	Bowron Matt	0
201.00	Exam/Vacs(Gamble) 1/26 11,268 Black Dog Animal F	01-201-000-0000-6851 Hospital	Bowron Matt	0
181.95	Dog Food/Chw Bone 2/3 15,238 Rochester Feed & 0	01-201-000-0000-6851 Country Store (OBO)	Bowron Matt	0
110.00	K9 Leash 2/8 8,178 K9 Storm Inc (OBC	01-201-000-0000-6851	Bowron Matt	0
9.27	Office Supplies 2/18 27,672 Amazon.Com	01-041-000-0000-6405	Brodie Laura	0
9.52	Electronics duster 2/4 27,672 Amazon.Com	01-041-000-0000-6405	Brodie Laura	0
16.28	Folders,batteries 2/4 27,672 Amazon.Com	01-041-000-0000-6405	Brodie Laura	0
9.27	Office supplies 2/18 27,672 Amazon.Com	01-055-000-0000-6405	Brodie Laura	0
9.53	Electronics duster 2/4 27,672 Amazon.Com	01-055-000-0000-6405	Brodie Laura	0
16.29	Folders,Batteries 2/4 27,672 Amazon.Com	01-055-000-0000-6405	Brodie Laura	0
6.99	USB port covers 2/18 27,672 Amazon.Com	01-071-000-0000-6420	Brodie Laura	0
16.96	UV lights 1/26/22 27,672 Amazon.Com	01-127-129-0000-6405	Brodie Laura	0
359.64	2022 Mural-starter 15,239 Mural (OBO)	11-471-471-0000-6023	Cichosz Maggie	0
88.90	. ,	01-025-000-0000-6420 OBO)	County 1 Goodh	0
121.27	Brochure holder 1/31	01-025-000-0000-6420	County 1 Goodh	0

9:37:08AM

Manual Warrants

Goodhue County

WARRANT REGISTER



Page 2

	<u>Description</u>	Account Number	<u>Invoice #</u>	<u>PO#</u>
<u>Amount</u>	OBO# On-Behalf- 8,758 Displays2Go.com		From Date	To Date
52.50	2022 MAAO Memb: RG	01-055-000-0000-6243	County 2 Goodh	0
	8,929 Murphy USA (C		,	
3.75	MN Assr Lic: MS 2/11	01-055-000-0000-6245	County 2 Goodh	0
	5,507 Mn State Board	Of Assessors	·	
50.00	MN Assr Lic: MS 2/11	01-055-000-0000-6245	County 2 Goodh	0
	5,507 Mn State Board	Of Assessors	·	
3.75	MN Assr Lic: RG 2/11	01-055-000-0000-6245	County 2 Goodh	0
	5,507 Mn State Board	Of Assessors		
3.75	MN Assr Lic: JRH 2/11	01-055-000-0000-6245	County 2 Goodh	0
	5,507 Mn State Board	Of Assessors		
50.00	MN Assr Lic: RG 2/11	01-055-000-0000-6245	County 2 Goodh	0
	5,507 Mn State Board	Of Assessors		
50.00	MN Assr Lic: JRH 2/11	01-055-000-0000-6245	County 2 Goodh	0
	5,507 Mn State Board	Of Assessors		
17.69	Trng Meal: JRH 2/24	01-055-000-0000-6332	County 2 Goodh	0
	9,274 Machine Shed((OBO)		
31.21	Trng Meal MS,JRH 2/23	01-055-000-0000-6332	County 2 Goodh	0
	9,274 Machine Shed((OBO)		
21.30	Trng Meal: MS 2/23	01-055-000-0000-6332	County 2 Goodh	0
	9,274 Machine Shed ((OBO)		
32.00	Trng Meal MS,JRH 2/22	01-055-000-0000-6332	County 2 Goodh	0
	9,274 Machine Shed ((OBO)		
206.16	Trng Hotel: MS 2/22-24	01-055-000-0000-6332	County 2 Goodh	0
	27,262 Holiday Inn			
206.16	Trng Hotel: JRH 2/22-24	01-055-000-0000-6332	County 2 Goodh	0
	27,262 Holiday Inn			
103.08	Trng Hotel: RG 2/22-23	01-055-000-0000-6332	County 2 Goodh	0
	27,262 Holiday Inn			
112.04	Trng Meal RG,JRH,MS 2/22	01-055-000-0000-6332	County 2 Goodh	0
	4,392 Red Lobster (O	BO)		
25.74	Trng Meal MS,JRH 2/21	01-055-000-0000-6332	County 2 Goodh	0
	15,241 Taco Libre (OBC	D)		
25.50	Trng Meal MS,JRH 2/23	01-055-000-0000-6332	County 2 Goodh	0
	15,240 Roccos Pizza (C	OBO)		
475.00	Training: RG 2/7-10/22	01-055-000-0000-6357	County 2 Goodh	0
	3,538 Appraisal Institu	te		
475.00	Training: RG 2/21-24/22	01-055-000-0000-6357	County 2 Goodh	0

9:37:08AM

Manual Warrants

Goodhue County

WARRANT REGISTER



Page 3

<u>Amount</u>	Description OBO# On-Behalf-o 3,538 Appraisal Institute		Invoice # From Date	<u>PO#</u> <u>To Date</u>
44.62	Travel ins BB 2/7	01-105-000-0000-6331	County 2 Goodh	0
	13,959 Allianz Insurance		,	
24.16	Airfare fee BB 3/8&3/11	01-105-000-0000-6331	County 2 Goodh	0
	475 American Airlines	(OBO)		
577.20	Conf Airfare BB 3/8&11	01-105-000-0000-6331	County 2 Goodh	0
	475 American Airlines	(OBO)		
893.00	APCO Membership 2/22	01-209-000-0000-6243	County Dispatc	0
	2,564 Apco Internationa	l Inc		
140.00	PSAP 911 Conf 3/22	01-210-000-0000-6357	County Dispatc	0
	4,948 Minnesota Sheriff	's Association		
215.00	2022 NPELRA Dues	01-061-000-0000-6243	Cushing Meliss	0
	8,219 Npelra			
674.00	HR Gen Job Post 2/22	01-061-000-0000-6290	Cushing Meliss	0
	7,086 Shrm			
26.00	Waste disposal 2/1	01-111-000-0000-6257	Czech Joseph	0
	5,136 Red Wing City-Pu	blic Works		
86.47	Wall paint 2/10	01-111-110-0000-6305	Czech Joseph	0
	59,303 The Sherwin-Willia	ams Company		
100.60	Wall paint 2/7	01-111-110-0000-6305	Czech Joseph	0
	59,303 The Sherwin-Willia	ams Company		
12.31	Adhesive, batteries 1/26	01-111-112-0000-6305	Czech Joseph	0
	7,919 Menards-Red Wir	ng		
49.95	Wall Paint 2/3	01-111-112-0000-6305	Czech Joseph	0
	59,303 The Sherwin-Willia	ams Company		
27.98	Emerg gen glycol 2*/40	01-111-115-0000-6304	Czech Joseph	0
	50,705 Red Wing Ace Ha	rdware		
9.99	Lumber 2/24	01-111-115-0000-6305	Czech Joseph	0
	50,705 Red Wing Ace Ha	ırdware		
87.20	#2027 Oil/Rot Tires 2/24	01-201-000-0000-6303	Englund Dan	0
	9,698 Zumbrota Ford			
88.00	Forensic Symp 4/29	01-201-000-0000-6357	Englund Dan	0
	7,864 Mayo Clinic			
59.04	LP Gas/Dive Trng 2/14	01-205-234-0000-6420	Englund Dan	0
	4,818 Red Wing Tree Se	ervice Inc		
9.00	#1921 Car Wash 2/16	01-201-000-0000-6303	Erdman Mike	0
	6,523 Northtown Car Wa	ash		
9.00	#1921 Car Wash 2/4	01-201-000-0000-6303	Erdman Mike	0

9:37:08AM

Goodhue County

WARRANT REGISTER

INTEGRATED FINANCIAL SYSTEMS

Page 4

Manual Warrants

		<u>Description</u>	Account Number	Invoice #	PO#
Warr # Vendor # Vendor Name	<u>Amount</u>	OBO# On-Be 6,523 Northtown	<u>half-of-Nam</u> e Car Wash	From Date	To Date
	415.20	Conf Lodging 2/1-2/4 27,262 Holiday In	01-201-000-0000-6332 n	Erdman Mike	0
	109.80	- Refund:Conf Ldg 2/1-2/4 27,262 Holiday In	01-201-000-0000-6332 n	Erdman Mike	0
	4.72	Ovrnght Meal 2/4 27,262 Holiday In	01-201-000-0000-6332 n	Erdman Mike	0
	27.06	Ovrnght Meal 2/3 27,262 Holiday In	01-201-000-0000-6332 n	Erdman Mike	0
	8.89	Ovrnght Meal 2/3 27,262 Holiday In	01-201-000-0000-6332 n	Erdman Mike	0
	20.78	Ovrnght Meal 2/2 27,262 Holiday In	01-201-000-0000-6332 n	Erdman Mike	0
	88.00	Forensic Symp 4/29 7,864 Mayo Clini	01-201-000-0000-6357 c	Erdman Mike	0
	6.99	Hardware - rivets 2/18 50,705 Red Wing	01-111-000-0000-6305 Ace Hardware	Fladhammer Bri	0
	8.19	Drawer slides 2/17 7,919 Menards-F	01-111-116-0000-6305 Red Wing	Fladhammer Bri	0
	53.96	Batteries & supplies 2/3 50,705 Red Wing	01-111-116-0000-6420 Ace Hardware	Fladhammer Bri	0
	57.95	Vacuum parts 2/8 11,792 Proteam S	01-111-110-0000-6304 store (OBO)	Foster Pat	0
	13.70	Floor scrub prts 2/18 14,368 Runnings	01-111-110-0000-6304	Foster Pat	0
	57.00	Custodial supplies 2/9 1,047 Arnold's A	01-111-110-0000-6411 Kleen-Tech Co.	Foster Pat	0
	475.96	sensor/ignitor 2/5 13,280 Supplyhou	01-111-112-0000-6304 ise.com (OBO)	Foster Pat	0
	57.00	Custodial supplies 2/9 1.047 Arnold's A	01-111-112-0000-6411 Kleen-Tech Co.	Foster Pat	0
	57.00	Custodial supplies 2/9 1.047 Arnold's A	01-111-115-0000-6411 Kleen-Tech Co.	Foster Pat	0
	57.00	Custodial supplies 2/9 1.047 Arnold's A	01-111-116-0000-6411	Foster Pat	0
	168.00	ADC Supplies 1/26	01-207-000-0000-6411	Foster Pat	0

1,023.28 Custodial Supplies 2/22

1,047 Arnold's A Kleen-Tech Co.

01-207-000-0000-6411

Foster Pat

0

9:37:08AM

Goodhue County

Page 5

0

Goham Jim

INTEGRATED FINANCIAL SYSTEMS

Manual Warrants

Warr # Vendor # Vendor Name

WARRANT REGISTER

	Description	Account Number	Invoice #	PO#
Amount	OBO# On-Behalf-of-I		From Date	To Date
	6,450 Staples Advantage			
14.42	Custodial Supplies 2/22	01-207-000-0000-6411	Foster Pat	0
	6,450 Staples Advantage			
144.24	Detainer Envlps 1/13	01-207-000-0000-6401	Frazier Gwen	0
	27,100 Allegra			
84.14	Batts/Dish Soap/Vingr 2/8	01-207-000-0000-6420	Frazier Gwen	0
	6,464 Walmart			
58.00	Inmate Stamps 1/31	01-207-240-0000-6203	Frazier Gwen	0
	67,100 USPS			
5.94	Food Storage Cont 2/8	01-207-240-0000-6464	Frazier Gwen	0
	6,464 Walmart			
14.10	Deodorant 2/8	01-207-240-0000-6465	Frazier Gwen	0
	6,464 Walmart			
4.94	Dish Soap 2/3	01-207-000-0000-6420	Gagnon Cory	0
	6,464 Walmart			
15.98	HDMI Cable 2/11	01-207-000-0000-6420	Gagnon Cory	0
400.00	27,672 Amazon.Com			
199.99	Utility Cart 2/22	01-207-000-0000-6432	Gagnon Cory	0
740.00	27,672 Amazon.Com	04 007 000 0000 0405	0 0	•
719.20	COVID Tests 2/3	01-207-000-0000-6435	Gagnon Cory	0
400.04	27,672 Amazon.Com	04 007 000 0000 0405	0	•
190.34	COVID Tests 2/1	01-207-000-0000-6435	Gagnon Cory	0
000.00	27,672 Amazon.Com	04 007 000 0000 0405	C C	0
629.30	COVID Tests 2/22	01-207-000-0000-6435	Gagnon Cory	0
620.20	27,672 Amazon.Com COVID Tests 2/22	04 207 000 0000 6435	Gagnon Cory	0
029.30		01-207-000-0000-6435	Gagnon Cory	U
34.00	27,672 Amazon.Com Voluntr Memrl Sign 2/8	01-207-240-0000-6420	Gagnon Cory	0
34.99	27,672 Amazon.Com	01-207-240-0000-0420	Gagnon Cory	U
37 00	Pulse Oximeters(2) 2/2	01-207-240-0000-6434	Gagnon Cory	0
37.30	27,672 Amazon.Com	01-207-240-0000-0434	Gagnon Cory	U
30.66	Tissues/Sand Bags 2/3	01-207-240-0000-6434	Gagnon Cory	0
00.00	6,464 Walmart	0. 20. 2.0 0000 0.0.	Gagneri Gory	· ·
59.19	,	01-207-240-0000-6464	Gagnon Cory	0
33.10	6,464 Walmart			Ŭ
20.00	Tracfone 2/4	01-207-240-0000-6464	Gagnon Cory	0
	64,551 Target		5 - ,	-
	· · · · · · · · · · · · · · · · · · ·			

01-201-000-0000-6851

70.07 Vaccs(Halo) 2/3

9:37:08AM

Goodhue County
WARRANT REGISTER

INTEGRATED FINANCIAL SYSTEMS

Page 6

Manual Warrants

	Description	Account Number	Invoice #	<u>PO#</u>
<u>Amount</u>	OBO# On-Behalf-of-	<u>Nam</u> e	From Date	To Date
	11,268 Black Dog Animal H	lospital		
14.95	K9 Exp/Pail 2/10	01-201-000-0000-6851	Goham Jim	0
	7,919 Menards-Red Wing			
16.05	K9 Exp/Pail 2/10	01-201-000-0000-6851	Goham Jim	0
	7,919 Menards-Red Wing			
16.05 -	Refund: K9/Exp Pail 2/10	01-201-000-0000-6851	Goham Jim	0
	7,919 Menards-Red Wing			
50.00	2022 Conc Paving Conf Reg-JG/C	03-320-000-0000-6357	Goodhue County	0
	4,598 Paypal (OBO)			
155.00	SWPPP Recert-Dmarty 2/1	03-320-000-0000-6357	Goodhue County	0
	14,028 U of M Cont Learnir	ng (OBO)		
150.00	Pvmnt Presrv Trng 4/7-28	03-320-000-0000-6357	Goodhue County	0
	14,028 U of M Cont Learnir			
139.31	Plan/Bind-CWersal 2/11	03-320-000-0000-6405	Goodhue County	0
	14,521 Franklin Planner (O	BO)		
25.00 -	· Refund-GI 2/17	03-330-000-0000-6357	Goodhue County	0
	4,598 Paypal (OBO)			
25.00	2022 Conc Paving Conf Reg-GI	03-330-000-0000-6357	Goodhue County	0
	4,598 Paypal (OBO)			
46.36	Marker/Pens 2/1	03-330-000-0000-6405	Goodhue County	0
	27,672 Amazon.Com			
7.79	Paper Clips	03-330-000-0000-6405	Goodhue County	0
	27,672 Amazon.Com			
26.57	Adapto-GI 2/3	03-330-000-0000-6405	Goodhue County	0
	27,672 Amazon.Com			
39.33	File Folders/Labels 2/9	03-330-000-0000-6405	Goodhue County	0
	27,672 Amazon.Com			
74.06	#2124 Oil/Rot Tires 2/4	01-201-000-0000-6303	Grabau Mitch	0
	8,180 Bird's Auto Repair			
53.50	Fire Ext Rechg 2/7	01-201-000-0000-6304	Grabau Mitch	0
44.00	15,441 Mississippi Welders			
11.00	Car wash #2012 2/4	01-130-000-0000-6303	Hammond Alison	0
	3,918 Main Street Car Wa			
107.25	JTourney CEU's Lic 2/9	11-430-700-0010-6357	Hammond Alison	0
10.10	38,400 Minnesota Social Se			
10.40	Cost related to FC 1/31	11-430-710-3810-6058	Hammond Alison	0
74.00	3,293 Mcdonald's (OBO)	44 400 740 0040 0050		•
74.00	Cost Related to FC 2/14	11-430-710-3810-6058	Hammond Alison	0

9:37:08AM

Manual Warrants

Goodhue County

WARRANT REGISTER



Page 7

Amount	<u>Description</u> OBO# On-Behalf-of-	Account Number	Invoice # From Date	<u>PO #</u> To Date
Amount	1,432 Johnson Tire Service		Fioni Date	10 Date
50.00	Cost Related to FC 1/31	11-430-710-3810-6058	Hammond Alison	0
00.00	4,118 Kwik Trip (OBO)			ŭ
20.00	Cost Related to FC 1/31	11-430-710-3810-6058	Hammond Alison	0
	4,118 Kwik Trip (OBO)			
385.00	CPR Trnr/Trng 3/9	01-201-000-0000-6357	Hanson Breanna	0
	15,242 CPR Certified Train	er (OBO)		
430.88	ERT 1st Aid Kits(6) 2/4	01-201-000-0000-6867	Hanson Josh	0
	14,025 N American Rescue	e (OBO)		
64.20	Copy Paper 2/15	01-281-280-0000-6402	Hanson Josh	0
	27,672 Amazon.Com			
175.00 -	- Refund: Tact Vest 2/2	34-201-000-0000-6480	Hanson Josh	0
	14,468 ADS Inc (OBO)			
2,519.77	Tactical Vest:Ayres 1/31	34-201-000-0000-6480	Hanson Josh	0
	14,468 ADS Inc (OBO)			
36.78	#1726 Fuel 1/26	01-201-000-0000-6567	Harris John	0
	4,118 Kwik Trip (OBO)			
71.42	#1821 Oil Chg/Bulbs 2/11	01-201-000-0000-6303	Hofschulte Jen	0
	6,635 Beck's Auto Repair	LLC		
524.70	Fishing Poles(50) 2/5	01-201-000-0000-6883	Hofschulte Jen	0
	14,280 Zebco Sales Comp	any (OBO)		
322.87	Hockey Pucks(100) 2/5	01-201-000-0000-6883	Hofschulte Jen	0
	15,243 Custom Hockey Pu	ck.Com (OBO)		
21.50	Coffee w/a Deputy 2/16	01-201-000-0000-6883	Hofschulte Jen	0
	12,672 Mandy's Coffe and	Cafe (obo)		
14.38	Tally Counter 2/11	01-201-000-0000-6420	Holst Kristine	0
	27,672 Amazon.Com			
278.06	Dumbbell Racks 1/27	01-201-000-0000-6432	Holst Kristine	0
	27,672 Amazon.Com			
79.80	Speakerphone 2/10	01-207-000-0000-6432	Holst Kristine	0
	27,672 Amazon.Com			
1,275.00	2022 Confr: Bryan	01-105-000-0000-6357	Holst Pam	0
	4,136 Esri Inc			
66.52	#2029 Oil Chg 1/26	01-201-000-0000-6303	Howard Brandon	0
	8,180 Bird's Auto Repair			
250.00	BCA Trng 2/1	01-201-000-0000-6357	Howard Brandon	0
	13,624 BCA Training Educ	,		
4.58	Keys(2) 2/15	01-201-000-0000-6420	Howard Brandon	0

9:37:08AM

Goodhue County
WARRANT REGISTER

INTEGRATED FINANCIAL SYSTEMS

Page 8

Manual Warrants

	<u>Description</u>	Account Number	Invoice #	<u>PO#</u>
<u>Amount</u>	OBO# On-Behalf-of-	<u>Nam</u> e	From Date	To Date
	50,705 Red Wing Ace Hard	lware		
2,640.98	Gun Sights(7) 1/27	34-201-000-0000-6480	Howard Brandon	0
	15,244 Primary Arms, LLC	(OBO)		
39.99	Ancestry Membership 2/22	01-201-000-0000-6870	Huneke Jon	0
	14,661 Ancestry.Com (OBC	O)		
131.34	Universal Cork board 2/4	01-255-000-0000-6405	Jaeger Mark	0
	27,672 Amazon.Com			
79.99	Bluetooth Headset 2/2	01-255-000-0000-6405	Jaeger Mark	0
	27,672 Amazon.Com			
13.85	Scotch tape 2/5	01-255-000-0000-6405	Jaeger Mark	0
	27,672 Amazon.Com			
23.00	02/14 WOW snack station	01-061-061-0000-6414	Johnson Gina	0
	6,464 Walmart			
30.68	01/31 WOW Snack Station	01-061-061-0000-6414	Johnson Gina	0
	6,464 Walmart			
39.74	02/23 WOW Snack Station	11-061-061-0000-6414	Johnson Gina	0
	6,464 Walmart			
70.00	#1622 Car Washes 2/12	01-201-000-0000-6303	Johnson Jason	0
	4,118 Kwik Trip (OBO)			
707.48	#1622 Tires(4) Mt&Bal 2/7	01-201-000-0000-6303	Johnson Jason	0
	1,432 Johnson Tire Service	ce Inc.		
30.48	Wipes/Paper Twls 2/19	01-201-000-0000-6420	Johnson Jason	0
	2,701 Pine Island Hardwa	re Hank		
190.00	Training 2/16	01-201-000-0000-6357	Johnson Mike	0
	15,245 Eckberg Lammers I	PC (OBO)		
180.00	#1728 Batt/Wpr Blds 2/18	01-201-000-0000-6303	Kelly Marty	0
	37,305 Midway Auto			
180.00	#1728 Batt/Wpr Blds 2/18	01-201-000-0000-6303	Kelly Marty	0
	37,305 Midway Auto			
180.00 -	Refund:Batt/Wpr Blds 2/18	01-201-000-0000-6303	Kelly Marty	0
	37,305 Midway Auto			
54.10	#2028 Wiper Blades 2/24	01-201-000-0000-6303	Key Jason	0
	8,081 O'Reilly Auto Parts			
900.00	CIT Trng 3/21-25	01-201-000-0000-6357	Key Jason	0
	4,056 Mn Cit Officers Ass	ociation		
55.00	#2023 Fuel 2/8	01-201-000-0000-6567	Kindseth Jay	0
	3,274 Casey's (OBO)			
56.07	#2024 Oil Chg 2/7	01-201-000-0000-6303	Krause Cory	0

9:37:08AM

Manual Warrants

Goodhue County

WARRANT REGISTER



Page 9

Amount	<u>Description</u> OBO# On-Behalf-of-	Account Number	Invoice #	<u>PO #</u> To Date
<u>Amount</u>	10,485 Cannon Auto Repa		<u>From Date</u>	10 Date
85.00	2022 NDAA CLE(2)	01-091-000-0000-6357	Kukowski Julie	0
	8,479 National District Att			
375.00	CLE Bundle: CSchrader 2/11	01-091-000-0000-6357	Kukowski Julie	0
	106 Mn State Bar Assn	- Cle		
100.00	trmt crt gift crds 2/8	01-091-132-4091-6405	Kukowski Julie	0
	4,118 Kwik Trip (OBO)			
24.17	Ovnght Meal 2/3	01-201-000-0000-6332	Kurtti Josh	0
	27,262 Holiday Inn			
7.47	Ovrnght Meal 2/4	01-201-000-0000-6332	Kurtti Josh	0
	4,118 Kwik Trip (OBO)			
39.95	Wall paint 1/31	01-111-110-0000-6305	Lance - Sts Jo	0
	50,705 Red Wing Ace Hard	dware		
25.00	- AMC Tribal Mtg: CFlanders 2/3	01-005-000-0000-6332	Lance Stacy	0
	15,246 Grand Casino Hinc	kley (OBO)		
176.62	AMC Tribal Mtg: CFlanders 2/2	01-005-000-0000-6332	Lance Stacy	0
	15,246 Grand Casino Hinc	kley (OBO)		
37.75	Water Cooler 2/11	01-005-000-0000-6414	Lance Stacy	0
	1,209 Culligan Water Trea	atment of Red Wing		
35.00	2022 Subscription	01-031-000-0000-6244	Lance Stacy	0
	22,150 Grimsrud Publishin	g		
165.21	3	01-111-000-0000-6305	Lance Stacy	0
	27,672 Amazon.Com			
92.18	2012 - OC/A Filter 2/24	01-130-000-0000-6303	Lance Stacy	0
	12,923 Kevin's Service			
51.89	1811 - OC 2/24	01-130-000-0000-6303	Lance Stacy	0
	12,923 Kevin's Service			
22.49	1911 - Wndshld Wipers 2/24	01-130-000-0000-6303	Lance Stacy	0
	12,923 Kevin's Service			
76.64	2014 - OC - TR 2/24	01-130-000-0000-6303	Lance Stacy	0
	12,923 Kevin's Service			_
350.00	1/2022 Equity Meeting Trainer	01-805-000-0000-6278	Lance Stacy	0
101.10	15,133 AmazeWorks (OBC	,		
134.13	Maintenance supplies 2/18	01-111-112-0000-6305	Laska Jeremy	0
40.00	7,919 Menards-Red Wing			
12.60	Exhaust fan sheave 1/31	01-111-113-0000-6304	Laska Jeremy	0
205.07	12,304 TEC Industrial	04 430 000 0000 0400	Loormon: Viii	•
385.27	1st Aid Kits 2/17	01-130-000-0000-6420	Learmann Kim	0

9:37:08AM

Goodhue County
WARRANT REGISTER

INTEGRATED FINANCIAL SYSTEMS

Page 10

Manual Warrants

	<u>Description</u>	Account Number	Invoice #	PO#
<u>Amount</u>	OBO# On-Behalf-of-	<u>Nam</u> e	From Date	To Date
	4,714 McKesson Medical-			
16.65	1st Aid Kits 2/17	01-130-000-0000-6420	Learmann Kim	0
	4,714 McKesson Medical-	Surgical Govt Solutions		
22.98	1st Aid kits 2/20	01-130-000-0000-6420	Learmann Kim	0
	27,672 Amazon.Com			
21.40	1st Aid Kits 2/24	01-130-000-0000-6420	Learmann Kim	0
	6,450 Staples Advantage			
13.74	Pandora 1/31	11-420-600-0010-6209	Learmann Kim	0
	13,345 Pandora (OBO)			
31.44	Office Supplies 2/15	11-420-600-0010-6405	Learmann Kim	0
	27,672 Amazon.Com			
40.28	Office Supplies 2/24	11-420-600-0010-6405	Learmann Kim	0
	6,450 Staples Advantage			
37.23 -	· Office Supplies 2/18	11-420-600-0010-6405	Learmann Kim	0
	6,450 Staples Advantage			
6.71 -	Office Supplies 2/16	11-420-600-0010-6405	Learmann Kim	0
	6,450 Staples Advantage			
55.62	Office Supplies 2/10	11-420-600-0010-6405	Learmann Kim	0
	6,450 Staples Advantage			
45.38	Office Supplies 1/27	11-420-600-0010-6405	Learmann Kim	0
	6,450 Staples Advantage			
17.24	Office Supplies 2/10	11-420-600-0010-6405	Learmann Kim	0
	27,672 Amazon.Com			
18.71	Office Supplies 2/10	11-420-600-0010-6405	Learmann Kim	0
	27,672 Amazon.Com			
220.84	Return Envelopes 2/4	11-420-600-0010-6405	Learmann Kim	0
	11,558 BIMM Sales Corp. (OBO)		
24.45	Office Supplies 2/20	11-420-600-0010-6405	Learmann Kim	0
	27,672 Amazon.Com			
63.70	Office Supplies 2/20	11-420-600-0010-6405	Learmann Kim	0
	27,672 Amazon.Com			
49.99	Office Supplies 2/11	11-420-640-0010-6405	Learmann Kim	0
	27,672 Amazon.Com			
38.71	Office Supplies 2/24	11-420-640-0010-6405	Learmann Kim	0
	6,450 Staples Advantage			
43.60	Office Supplies 1/27	11-420-640-0010-6405	Learmann Kim	0
	6,450 Staples Advantage			
17.98	Office Supplies 2/10	11-420-640-0010-6405	Learmann Kim	0

Warr # Vendor # Vendor Name

9:37:08AM

Goodhue County

WARRANT REGISTER

INTEGRATED FINANCIAL SYSTEMS

Page 11

	Description	Account Number	Invoice #	<u>PO#</u>
<u>Amount</u>	OBO# On-Behalf-of-Normal OBO# On-Behalf-of-Normal OBO# On-Behalf-of-Normal OBO#	<u>Nam</u> e	From Date	To Date
46.02	Return Envelopes 2/4	11-420-640-0010-6405	Learmann Kim	0
	11,558 BIMM Sales Corp. (OBO)		
23.49	Office Supplies 2/20	11-420-640-0010-6405	Learmann Kim	0
	27,672 Amazon.Com			
13.21	Pandora 1/31	11-430-700-0010-6209	Learmann Kim	0
	13,345 Pandora (OBO)			
30.20	Office Supplies 2/15	11-430-700-0010-6405	Learmann Kim	0
	27,672 Amazon.Com			
53.43	Office Supplies 2/10	11-430-700-0010-6405	Learmann Kim	0
	6,450 Staples Advantage			
16.56	Office Supplies 2/10	11-430-700-0010-6405	Learmann Kim	0
	27,672 Amazon.Com			
30.50	Return Envelopes 2/4	11-430-700-0010-6405	Learmann Kim	0
	11,558 BIMM Sales Corp. (,		
61.21	Office Supplies 2/20	11-430-700-0010-6405	Learmann Kim	0
	27,672 Amazon.Com			
500.00	Gas Cards 2/16/2022	11-430-740-3180-6020	Learmann Kim	0
	4,118 Kwik Trip (OBO)			
500.00	Gas Cards 1/28/2022	11-430-740-3180-6020	Learmann Kim	0
	4,118 Kwik Trip (OBO)			
40.00	Office Supplies 1/31	11-467-467-0000-6283	Learmann Kim	0
	13,240 Cognito LLC (OBO)			
23.23	Return Envelopes 2/4	11-479-478-0000-6405	Learmann Kim	0
	11,558 BIMM Sales Corp. (OBO)		
54.16	Return Envelopes 2/4	11-479-479-0000-6405	Learmann Kim	0
	11,558 BIMM Sales Corp. (,		
67.45	Toner 2/17	01-201-000-0000-6402	Magnuson Kim	0
	6,450 Staples Advantage			
127.80	Toner 2/4	01-201-000-0000-6402	Magnuson Kim	0
	6,450 Staples Advantage			
90.10	Misc Office Sppls 2/17	01-201-000-0000-6405	Magnuson Kim	0
	6,450 Staples Advantage			
5.38	Pens 2/17	01-201-000-0000-6405	Magnuson Kim	0
	6,450 Staples Advantage			_
4.69	Scissors 1/31	01-201-000-0000-6405	Magnuson Kim	0
40	6,450 Staples Advantage			_
46.31	Labels/Mrkrs/Stples 1/28	01-201-000-0000-6405	Magnuson Kim	0

9:37:08AM

Goodhue County

WARRANT REGISTER

INTEGRATED FINANCIAL SYSTEMS

Page 12

Warr #	Vendor#	Vendor Name

<u>Amount</u>	Description OBO# On-Behalf-of-N	Account Number Name	Invoice # From Date	<u>PO#</u> <u>To Date</u>
150.40	6,450 Staples Advantage Wall paint 2/23	01-111-110-0000-6305	Mann Mary Rose	0
133.43	59,303 The Sherwin-William		Walli Waly Nose	U
55 00	ARP COVID Incent 2/18	11-467-467-0000-6283	Matter Kayla	0
00.00	64,551 Target		aus tay.a	·
275.00	ARP COVID Incent 2/18	11-467-467-0000-6283	Matter Kayla	0
	64,551 Target		•	
275.00	ARP COVID Incent 2/18	11-467-467-0000-6283	Matter Kayla	0
	64,551 Target			
275.00	ARP COVID Incent 2/18	11-467-467-0000-6283	Matter Kayla	0
	64,551 Target			
530.00	COVID Incentives 2/18	11-467-467-0000-6283	Matter Kayla	0
	64,551 Target			
530.00	COVID Incentives 2/18	11-467-467-0000-6283	Matter Kayla	0
	64,551 Target			
95.85	.com Domain Ren/GCSO 2/11	01-201-000-0000-6270	Matthews Tris	0
	599 Godaddy.Com			
299.00	Drobo: Maint 2/11	01-201-000-0000-6301	Matthews Tris	0
	11,117 Drobo (OBO)			•
50.00	#1825 Oil Chg 2/9	01-201-000-0000-6303	McGuire Tom	0
7.50	37,305 Midway Auto	44 420 740 2070 0000	Manahharati Amar	0
7.59	PSOP 2/10/2022	11-430-710-3670-6020	Mershbrock Amy	0
4.42	4,118 Kwik Trip (OBO) PSOP 2/18/2022	11-430-710-3670-6020	Mershbrock Amy	0
4.42	6,464 Walmart	11-430-7 10-3070-0020	Weishbrock Arriy	U
50.00	PSOP 2/8/2022	11-430-710-3670-6020	Mershbrock Amy	0
30.00	6.464 Walmart	11-400-7 10-0070-0020	Weishbrook Army	O
200 00	PSOP 2/7/2022	11-430-710-3670-6020	Mershbrock Amy	0
	6,464 Walmart		,,	-
36.50	PSOP 2/18/2022	11-430-710-3670-6020	Mershbrock Amy	0
	27,672 Amazon.Com		•	
25.00	PSOP 2/3/2022	11-430-710-3670-6020	Mershbrock Amy	0
	3,293 Mcdonald's (OBO)			
91.17	PSOP 2/21/2022	11-430-710-3670-6020	Mershbrock Amy	0
	27,672 Amazon.Com			
50.00	PSOP 2/9/2022	11-430-710-3670-6020	Mershbrock Amy	0
	4,118 Kwik Trip (OBO)			
50.00	PSOP 2/4/2022	11-430-710-3670-6020	Mershbrock Amy	0

Warr # Vendor # Vendor Name

9:37:08AM

Goodhue County

WARRANT REGISTER



Page 13

Amazunt	Description	Account Number	Invoice #	<u>PO#</u>
<u>Amount</u>	OBO# On-Behalf-of- 4,118 Kwik Trip (OBO)	<u>nam</u> e	From Date	To Date
25.00	PSOP 2/4/2022	11-430-710-3670-6020	Mershbrock Amy	0
	4,118 Kwik Trip (OBO)		,	
35.00	PSOP 2/11/2022	11-430-710-3670-6020	Mershbrock Amy	0
	15,247 Clay Target League	e (OBO)		
439.99	Desk: Vets 2/2	01-111-000-0000-6669	Redepenning Ti	0
	27,672 Amazon.Com			
40.00	Shredding services 2/1	01-111-110-0000-6257	Redepenning Ti	0
	5,041 Shred Right			
53.69	Floor scrub parts 2/11	01-111-110-0000-6304	Redepenning Ti	0
	8,586 Tennant Sales & Se			
229.67	•	01-111-110-0000-6305	Redepenning Ti	0
	10,599 1000Bulbs.com (O			
97.81	***************************************	01-111-110-0000-6420	Redepenning Ti	0
100.00	6,450 Staples Advantage	04 444 440 0000 0047	Dadanannina Ti	0
100.00	2022 St Elevator license	01-111-112-0000-6247	Redepenning Ti	0
14 22	1,814 Dept of Labor & Ind Custodial supplies 1/25	01-111-115-0000-6411	Redepenning Ti	0
14.32	6,450 Staples Advantage	01-111-113-0000-0411	Redepenning 11	U
426.06	Custodial supplies 1/25	01-111-115-0000-6411	Redepenning Ti	0
420.00	6,450 Staples Advantage	01-111-113-0000-0411	redepenning 11	O
20.00	Boiler license-BBach 2/7	01-111-116-0000-6245	Redepenning Ti	0
_0.00	1,814 Dept of Labor & Ind			· ·
188.99	Light bulbs 2/22	01-111-116-0000-6421	Redepenning Ti	0
	14,578 Service Lighting (OI	BO)	, ,	
47.50	#1926 Oil Chg 2/1	01-201-000-0000-6303	Riegelman Tyle	0
	37,305 Midway Auto			
900.00	CIT Training 4/25-29	01-201-000-0000-6357	Riegelman Tyle	0
	4,056 Mn Cit Officers Asse	ociation		
50.58	#1824 Oil Chg 2/9	01-201-000-0000-6303	Roberts Rod	0
	5,184 Ds Auto Care, Inc. ((OBO)		
30.40	#1822 Fuel 1/31	01-201-000-0000-6567	Rogers Tyler	0
	4,118 Kwik Trip (OBO)			
39.30	#1822 Fuel 1/26	01-201-000-0000-6567	Rogers Tyler	0
	4,118 Kwik Trip (OBO)			
30.30	#1822 Fuel 2/1	01-201-000-0000-6567	Rogers Tyler	0
	4,118 Kwik Trip (OBO)	04 004 000 0000 0507	D T. !	_
26.73	#1822 Fuel 1/31	01-201-000-0000-6567	Rogers Tyler	0

9:37:08AM

Goodhue County
WARRANT REGISTER

INTEGRATED FINANCIAL SYSTEMS

Page 14

Manual Warrants

A	<u>Description</u>	Account Number	Invoice #	<u>PO#</u>
<u>Amount</u>	OBO# On-Behalf-of- 12,646 61 Express Fronten		From Date	To Date
38.25	#1822 Fuel 1/28	01-201-000-0000-6567	Rogers Tyler	0
	12,646 61 Express Fronten		3 ,	
50.00	2/1 Bill Med/Bus Crd	11-463-463-0000-6010	Smith Denise	0
	209 Metro Transit			
0.25	PS/ALI 2/2022	01-025-000-0000-6201	Smith John	0
	11,439 CenturyLink			
2.66	DID Numbers 1/19-2/18/22	01-025-000-0000-6201	Smith John	0
	11,439 CenturyLink			
0.26	PRI Svc Chg 1/19-2/18/22	01-025-000-0000-6201	Smith John	0
	11,439 CenturyLink			
1.60	PRI 2/2022	01-025-000-0000-6201	Smith John	0
	11,439 CenturyLink			
1.60	PRI 2/2022	01-025-000-0000-6201	Smith John	0
	11,439 CenturyLink			
51.22	Cell Phone 1/3-2/2/22	01-031-000-0000-6202	Smith John	0
	3,418 Verizon Wireless			
175.05	Cellular Data 12/26/21-1/25/22	01-055-000-0000-6206	Smith John	0
	3,418 Verizon Wireless			
40.01	Cell Phone 1/3-2/2/22	01-055-000-0000-6206	Smith John	0
	3,418 Verizon Wireless			
46.22	Cell Phone 1/3-2/2/22	01-061-000-0000-6202	Smith John	0
	3,418 Verizon Wireless			
61.11	PS/ALI 2/2022	01-063-000-0000-6201	Smith John	0
	11,439 CenturyLink			
781.23	Long Distance 1/4-2/3/22	01-063-000-0000-6201	Smith John	0
00.70	11,020 CenturyLink (Phoer	·	0 '' 1 1	•
38.76	Court Admin 1/4-2/3/22	01-063-000-0000-6201	Smith John	0
FC 70	11,020 CenturyLink (Phoer	·	Consider Jahan	0
56.70	Police 1/4-2/3/22	01-063-000-0000-6201	Smith John	0
3.19	11,020 CenturyLink (Phoer PubDef 1/4-2/3/22	,	Cmith John	0
3.19	11,020 CenturyLink (Phoer	01-063-000-0000-6201	Smith John	U
661.29	DID Numbers 1/19-2/18/22	01-063-000-0000-6201	Smith John	0
001.29	11,439 CenturyLink	01-003-000-0000-0201	Sillili Jolii	U
64.08	PRI Svc Chg 1/19-2/18/22	01-063-000-0000-6201	Smith John	0
04.00	11,439 CenturyLink	01-000-000-0201	Gillian John	U
308 42	PRI 2/2022	01-063-000-0000-6201	Smith John	0
330.72	I I W LILULL	3. 330 300 3000 0201	Ciliai Goilli	0

9:37:08AM

Manual Warrants

Goodhue County

WARRANT REGISTER



Page 15

<u>Amount</u>	Description OBO# On-Behalf-of-I	Account Number	Invoice # From Date	<u>PO#</u> To Date
ranount	11,439 CenturyLink	vam e	1 TOITI Bate	10 Date
398.42	PRI 2/2022	01-063-000-0000-6201	Smith John	0
	11,439 CenturyLink			
527.15	SO Add'l Lines 1/19-2/18/22	01-063-000-0000-6201	Smith John	0
	11,439 CenturyLink			
46.22	Cell Phone 1/3-2/2/22	01-063-000-0000-6202	Smith John	0
	3,418 Verizon Wireless			
94.99	Internet 02/22	01-063-000-0000-6209	Smith John	0
	5,234 HBC			
2,561.00	2022 GOTOMEETING	01-063-000-0000-6270	Smith John	0
	14,119 LogMein (OBO)			
333.00 -	· Error, charged in Jan 1/28	01-063-000-0000-6270	Smith John	0
	14,939 Captivated, LLC			
23.96	Coffee Bsmt Brkrm 2/7	01-063-000-0000-6405	Smith John	0
	6,464 Walmart			
20.96 -	Refund 2/18	01-063-000-0000-6405	Smith John	0
	6,450 Staples Advantage			
32.28	Office Supplies 2/15	01-063-000-0000-6405	Smith John	0
	6,450 Staples Advantage			
30.36	Monitor Cables 2/7	01-063-000-0000-6432	Smith John	0
	27,672 Amazon.Com			
870.00	Replace Headsets(3) 2/16	01-063-000-0000-6432	Smith John	0
	27,672 Amazon.Com			
129.99	Supplies/Keybrd 1/27	01-063-000-0000-6432	Smith John	0
	27,672 Amazon.Com			
41.22	Cell Phone 1/3-2/2/22	01-091-000-0000-6202	Smith John	0
	3,418 Verizon Wireless			
41.22	Cell Phone 1/3-2/2/22	01-091-132-0000-6202	Smith John	0
	3,418 Verizon Wireless			
96.21		01-103-000-0000-6202	Smith John	0
00.04	3,418 Verizon Wireless	04 400 000 0000 0000	0 11 1 1	•
80.04	Cellular Data 1/3-2/2/22	01-103-000-0000-6206	Smith John	0
450.00	3,418 Verizon Wireless	04 400 000 0000 0000	OMar. Lada	0
150.08		01-103-000-0000-6206	Smith John	0
440.40	3,418 Verizon Wireless	04 444 000 0000 6202	Cmith John	^
448.42	Cell Phone 1/3-2/2/22	01-111-000-0000-6202	Smith John	0
07 44	3,418 Verizon Wireless Cell Phone 1/3-2/2/22	01-121-000-0000-6202	Smith John	0
01.44	Gell Filotte 1/3-2/2/22	01-121-000-0000-0202	Simul John	U

Warr # Vendor # Vendor Name

9:37:08AM

Goodhue County

WARRANT REGISTER

INTEGRATED FINANCIAL SYSTEMS

Page 16

	<u>Description</u>	Account Number	Invoice #	<u>PO#</u>
<u>Amount</u>	OBO# On-Behalf-of-	<u>Nam</u> e	<u>From Date</u>	<u>To Date</u>
40.01	3,418 Verizon Wireless Cellular Data 1/3-2/2/22	01-121-000-0000-6206	Smith John	0
40.01	3.418 Verizon Wireless	01-121-000-0000-0200	Silliui Joilii	U
92.44	Cell Phone 1/3-2/2/22	01-127-127-0000-6202	Smith John	0
92.44	3,418 Verizon Wireless	01-127-127-0000-0202	Silliui Joilli	U
137 /3	Cell Phone 1/3-2/2/22	01-127-129-0000-6202	Smith John	0
137.43	3,418 Verizon Wireless	01-121-129-0000-0202	Offiliar John	0
1 810 <i>4</i> 5	Cell Phone 1/3-2/2/22	01-201-000-0000-6202	Smith John	0
1,010.40	3,418 Verizon Wireless	01-201-000-0000-0202	Offiliar doffir	o o
1 440 36	Cellular Data 1/3-2/2/22	01-201-000-0000-6206	Smith John	0
1,440.00	3.418 Verizon Wireless	01 201 000 0000 0200	Omiti Comi	o o
280.08	Cellular Data 12/26/21-1/25/22	01-201-000-0000-6206	Smith John	0
200.00	3,418 Verizon Wireless	0. 20. 000 0000 0200		· ·
82.44	Cell Phone 1/3-2/2/22	01-205-000-0000-6202	Smith John	0
	3,418 Verizon Wireless			_
122.63	Cellular Data 1/3-2/2/22	01-205-000-0000-6206	Smith John	0
	3,418 Verizon Wireless			
35.01	Cellular Data 12/26/21-1/25/22	01-205-000-0000-6206	Smith John	0
	3,418 Verizon Wireless			
234.41	Cell Phone 1/3-2/2/22	01-207-000-0000-6202	Smith John	0
	3,418 Verizon Wireless			
40.03	Cellular Data 1/3-2/2/22	01-209-000-0000-6206	Smith John	0
	3,418 Verizon Wireless			
35.01	Cellular Data 12/26/21-1/25/22	01-209-000-0000-6206	Smith John	0
	3,418 Verizon Wireless			
99.97	Internet 02/22	01-209-000-0000-6209	Smith John	0
	5,234 HBC			
206.10	Cell Phone 1/3-2/2/22	01-210-000-0000-6202	Smith John	0
	3,418 Verizon Wireless			
40.01	Cellular Data 1/3-2/2/22	01-210-000-0000-6206	Smith John	0
	3,418 Verizon Wireless			
35.01	Cellular Data 12/26/21-1/25/22	01-210-000-0000-6206	Smith John	0
	3,418 Verizon Wireless			
263.19	Cell Phone 1/3-2/2/22	01-255-000-0000-6202	Smith John	0
	3,418 Verizon Wireless			
4.47	SMS Texting 2/2022	01-255-000-0000-6270	Smith John	0
	14,939 Captivated, LLC			
41.22	Cell Phone 1/3-2/2/22	01-281-280-0000-6202	Smith John	0

9:37:08AM

Manual Warrants

Goodhue County

WARRANT REGISTER



Page 17

A	<u>Description</u>	Account Number	Invoice #	<u>PO#</u>		
Amount	Amount OBO# On-Behalf-of-Name From Date To Date 3.418 Verizon Wireless					
26.02	Cellular Data 12/26/21-1/25/22	01-281-280-0000-6206	Smith John	0		
20.02	3,418 Verizon Wireless	01 201 200 0000 0200	Offiliar Collin	· ·		
40.01	·	01-281-280-0000-6206	Smith John	0		
	3.418 Verizon Wireless			-		
46.22	Cell Phone 1/3-2/2/22	01-601-000-0000-6202	Smith John	0		
	3,418 Verizon Wireless					
123.66	Cell Phone 1/3-2/2/22	03-310-000-0000-6202	Smith John	0		
	3,418 Verizon Wireless					
120.03	Cellular Data 1/3-2/2/22	03-310-000-0000-6202	Smith John	0		
	3,418 Verizon Wireless					
231.10	Cell Phone 1/3-2/2/22	03-320-000-0000-6202	Smith John	0		
	3,418 Verizon Wireless					
90.04	Cellular Data 1/3-2/2/22	03-320-000-0000-6206	Smith John	0		
	3,418 Verizon Wireless					
92.44	Cell Phone 1/3-2/2/22	03-330-000-0000-6202	Smith John	0		
	3,418 Verizon Wireless					
46.22	Cell Phone 1/3-2/2/22	03-340-000-0000-6202	Smith John	0		
	3,418 Verizon Wireless					
5.10	PS/ALI 2/2022	11-420-600-0010-6201	Smith John	0		
	11,439 CenturyLink					
249.01	Welfare IMU 1/4-2/3/22	11-420-600-0010-6201	Smith John	0		
11,020 CenturyLink (Phoenix)						
55.23	DID Numbers 1/19-2/18/22	11-420-600-0010-6201	Smith John	0		
	11,439 CenturyLink					
5.35	PRI Svc Chg 1/19-2/18/22	11-420-600-0010-6201	Smith John	0		
	11,439 CenturyLink					
33.28	PRI 2/2022	11-420-600-0010-6201	Smith John	0		
	11,439 CenturyLink					
33.28	PRI 2/2022	11-420-600-0010-6201	Smith John	0		
	11,439 CenturyLink					
128.66	Cell Phone 1/3-2/2/22	11-420-600-0010-6202	Smith John	0		
	3,418 Verizon Wireless			•		
70.02	Cellular Data 12/26/21-1/25/22	11-420-600-0010-6206	Smith John	0		
4.00	3,418 Verizon Wireless		.			
1.62	PS/ALI 2/2022	11-420-640-0010-6201	Smith John	0		
00.77	11,439 CenturyLink	44 420 640 0040 6204	Consider Labor	^		
82.77	Welfare Child Supp 1/4-2/3/22	11-420-640-0010-6201	Smith John	0		

9:37:08AM

Manual Warrants

Goodhue County

WARRANT REGISTER



Page 18

<u>Amount</u>	Description OBO# On-Behalf-of-	<u>Account Number</u> Name	Invoice # From Date	<u>PO#</u> To Date	
11,020 CenturyLink (Phoenix)					
17.52	DID Numbers 1/19-2/18/22	, 11-420-640-0010-6201	Smith John	0	
	11,439 CenturyLink				
1.70	PRI Svc Chg 1/19-2/18/22	11-420-640-0010-6201	Smith John	0	
	11,439 CenturyLink				
10.56	PRI 2/2022	11-420-640-0010-6201	Smith John	0	
	11,439 CenturyLink				
10.56	PRI 2/2022	11-420-640-0010-6201	Smith John	0	
	11,439 CenturyLink				
42.19	PRI 2/2022	11-430-700-0010-6201	Smith John	0	
	11,439 CenturyLink				
6.47	PS/ALI 2/2022	11-430-700-0010-6201	Smith John	0	
	11,439 CenturyLink				
230.27	Welfare Soc Svc 1/4-2/3/22	11-430-700-0010-6201	Smith John	0	
	11,020 CenturyLink (Phoer	nix)			
70.02	DID Numbers 1/19-2/18/22	11-430-700-0010-6201	Smith John	0	
	11,439 CenturyLink				
6.79	PRI Svc Chg 1/19-2/18/22	11-430-700-0010-6201	Smith John	0	
	11,439 CenturyLink				
42.19	PRI 2/2022	11-430-700-0010-6201	Smith John	0	
	11,439 CenturyLink				
12.88	Cell Phone 12/26/21-1/25/22	11-430-700-0010-6202	Smith John	0	
	3,418 Verizon Wireless				
41.22	Cell Phone 1/3-2/2/22	11-430-700-0010-6202	Smith John	0	
	3,418 Verizon Wireless				
829.65	Cell Phone 1/3-2/2/22	11-430-700-0010-6202	Smith John	0	
	3,418 Verizon Wireless				
175.05	Cellular Data 12/26/21-1/25/22	11-430-700-0010-6206	Smith John	0	
	3,418 Verizon Wireless				
14.42	SMS Texting 2/2022	11-430-700-0010-6283	Smith John	0	
	14,939 Captivated, LLC				
52.94	Cell Phone 12/26/21-1/25/22	11-463-463-0000-6202	Smith John	0	
	3,418 Verizon Wireless				
175.11	Cellular Data 12/26/21-1/25/22	11-463-463-0000-6206	Smith John	0	
	3,418 Verizon Wireless				
0.50	SMS Texting 2/2022	11-463-463-0000-6283	Smith John	0	
	14,939 Captivated, LLC				
41.22	Cell Phone 1/3-2/2/22	11-466-450-0000-6202	Smith John	0	

9:37:08AM

Goodhue County
WARRANT REGISTER

INTEGRATED FINANCIAL SYSTEMS

Page 19

Manual Warrants

Warr # Vendor # Vendor Name

<u>Amount</u>	Description OBO# On-Behalf-of-	<u>Account Number</u> <u>Nam</u> e	Invoice # From Date	PO# To Date
2.49	3,418 Verizon Wireless SMS Texting 2/2022	11-466-450-0000-6283	Smith John	0
82.44	14,939 Captivated, LLC Cell Phone 1/3-2/2/22 3,418 Verizon Wireless	11-466-462-0000-6202	Smith John	0
0.50	SMS Texting 2/2022 14,939 Captivated, LLC	11-466-462-0000-6283	Smith John	0
41.22	Cell Phone 1/32/2/22 3,418 Verizon Wireless	11-466-466-0000-6202	Smith John	0
41.22	Cell Phone 1/3-2/2/22 3,418 Verizon Wireless	11-467-467-0000-6202	Smith John	0
11.37	PRI 2/2022 11,439 CenturyLink	11-479-478-0000-6201	Smith John	0
1.74	PS/ALI 2/2022 11,439 CenturyLink	11-479-478-0000-6201	Smith John	0
88.40	PHS 1/4-2/3/22 11,020 CenturyLink (Phoer	11-479-478-0000-6201	Smith John	0
18.87	DID Numbers 1/19-2/18/22 11,439 CenturyLink	11-479-478-0000-6201	Smith John	0
11.37	PRI 2/2022 11,439 CenturyLink	11-479-478-0000-6201	Smith John	0
1.83	PRI Svc Chg 1/19-2/18/22 11,439 CenturyLink	11-479-478-0000-6201	Smith John	0
27.58	PRI 2/2022 11,439 CenturyLink	11-479-479-0000-6201	Smith John	0
4.23	PS/ALI 2/2022 11,439 CenturyLink	11-479-479-0000-6201	Smith John	0
206.27	PHS 1/4-2/3/22 11,020 CenturyLink (Phoer	11-479-479-0000-6201	Smith John	0
45.78	DID Numbers 1/19-2/18/22 11,439 CenturyLink	11-479-479-0000-6201	Smith John	0
27.58	PRI 2/2022 11,439 CenturyLink	11-479-479-0000-6201	Smith John	0
4.44	PRI Svc Chg 1/19-2/18/22 11,439 CenturyLink	11-479-479-0000-6201	Smith John	0
41.22	Cell Phone 1/3-2/2/22 3,418 Verizon Wireless	61-392-000-0000-6202	Smith John	0
26.12	Surge Prot/Grpr Pads 2/16	01-201-000-0000-6420	Steffen Chad	0

9:37:08AM

Goodhue County
WARRANT REGISTER

INTEGRATED FINANCIAL SYSTEMS

Page 20

Manual Warrants

Warr # Vendor # Vendor Name

A management	<u>Description</u>	Account Number	Invoice #	<u>P0 #</u>
<u>Amount</u>	OBO# On-Behalf-of-I 7,919 Menards-Red Wing	<u>vam</u> e	<u>From Date</u>	To Date
2.547.00	3 Monitors 2/1	01-209-000-0000-6432	Steffen Chad	0
2,0	27,672 Amazon.Com	0. 200 000 0000 0.02	3.53	·
109.19	·	01-209-000-0000-6432	Steffen Chad	0
	27,672 Amazon.Com			
332.98	Ethernet Cable 2/15	01-211-000-0000-6420	Steffen Chad	0
	27,672 Amazon.Com			
110.25	Radio Site Security 2/15	34-211-000-0000-6669	Steffen Chad	0
	27,672 Amazon.Com			
271.84	Radio Site Security 2/7	34-211-000-0000-6669	Steffen Chad	0
	27,672 Amazon.Com			
56.80	Radio Site Security 2/15	34-211-000-0000-6669	Steffen Chad	0
	27,672 Amazon.Com			
396.00	Radio Site Security 2/16	34-211-000-0000-6669	Steffen Chad	0
	4,401 B & H Photo-Video	(OBO)		
1,996.00	Radio Site Security 2/16	34-211-000-0000-6669	Steffen Chad	0
	4,401 B & H Photo-Video	(OBO)		
379.96	Radio Site Security 2/7	34-211-000-0000-6669	Steffen Chad	0
	4,401 B & H Photo-Video	(OBO)		
396.00	Radio Site Security 2/16	34-211-000-0000-6669	Steffen Chad	0
	15,253 Ubiquiti, Inc. (OBO)			
5,172.00	Radio Site Security 2/7	34-211-000-0000-6669	Steffen Chad	0
	15,253 Ubiquiti, Inc. (OBO)			
5.99	Wash Bay Sppls 1/28	01-201-000-0000-6420	Sullivan Trevo	0
	8,081 O'Reilly Auto Parts			
885.28	#1828 Batt(2)Ck E Lt 1/26	01-205-000-0000-6303	Sullivan Trevo	0
	14,668 Flagship Chevrolet B			
308.07	#1828 Colnt Rsvr Rpr 2/17	01-205-000-0000-6303	Sullivan Trevo	0
	12,052 Red Wing Chevrolet			
8.12	Snowmobile Fuel 1/27	01-205-235-0000-6567	Sullivan Trevo	0
	1,905 Wilson Oil			
54.95	Bkground Check/ADC 2/15	01-061-000-0000-6290	Sutton-Brown S	0
	2,411 Equifax Information			
54.95	Bkground Check/ADC 2/15	01-061-000-0000-6290	Sutton-Brown S	0
	2,411 Equifax Information		0 " 0	
76.66	#1725 Oil Chg 2/23	01-201-000-0000-6303	Sutton-Brown S	0
04.00	9,886 Berghammer Tire &		O-# D C	•
84.32	Baby Case Freight 2/18	01-201-000-0000-6870	Sutton-Brown S	0

Warr # Vendor # Vendor Name

9:37:08AM

Goodhue County WARRANT REGISTER



Page 21

Manual Warrants

	<u>Description</u>	Account Number	Invoice #	<u>PO#</u>
<u>Amount</u>	OBO# On-Behalf-of-	- <u>Nam</u> e	From Date	To Date
	15,873 Fedex			
208.23	Camera/Lght Mts(4) 2/7	01-205-234-0000-6432	Sutton-Brown S	0
	11,814 Ocean Technology			
385.00	CPR Trnr/Trng 3/9	01-201-000-0000-6357	Tiedemann Cody	0
	15,242 CPR Certified Train	ner (OBO)		
65.00	License: DMorem 2/14	01-127-127-0000-6245	Use Land	0
	1,238 Mn Dept Of Labor	& Industry		
300.00	Class: DMorem 1/28	01-127-127-0000-6357	Use Land	0
	3,233 International Code	Council		
25.00	Workshop: DMorem 2/14	01-127-127-0000-6357	Use Land	0
	15,259 AYPO (OBO)			
980.54	2019 Evinrude Rpr 2/23	01-205-000-0000-6304	Winberg Jordan	0
	6,685 River Valley Power	& Sport Inc		
6.62	ATV/Fuel 2/12	01-205-236-0000-6567	Winberg Jordan	0
	1,905 Wilson Oil			
17.78	sign holders 2/7	11-420-600-0010-6357	Woodford Lisa	0
	4,614 Smartsign (OBO)			
21.42	sign holders 2/7	11-430-700-0010-6357	Woodford Lisa	0
	4,614 Smartsign (OBO)			
42.00	02/23 Maids MN/Bkgrd/J.Johnson	11-463-463-0000-6283	Woodford Lisa	0
	8,867 Dept of Human Se	rvices		
42.00	02/08 Maids MN/Bkgrd/L.Zimmerm	11-463-463-0000-6283	Woodford Lisa	0
	8,867 Dept of Human Se	rvices		
42.00	01/31 Maids MN/Bkgrd/J Edgingt	11-463-463-0000-6283	Woodford Lisa	0
	8,867 Dept of Human Se			
60.00	Trauma Resp Trng/CTorbenson 1/	11-463-463-0000-6357	Woodford Lisa	0
	14,028 U of M Cont Learni	na (OBO)		
358.75	COVID/housing 1/24-27	11-467-467-0000-6283	Woodford Lisa	0
	9,179 Super 8 Motels (O			
6.38	sign holders 2/7	11-479-479-0000-6357	Woodford Lisa	0
3.22	4,614 Smartsign (OBO)		·	-
	.,			

Warrant # 12265 Total

68,283.40 Date 3/7/2022

9:37:08AM

Goodhue County WARRANT REGISTER

INTEGRATED FINANCIAL SYSTEMS

Page 22

Manual Warrants

Final Total...

Description

Account Number

Invoice # From Date

<u>PO#</u> To Date

Warr # Vendor # Vendor Name

Amount

OBO# On-Behalf-of-Name

395

68,283.40 **Transactions** 9:37:08AM

Goodhue County



Warr# \	endor #
---------	---------

RECAP BY FUND	<u>FUND</u>	<u>AMOUNT</u>		NAME
	1	44,245.03		County General Revenue
	3	1,317.85		County Road and Bridge
	11	8,908.70		Health & Human Service Fund
	25	6.00		Economic Development Authority
	34	13,764.60		Capital Plan
	61	41.22		Waste Management Facilities
		68,283.40	TOTAL	

ndahlstrom 03/08/2022

1:54:17PM

Goodhue County WARRANT REGISTER

INTEGRATED FINANCIAL SYSTEMS

Page 1

Manual Warrants

Amount

Account Number

Invoice # From Date

<u>PO#</u> To Date

Warr # Vendor # Vendor Name 12266 27161 Minnesota Revenue

OBO# On-Behalf-of-Name

11-479-478-0000-6246

0

Warrant #

12266

Total

5.21 Date 3/8/2022

5.21 2021 Provider Tax

Description

Final Total... 5.21 **Transactions**

ndahlstrom 03/08/2022

1:54:17PM

Goodhue County



Page 2

Warr # Vendor #

RECAP BY FUND **FUND** <u>AMOUNT</u> **NAME** 11 5.21

5.21 TOTAL

Health & Human Service Fund

anderson 03/11/2022

10:41:46AM Warrant Form **WFXX** Auditor's Warrants

Goodhue County

INTEGRATED FINANCIAL SYSTEMS

WARRANT REGISTER Auditor Warrants

Approved 03/11/2022 Pay Date 03/11/2022

Vendor#	Vendor Name			Amount	Description OBO# On-B	Account Number ehalf-of-Name	Invoice # From Date	<u>PO#</u> <u>Tx</u> To Date
								
13021	3D Specialties Inc	404007	Total	313.42	Breakaway Parts	03-310-000-0000-6504	400574	N
	Warrant #	461087	Total	313.42				
11243	Advanced Disposal	Svcs SW Midw	est, LLC	49.09-	Garbage Credit Zta	03-350-000-0000-6253	G60002440559	N
11243				76.89	Garbage Zta	03-350-000-0000-6253	G60002440559	N
	Warrant #	461088	Total	27.80				
4252	A su Dantin and Casin			00.00	First Discount Kins	02 240 000 0000 0505	047400	
1353	Ag Partners Coop			99.92 - 4,096.72	Fuel Discount Kyn Diesel Kyn	03-340-000-0000-6565 03-340-000-0000-6565	817468 817468	N
1333	Warrant #	461089	Total	3,996.80	Diesei Ryff	03-340-000-0000-0303	017400	N
	Wallant #	401003	Total	3,330.00				
13308	ArcaSearch Corpor	ation		257.70	Digital Images 2/18/22	01-101-103-0000-6268	28395-06	N
	Warrant #	461090	Total	257.70				
2477	Association of Minn	osoto Countios		200.00	Trib Rel Trng: Flanders 2/2022	01-005-000-0000-6357	67978.00	N.I
2477	Warrant #	461091	Total	200.00	This itel Thig. Flanders 2/2022	01-003-000-0000-0337	07970.00	N
	Wallant #	401031	Total	200.00				
14642	AT&T Mobility, LLC			36.24	Cradlepoint Line 1/26-2/25/	01-209-000-0000-6206	287303914782	N
14642				144.96	4 Cradlepoint Lines 1/26-2/25	01-211-000-0000-6206	287303914782	N
	Warrant #	461092	Total	181.20				
14406	Bigelow Homes LL0			1,744.05	CARES-Permit 22-K003	01-003-000-0000-6892		N
	Warrant #	461093	Total	1,744.05				
11/30	CenturyLink			66.00	LEC/Sandhill Circuit 3/22	01-211-000-0000-6201	612 E31-8008	NI
11439	CenturyLink			129.00	EOC Phone Lines 3/22	01-281-280-0000-6201	612 E31-0000	N N
11400	Warrant #	461094	Total	195.00	EGG I Hono Emos 0/22	01 201 200 0000 0201	012 201 0100	IN
3501	Cummins Npower L	.lc		370.21	Gnrtr Mtnc: Aspen Twr 1/24/22	01-211-000-0000-6301	E4-91975	N
3501				371.14	Gnrtr Mtnc: CF Twr 2/9/22	01-211-000-0000-6301	E4-95884	N
3501				370.21	Gnrtr Mtnc: Sand Hill Twr 2/9	01-211-000-0000-6301	E4-95885	N
3501				319.53	Rpr Generator: Aspen 2/24/22	01-211-000-0000-6304	E4-91930	N
3501	14/	10100=	T-4-1	18.61	Thermostat: Aspen Twr 2/24/2	2 01-211-000-0000-6304	E4-91953	N
	Warrant #	461095	Total	1,449.70				
2411	Equifax Information	SVCS LLC		59.60	Pre Emp Credit Chks 2/17/22	01-061-000-0000-6290	6703955	Ν
	Warrant #	461096	Total	59.60				
1076	Enda Supply Of Dar	to Inc		0.40	Fitting 1202	02 240 000 0000 6562	400222	•
1276	Erv's Supply Of Par Warrant #		Total	8.40	Fitting 1202	03-340-000-0000-6562	400332	N
	vvailalit#	461097	i Uldi	8.40				
4644	Express Services, I	nc.		864.00	Bldg Concierge Temp 3/6	01-004-000-0000-6894	26860441	Ν
			С	opyright 201	0-2021 Integrated Financi	al Systems		

anderson 03/11/2022

10:41:46AM Warrant Form **WFXX** Auditor's Warrants

Goodhue County

INTEGRATED FINANCIAL SYSTEMS

WARRANT REGISTER Auditor Warrants

Approved 03/11/2022 Pay Date 03/11/2022

Vendor #	Vendor Name Warrant #	461098	Total	<u>Amount</u> 864.00	Description OBO# O	Account Number n-Behalf-of-Name	Invoice # From Date	PO# Tx To Date
12159	FirstSource Solution	ns		59.38	Drug Scrn-Mandelkow	03-310-000-0000-6291	FL00499155	N
12159				59.38	Drug Scrn-Mehrkens	03-310-000-0000-6291	FL00499155	N N
12159				59.38	Drug Scrn-Haugen	03-310-000-0000-6291	FL00499155	N
12159				59.38	Pre-Empl Scrn-Majerus	03-310-000-0000-6291	FL00499155	N
12159				52.41	Alc Scrn-Mehrkens	03-310-000-0000-6291	FL00499155	N
12159				59.38	Drug Scrn-Hansen	03-340-000-0000-6291	FL00499155	N N
	Warrant #	461099	Total	349.31	3			11
8568	Goodhue County In	ımate Trust A	ccount	407.73	Inmate Wrkr Pay 2/1-2/28/	/22 01-207-240-0000-6284		N
	Warrant #	461100	Total	407.73	•			,,
21090	Goodhue County R	ecorder		184.00	A683582-A683585	01-127-128-0000-6850	202200000155	N
	Warrant #	461101	Total	184.00				.,
5234	HBC			63.09	Cable TV 3/2022	01-207-240-0000-6340	80387	N
5234				199.00	Dedicated Fiber 3/202	01-211-000-0000-6340	81677	N
5234				300.00	CF-Aspen Link 3/2022	01-211-000-0000-6340	81677	N N
5234				165.57	Cable TV 3/2022	01-281-280-0000-6340	80389	N N
5234				55.21	Fire Alarm Lines	03-330-000-0000-6209	93976	N
5234				100.00	Internet/Comm Rcy	61-398-000-0000-6209	81940	N N
5234				55.21	Fire Alarm Lines	61-398-000-0000-6209	81940	N
	Warrant #	461102	Total	938.08				
14133	Heritage Title			1,128.15	Mortgage Registration Tx	Rfnd 72-850-000-0000-2311		N
	Warrant #	461103	Total	1,128.15				
13075	Humboldt Mfg Co Warrant #	461104	Total	161.91 161.91	Air Meter Case	03-320-000-0000-6432	359131	N
10777	Kenyon Ace Hardw	are		14.97	Vehicle Wax Supplies	03-340-000-0000-6420	182867	N
10777	•			91.98	Emergency Light Bulbs	03-350-000-0000-6420	183132	N
	Warrant #	461105	Total	106.95				
12835	Knight Barry Title U	nited LLC		150.00	011-001 Hwy Cert Goplen	03-310-000-0000-6278	2130474	N
	Warrant #	461106	Total	150.00				
13157	Knott/Daniel			100.00	Per Diem: BOA Mtg 2/28/2	22 01-127-128-0000-6106		N
	Warrant #	461107	Total	100.00				
945	MACATFO			50.00	Mtg Reg: MO 3/31-4/1	01-041-000-0000-6357		N
				Copyright 201	0-2021 Integrated Fina	ancial Systems		

Goodhue County

INTEGRATED FINANCIAL SYSTEMS

WARRANT REGISTER Auditor Warrants

Approved 03/11/2022 Pay Date 03/11/2022

					<u>Description</u>	Account Number	Invoice #	<u>PO# Tx</u>
Vendor#	Vendor Name			<u>Amount</u>	OBO# On-Beha	lf-of-Name	From Date	To Date
945	MACATFO			50.00	Mtg Reg: BA 3/31-4/1	01-041-000-0000-6357		N
945				50.00	Mtg Reg: LD 3/31-4/1	01-041-000-0000-6357		N
	Warrant #	461108	Total	150.00				
7584	Matthees Oil Inc			1,660.50	LP - CF	03-350-000-0000-6252	126264	N
7584				492.00	LP - Vasa	03-350-000-0000-6252	126532	N
	Warrant #	461109	Total	2,152.50				
12655	Mayo Clinic			722.00	Scrn: AGarrick/Rashid 3/1/22	01-209-000-0000-6291	700005050	N
	Warrant #	461110	Total	722.00				
14003	Mayo Clinic			167.81	Medical: A Tuttle 8/31/21	01-207-000-0000-6272	MP1495386130	N
	Warrant #	461111	Total	167.81				
5448	Mike's Auto Parts o	of CF-NAPA		38.98	Wiper Blades 1501	03-340-000-0000-6562	264145	N
5448				37.98	Wiper Blades 1201	03-340-000-0000-6562	264145	Ν
	Warrant #	461112	Total	76.96				
8522	Minnesota Energy	Resources Co	rporation	311.60	Gas 2/28/22 52.140.0840	81-850-000-0000-2162	07336278040000	N
	Warrant #	461113	Total	311.60				
837	Motorola Solutions	Inc		6,937.75	Comm Cap Mobile Radio 2/23	34-201-000-0000-6669	8281331850	N
	Warrant #	461114	Total	6,937.75				
3048	New Pig Corp			771.83	HHW Drum Lids/Screens	61-399-000-0000-6418	23517449-00	N
	Warrant #	461115	Total	771.83				
14162	Nokomis Energy			7,784.74	Community Solar 1/2022	01-111-112-0000-6251	ZPVWGO20220228	N
	Warrant #	461116	Total	7,784.74				
7633	Nuss Truck and Eq	uipment Grou	p LLC	97.74	Temp Sensor 1201	03-340-000-0000-6562	7180932P	N
7633				28.70	Wiring Harness 1201	03-340-000-0000-6562	7181082P	N
7633				24.57	Temp Sensor 1201	03-340-000-0000-6562	7181082P	N
7633				47.66	Hood Louvers 0602	03-340-000-0000-6562	7181311P	N
7633				292.35	Exhaust Hanger 1601	03-340-000-0000-6562	7181610P	Ν
7633				163.49	Fuel Tank Strap 0602	03-340-000-0000-6562	7182059P	Ν
	Warrant #	461117	Total	654.51				
14081	Quadient, Inc.			177.00	Meter Rent: GOV 3/25-6/24/22	01-001-000-0000-6345	59097024	N
	Warrant #	461118	Total	177.00				
7648	Rent N Save Portal	ble Services		60.00	Prk Toilets 2/5-3/4	03-521-000-0000-6343	67825	N
				Conveight 201	0.2021 Integrated Financial C	votomo		

Goodhue County

INTEGRATED FINANCIAL SYSTEMS

WARRANT REGISTER Auditor Warrants

Approved 03/11/2022 Pay Date 03/11/2022

Vendor #	Vendor Name Warrant #	461119	Total	Amount 60.00	Description OBO# On-Behalf-of-N	Account Number Name	Invoice # From Date	PO# Tx To Date
1741	Revland Alignment	Inc		92.00	#1822 Mt/Bal Tires 2/4/22	01-201-000-0000-6303	27483	N
1741				92.00	#1922 Mt/Bal Tires 2/28/22	01-201-000-0000-6303	27619	N
	Warrant #	461120	Total	184.00				
10581	SafeAssure Consult	ants Inc.		10,148.53	2022 Safety Training	01-805-000-0000-6283	3096	N
	Warrant #	461121	Total	10,148.53				
14599	Sencommunications	s, Inc.		736.00	Cordless PTK(2) 2/21/22	01-209-000-0000-6432	IN1002784	N
	Warrant #	461122	Total	736.00				•
2234	Snap-On Industrial			16.21	Impact Socket	03-340-000-0000-6569	ARV51957374	N
	Warrant #	461123	Total	16.21				•
6450	Staples Advantage			2.73	Mouse Pad 2/19	01-103-000-0000-6405	3500498429	N
6450				14.14	Misc Office Supplies 2/15	01-103-000-0000-6405	3500146101	N
6450				3.16	Mouse 2/15	01-103-000-0000-6405	3500146100	N
6450				3.16	Mouse 2/15	01-105-000-0000-6405	3500146100	N
6450				14.14	Misc Office Supplies 2/15	01-105-000-0000-6405	3500146101	N
6450				2.73	Mouse Pad 2/19	01-105-000-0000-6405	3500498429	N
6450				2.73	Mouse Pad 2/19	01-127-129-0000-6405	3500498429	N
6450				14.14	Misc Office Supplies 2/15	01-127-129-0000-6405	3500146101	N
6450				3.17	Mouse 2/15	01-127-129-0000-6405	3500146100	N
6450				13.99	Misc Office Supplies 2/15/22	01-207-000-0000-6405	3500146097	N
	Warrant #	461124	Total	74.09				
1831	Streichers, Inc.			406.90	Less Lethal Equip 3/1/22	01-201-000-0000-6432	1554651	N
	Warrant #	461125	Total	406.90				
2469	Toshiba Financial S	ervices (L.A.)		13.68	Copies 1/2022	01-005-000-0000-6302	5018973982	N
2469				72.40	Copier 3/2022	01-005-000-0000-6302	5018973982	N
2469				13.67	Copies 1/2022	01-031-000-0000-6302	5018973982	N
2469				72.41	Copier 3/2022	01-031-000-0000-6302	5018973982	N
2469				184.76	Copier 3/2022	01-041-000-0000-6302	5018973981	N
2469				58.90	Copies 1/2022	01-041-000-0000-6302	5018973981	N
2469				203.02	Copier 3/2022	01-055-000-0000-6302	5018973974	N
2469				128.42	Copies 1/2022	01-055-000-0000-6302	5018973974	N
2469				72.41	Copier 3/2022	01-061-000-0000-6302	5018973982	N
2469				13.68	Copies 1/2022	01-061-000-0000-6302	5018973982	N
2469				59.75	Copier 3/2022	01-121-000-0000-6302	5018973980	N
			Co	pyright 201	0-2021 Integrated Financial Systen	ns		

Goodhue County



WARRANT REGISTER Auditor Warrants

Approved 03/11/2022 Pay Date 03/11/2022

					Description	Account Number	Invoice #	<u>PO# Tx</u>
Vendor#	Vendor Name	<u>)</u>		Amount	OBO#	On-Behalf-of-Name	From Date	To Date
2469	Toshiba Financia	I Services (L.A.))	6.85	Copies 1/2022	01-121-000-0000-6302	5018973980	N
2469				135.51	Copier 3/22	01-201-000-0000-6302	5018973972	N
2469				8.60	Copies 1/22	01-201-000-0000-6302	5018973972	N
2469				75.86	Patrol Copier 3/22	01-201-000-0000-6302	5018973976	N
2469				8.61	Patrol Copies 1/22	01-201-000-0000-6302	5018973976	N
2469				238.36	Intake Copier 3/22	01-207-000-0000-6302	5018973973	N
2469				259.56	Intake Copie 1/22	01-207-000-0000-6302	5018973973	N
2469				216.93	Admin Copier 3/22	01-207-000-0000-6302	5018973971	N
2469				18.68	Admin Copies 1/22	01-207-000-0000-6302	5018973971	Ν
2469				122.75	EOC Copies 1/22	01-281-280-0000-6302	5018973970	Ν
2469				237.06	EOC Copier 3/22	01-281-280-0000-6302	5018973970	Ν
2469				190.61	Copier 3/2022	01-601-000-0000-6302	5018973975	N
2469				40.65	Copies 1/2022	01-601-000-0000-6402	5018973975	N
	Warrant #	461126	Total	2,453.13				• •
2342	Waste Managem	ent Inc		64.99	Garb Mar-Apr	03-350-000-0000-6253	24-82297-23006	N
2342				64.99	Garb Jan-Feb	03-350-000-0000-6253	24-82297-23006	N
2342				109.71-		03-521-000-0000-6343	24-82297-23006	N
2342				289.24	Dumpster Mar-Apr	03-521-000-0000-6343	24-82297-23006	N
	Warrant #	461127	Total	309.51	Zampotor mai 7 tp.	33 32. 333 3333 33.3	1.0220.2000	IN
1092	Widseth Smith No	olting		399.50	Prel Dsn Br L0546 598-	022 03-320-000-0000-6281	215800	N
	Warrant #	461128	Total	399.50				
73383	Xcel Energy			3,512.15	Electric: GC 2/2022	01-111-110-0000-6251	51-5647699-8	N
73383				3,551.53	Gas: GC 2/2022	01-111-110-0000-6252	51-5057432-6	N
73383				3,102.83	Electric: LEC 2/2022	01-111-112-0000-6251	51-4345908-1	N
73383				15,492.08	Gas: LEC 2/2022	01-111-112-0000-6252	51-661275-5	N
73383				2,655.53	Electric: CB 2/2022	01-111-115-0000-6251	51-6219858-5	N
73383				1,422.88	Gas: CB 2/2022	01-111-115-0000-6252	51-6219858-5	N
73383				3,909.88	Electric: JC 2/2022	01-111-116-0000-6251	51-5453377-8	N
73383				217.34	Elec: Pnr Rd Storg 1/30	-3/1/22 01-201-000-0000-6251	770036956	N
73383				612.40	Gas: Pnr Rd Storg 1/30	-3/1/22 01-201-000-0000-6252	770036956	N
73383				316.44	Elec: Aspen Rad Twr 1/	30-3/1 01-209-000-0000-6251	770036956	N
73383				35.48	Gas: Aspen Rad Twr 1/	30-3/1/22 01-209-000-0000-6252	770036956	N
73383				338.23	Elec: Cn Fls Rad Twr 1/	/23-2/22 01-211-000-0000-6251	770036956	N
73383				456.86	Elec: Pn Isl Rad Twr 1/2	20-2/21 01-211-000-0000-6251	770036956	N
73383				375.55	Elec: Seymour St 1/30-3	3/1/22 01-211-000-0000-6251	770036956	N
73383				234.71	Electric 3/1/22 55.020.1	620 81-850-000-0000-2162	769758258	N
								.,

anderson 03/11/2022

10:41:46AM Warrant Form **WFXX** Auditor's Warrants

Goodhue County



WARRANT REGISTER Auditor Warrants

Approved 03/11/2022 Pay Date 03/11/2022

Vendor#	Vendor Name Warrant#	461129	Total	<u>Amount</u> 36,233.89	Description OBO#	<u>Account Number</u> In-Behalf-of-Name	Invoice # From Date	PO# Tx To Date
11965	Zemke Trucking LL Warrant #	_C 461130	Total	2,111.68 2,111.68	Landfill Disp-Feb	61-397-000-0000-6839	2015	N
1914	Ziegler Inc			1,911.85	Fuel Inj Pump Lbr 1705	03-340-000-0000-6304	SI000132179	N
1914	-			1,213.12	Main Cab Relay Lbr 1705	03-340-000-0000-6304	SI000140561	N
1914				89.72	Hydr Filter 0902	03-340-000-0000-6563	IN000412044	N
1914				659.80	Output Shaft/Gaskets 170	8 03-340-000-0000-6563	IN000429441	N
1914				2,677.89	Fuel Inj Pump Pts 1705	03-340-000-0000-6563	SI000132179	N
1914				139.46	Fuel Filters 1705	03-340-000-0000-6563	SI000132179	N
1914				301.03	Main Cab Relay Pts 1705	03-340-000-0000-6563	SI000140561	N
	Warrant #	461131	Total	6,992.87				
	Warrant Form	WFXX	Total	92,856.81	130 Transa	ctions		

10:41:46AM Warrant Form **WFXX-ACH** Auditor's Warrants

Goodhue County

INTEGRATED FINANCIAL SYSTEMS

WARRANT REGISTER Auditor Warrants

Approved 03/11/2022 Pay Date 03/11/2022

Vandar#	Vendor Name			Amount	Description OBO# On-Behalf-of-N	Account Number	Invoice # From Date	PO# Tx To Date
				Amount			<u>FIOIII Dale</u>	<u> </u>
	Anderson/Brad			41.85	AMC Confr Overnight Meal 3/1	01-005-000-0000-6332		N
3443	14/	.=	Tatal	36.00	AMC Confr Parking 3/1-3/3	01-005-000-0000-6333		N
	Warrant #	35838	Total	77.85				
1137	Cannon Falls City			45.40	Utilities Forfeit 52.140.0840	81-850-000-0000-2162	0620-00	N
	Warrant #	35839	Total	45.40				
14424	Community And Eco			927.00	February 2022 Services	25-700-000-0000-6278		N
	Warrant #	35840	Total	927.00				
1188	Department Of Trans	portation-Sta	ite of MN	437.95	Mat'l Testing 598-021 CR 44	03-320-000-0000-6287	P-15123	N
	Warrant #	35841	Total	437.95				
CC70		Thl		F7.04	#2422 Francis Favir 2/44/22	24 204 200 2000 2002	NILIO20422 20	
5573	Emergency Automoti Warrant #		Jies Total	57.61 57.61	#2122 Emerg Equip 2/14/22	34-201-000-0000-6663	NH020422-30	N
	vvarrant#	35842	i Otal	57.01				
10069	Emkat			269.11	PTC Ribbons(3) 2/15/22	01-201-238-0000-6420	INV6771865	N
	Warrant #	35843	Total	269.11				
0005	Face/Damain			400.00	Day Diana BOA May 0/00/00	04 407 400 0000 0400		
9305	Fox/Darwin	25044	Total	100.00	Per Diem: BOA Mtg 2/28/22	01-127-128-0000-6106		N
	Warrant #	35844	Total	100.00				
22150	Grimsrud Publishing			42.50	BOC Proceedings 2/15/22	01-005-000-0000-6242	6766	N
22150				63.75	BOC Proceedings 2/1/22	01-005-000-0000-6242	6600	N
22150				57.38	BOC Proceedings 1/18/22	01-005-000-0000-6242	6329	N
22150				42.50	Redistrict Ntc of Intent 3/9	01-071-000-0000-6242	6765	N
	Warrant #	35845	Total	206.13				
15170	Hacken/Steve			375.00	Tax Crt Cases Consult 2-3/2022	01-055-000-0000-6284		N .1
15170	Warrant #	35846	Total	375.00 375.00	Tax Cit Cases Consult 2-3/2022	01-033-000-0000-0284		N
	vvairaiit #	33040	rotai	373.00				
1454	Kenyon City			290.90	TZD Enf. Grant Q1/FY2022	01-201-000-0000-6897	10-12/21	N
	Warrant #	35847	Total	290.90				
2424	Kwik Trip Inc			126.21	KT Feb 2022	01-103-000-0000-6567	070222	N .1
3124	Kwik Trip Inc			136.31 24.30	KT Feb 2022 KT Feb 2022		278333 278333	N
3124				634.87	KT Feb 2022 KT Feb 2022	01-127-127-0000-6303 01-127-127-0000-6567	278333	N
3124				72.95	KT Feb 2022	01-127-128-0000-6567	278333	N
3124				72.93	KT Feb 2022 KT Feb 2022	01-127-129-0000-6567	278333	N
3124				48.60	KT Feb 2022	01-130-000-0000-6303	278333	N N
3124				1,124.86	KT Feb 2022	01-130-000-0000-6567	278333	N N
0124				1,121.00			5500	IN

10:41:46AM Warrant Form **WFXX-ACH** Auditor's Warrants

Goodhue County



WARRANT REGISTER Auditor Warrants

Approved 03/11/2022 Pay Date 03/11/2022

	Vendor Name Kwik Trip Inc Warrant #	35848	Total	Amount 7,246.21 235.75 9,596.79	Description OBO# On-Behalf-of-N KT Feb 2022 KT Feb 2022	Account Number Name 03-340-000-0000-6565 03-340-000-0000-6567		PO# Tx To Date N N
13542	Locus Architecture, L Warrant #	.TD 35849	Total	5,811.25 5,811.25	Byls Pavilion Dsn/Contract	03-521-000-0000-6278	7918	N
44	Marco Technologies Warrant #	LLC 35850	Total	553.15 553.15	Printer Support 3/5-4/4/22	01-063-000-0000-6302	INV9705437	N
8820 8820 8820 8820 8820 8820	Mayo Clinic Health S	ystem, Red \	Wing	43.00 43.00 43.00 55.00 43.00	Drug Test-KHaugen Pre-Empl Majerus Drug Test-Mandelkow Alc Test-Mehrkens Drug Test-Mehrkens Drug Test-Hansen	03-310-000-0000-6291 03-310-000-0000-6291 03-310-000-0000-6291 03-310-000-0000-6291 03-310-000-0000-6291 03-340-000-0000-6291	700003124 700003124 700003124 700003124 700003124 700003124	N N N N
15441 15441 15441	Warrant # Mississippi Welders 9 Warrant #	35851 Supply Co In 35852	Total Total	270.00 41.16 21.30 64.94 127.40	Welder Tips/Supplies Welder Tips Welder Parts/Tips	03-340-000-0000-6570 03-340-000-0000-6570 03-340-000-0000-6570	3702730 3703807 3714477	N N N
5195	Rechtzigel/Randall W Warrant #	Villiam 35853	Total	100.00 100.00	Per Diem: BOA Mtg 2/28/22	01-127-128-0000-6106		N
2912	Recycle Technologie Warrant #	s, Inc. 35854	Total	1,009.95 1,009.95	Bulb Disposal	61-399-192-0000-6838	222673	N
5644	Red Wing Construction Warrant #	on Co. 35855	Total	5,823.50 5,823.50	Pay App #2 GC Brd Rm 2/2022	34-111-000-0000-6669	21-038	N
5820	SRF Consulting Grou	up Inc 35856	Total	1,414.96 1,414.96	PEL Study TH52 #7-#8	03-330-000-0000-6318	14596.00-2	N
11982 11982	Summit Food Service Warrant #	∋ LLC 35857	Total	452.16 4,493.50 4,945.66	Inmate Laundry 2/5-2/11/22 Inmate Meals 2/5-2/11/22	01-207-000-0000-6366 01-207-000-0000-6463	INV2000134971 INV2000134970	N N
14256	Tebbe/Dennis J Warrant #	35858	Total	100.00 100.00	Per Diem: BOA Mtg 2/28/22	01-127-128-0000-6106		N

anderson 03/11/2022

10:41:46AM Warrant Form **WFXX-ACH** Auditor's Warrants

Goodhue County



WARRANT REGISTER
Auditor Warrants

Approved 03/11/2022 Pay Date 03/11/2022

<u>Vendor #</u> 1903 1903		- West 35859	Total	Amount 1,941.56 1,941.56 3,883.12	Description OBO# Law Books 1/2022 Law Books 2/2022	On-Behalf-of-N	Account Number Name 01-025-000-0000-6452 01-025-000-0000-6452	Invoice # From Date 845705861 845873076	PO# Tx To Date N N
6629 6629	WSB & Associates Warrant #	s, Inc. 35860	Total	981.00 4,514.50 5,495.50	CSAH 1 Realign-Consl CSAH 1 Realign-Prelim		03-320-000-0000-6278 03-320-000-0000-6281	R016414000-20 R016414000-20	N N
1917	Zumbrota City Warrant #	35861	Total	988.36 988.36	TDZ Enf. Grant Q1/FY2	22	01-201-000-0000-6897	10-12/21	N
	Warrant Form	WFXX-ACH	Total	42,906.59	46 Trar	nsactions			
		Final	Total	135,763.40	176 Trar	nsactions			

anderson 03/11/2022

10:41:46AM Warrant Form **WFXX-ACH** Auditor's Warrants

Goodhue County WARRANT REGISTER

Auditor Warrants

Approved 03/11/2022 Pay Date 03/11/2022



VARRANT RUN NFORMATION		WARRANT <u>FORM</u>	STARTING WARRANT NO.	ENDING WARRANT NO.	DATE OF PAYMENT	DATE OF <u>APPROVAL</u>	PPE <u>COUNT</u>	AMOUNT	CT <u>COUNT</u>	X <u>AMOUNT</u>
45	92,856.81	WFXX	461087	461131	03/11/2022	03/11/2022				
24	42,906.59	WFXX-ACH	35838	35861	03/11/2022	03/11/2022	5	752.85	19	42,153.74
	135,763.40	TOTAL								

10:41:46AM Warrant Form **WFXX-ACH** Auditor's Warrants

Goodhue County

WARRANT REGISTER Auditor Warrants

Approved 03/11/2022 Pay Date 03/11/2022



Page 11

RECAP BY FUND

<u>FUND</u>	<u>AMOUNT</u>	<u>NAME</u>	ACH AMOUNT		NON-ACH AMOUNT
1	79,378.13	County General Revenue	14,004.11		65,374.02
3	36,870.88	County Road and Bridge	21,039.02		15,831.86
25	927.00	Economic Development Authori	927.00		-
34	12,818.86	Capital Plan	5,881.11		6,937.75
61	4,048.67	Waste Management Facilities	1,009.95		3,038.72
72	1,128.15	Other Agency Funds	-		1,128.15
81	591.71	Settlement Fund	45.40		546.31
	135,763.40	TOTAL	42,906.59	TOTAL ACH	92,856.81 TOTAL NON-ACH

9:28:16AM

Goodhue County WARRANT REGISTER

INTEGRATED FINANCIAL SYSTEMS

Page 1

Manual Warrants

					<u>Description</u>	Account Number	<u>Invoice #</u>	<u>PO #</u>
Warr# Ve	endor# <u>Vendor Nam</u>	<u>e</u>		<u>Amount</u>	<u>OBO#</u>	<u>On-Behalf-of-Nam</u> e	<u>From Date</u>	To Date
12267	11872 Intellicents, Inc.							
				985.71	Consultant Fee 3/20	22 01-061-000-0000-6278	830	0
				111.95	Consultant Fee 3/20	22 11-420-600-0010-6283	830	0
				43.05	Consultant Fee 3/20	22 11-420-640-0010-6283	830	0
				154.99	Consultant Fee 3/20	22 11-430-700-0010-6283	830	0
				43.05	Consultant Fee 3/20	22 11-479-478-0000-6283	830	0
				77.50	Consultant Fee 3/20	22 11-479-479-0000-6283	830	0
	Warrant #	12267	Total	1,416.25	Date 3/15/2022			
		Fin	al Total	1,416.25	6 Tı	ansactions		

9:28:16AM

Goodhue County



Page 2

Warr # Vendor #

RECAP BY FUND	<u>FUND</u>	<u>AMOUNT</u>	<u>NAME</u>
	1	985.71	County General Revenue
	11	430.54	Health & Human Service Fund
		1 416 25 TOTAL	

PONCELET 03/17/2022

9:05:59AM

Goodhue County WARRANT REGISTER

INTEGRATED FINANCIAL SYSTEMS

Page 1

Manual Warrants

Final Total...

				<u>Description</u>		Account Number	Invoice #	<u>PO#</u>
Warr # Vendor # Vendor Name 12270 11506 Alerus Financial			<u>Amount</u>	OBO#	On-Behalf-o	<u>of-Nam</u> e	From Date	To Date
			19,445.18	3/17/22 Payroll-Co	HSA Contrib	01-000-000-2504-2005		0
			3,950.97	3/17/22 Payroll-Co	HSA Contrib	03-000-000-2504-2005		0
			12,524.67	3/17/22 Payroll-Co	HSA Contrib	11-000-000-2504-2005		0
			578.85	3/17/22 Payroll-Co	HSA Contrib	61-000-000-2504-2005		0
Warrant #	12270	Total	36,499.67	Date 3/17/2022				

Transactions

36,499.67

PONCELET 03/17/2022

9:05:59AM

Goodhue County



Warr # Vendor #

RECAP BY FUND	<u>FUND</u>	<u>AMOUNT</u>	<u>NAME</u>
	1	19,445.18	County General Revenue
	3	3,950.97	County Road and Bridge
	11	12,524.67	Health & Human Service Fund
	61	578.85	Waste Management Facilities
		36,499.67 TOTAL	

2:24:25PM

Goodhue County WARRANT REGISTER



Page 1

Manual Warrants

		Description	Account Number	Invoice #	<u>PO#</u>
Warr # Vendor # Vendor Name	<u>Amount</u>	OBO# On-Behalf-o	<u>f-Nam</u> e	From Date	To Date
12268 1820 State Of Minnesota-Sales & Use Tax					
	0.21	Receipt Nbr 20422 02/04/2022	01-105-000-0000-5859		0
	0.21	Receipt Nbr 21422 02/14/2022	01-105-000-0000-5859		0
	5.44	Receipt Nbr 455728 02/10/2022	01-207-240-0000-5859		0
	4.46	Receipt Nbr 455656 02/07/2022	01-601-000-0000-5859		0
	0.69	Receipt Nbr 455902 02/18/2022	01-601-000-0000-5859		0
	1.07	Warr Nbr 460699 02/11/2022	61-398-000-0000-6305		0
	2.23	Warr Nbr 460726 02/11/2022	61-398-000-0000-6420		0
	4.35	Warr Nbr 460943 02/25/2022	61-398-000-0000-6420		0
	40.16	Warr Nbr 35571 02/04/2022	61-398-000-0000-6569		0
	35.68	Warr Nbr 460681 02/11/2022	61-398-000-0000-6569		0
	2.50	Warr Nbr 460699 02/11/2022	61-398-192-0000-6562		0
	0.15	Sales Tax Rounding Adj 2/2022	01-001-000-0000-6850		0
	15.60	S/W Asmt 2/2022	61-000-000-0000-2222		0
	174.25	S/W Mgmt 2/2022	61-000-000-0000-2223		0
Warrant # 12268 Total	287.00	Date 3/18/2022			
Final Total	287.00	14 Transactions			

2:24:25PM

Goodhue County



Page 2

Warr # Vendor #

RECAP BY FUND	<u>FUND</u>	<u>AMOUNT</u>	<u>NAME</u>
	1	11.16	County General Revenue
	61	275.84	Waste Management Facilities
		287.00 TOTAL	

2:49:45PM

Goodhue County WARRANT REGISTER

INTEGRATED FINANCIAL SYSTEMS

Page 1

Manual Warrants

Warr # Vendor # Vendor Name 12269

3796 Department Of Revenue

Description Amount OBO#

Account Number On-Behalf-of-Name

Invoice # From Date

<u>PO#</u> To Date

98,988.77 St Share-Deed Tax 2/2022 67,016.60 St Share-Mtg Tax 2/2022

72-850-000-0000-2310 72-850-000-0000-2311

0

Warrant #

12269

Total

166,005.37 Date 3/18/2022

Final Total... 166,005.37 **Transactions**

2:49:45PM

Goodhue County



Page 2

Warr # Vendor #

RECAP BY FUND

FUND 72 **AMOUNT**

166,005.37 166,005.37 TOTAL NAME

Other Agency Funds

mokeefe 03/18/2022

10:11:25AM
Warrant Form WFXX
Auditor's Warrants

Goodhue County



WARRANT REGISTER Auditor Warrants

Approved 03/18/2022 Pay Date 03/18/2022

	Vandan Nama				<u>Description</u>	Account Number	Invoice #	<u>PO # Tx</u>
<u>Vendor #</u>	<u>Vendor Name</u>			<u>Amount</u>	OBO# On-Beha	alf-of-Name	<u>From Date</u>	<u>To Date</u>
9433	Accurate Controls, I			959.40	Graphics Security Crd 2/24/22	01-207-000-0000-6432	17114	N
	Warrant #	461132	Total	959.40				
10279	Active911, Inc.			182.00	Active911 Subscrp (14) 3/15/22	01-210-000-0000-6244	395651	Ν
	Warrant #	461133	Total	182.00				
10529	ADP, Inc.			5,825.76	Payroll Proc 2/4-2/18/22	01-061-000-0000-6279	601464040	N
10020	Warrant #	461134	Total	5,825.76	1 dy1011 1 100 2/4 2/10/22	01 001 000 0000 0270	0014040	IN
				·				
	Advance Auto Parts	;		138.57	Battery 1405	03-340-000-0000-6562	2053-448887	N
12203					Core Credit 1405	03-340-000-0000-6562	2053-44892	N
	Warrant #	461135	Total	116.57				
1078	Bauer Built Tire Cer	nter		1,222.28	Recapped Drive Tires Stk	03-340-000-0000-6575	600161589	Ν
	Warrant #	461136	Total	1,222.28				
6635	Beck's Auto Repair	LLC		125.00	#2029 Tow 3/7/22	01-201-000-0000-6309		N
0000	Warrant #	461137	Total	125.00	7/2020 10W 0/1/2E	0.1 20.1 000 0000 0000		IN
14406	Bigelow Homes LLC			1,924.30	CARES-Permit 22-Z022	01-003-000-0000-6892		N
	Warrant #	461138	Total	1,924.30				
1619	Children's Hospitals	And Clinics O	f MN	500.00	Sexual Assult Consult 12/15/21	01-011-000-0000-6285	MCRC3988	N
	Warrant #	461139	Total	500.00				
10432	Compass Minerals	America		10,394.12	Salt RW	03-310-000-0000-6506	963917	N
10432	- '			2,096.72		03-310-000-0000-6506	964848	N
10432				93.03-	Moisture Ded 9041937	03-310-000-0000-6506	968298	N
10432				374.70-	Moisture Ded 9041959	03-310-000-0000-6506	968298	N
10432				5,860.36	Salt RW	03-310-000-0000-6506	968298	N
10432				1,873.48	Salt Kyn	03-310-000-0000-6506	969191	N
10432				8,358.22	Salt Zta	03-310-000-0000-6506	961558	N
10432				8,260.84	Salt RW	03-310-000-0000-6506	962746	N
	Warrant #	461140	Total	36,376.01				
2843	Concrete Paving As	sociation Of M	IN	120.00	Plaques 606-021 (3)	03-320-000-0000-6501	22-6011	N
	Warrant #	461141	Total	120.00	. ,			
1209	Culligan Water Trea		ŭ	40.65	Salt/Sanitizer CF	03-350-000-0000-6420	126059433	N
	Warrant #	461142	Total	40.65				
1227	Dalco Enterprises, I	nc		67.02	Wet Mop Heads 2/23	01-111-110-0000-6411	3900113	N
				Copyright 201	0-2021 Integrated Financial S	Systems		

Goodhue County

INTEGRATED FINANCIAL SYSTEMS

WARRANT REGISTER Auditor Warrants

Approved 03/18/2022 Pay Date 03/18/2022

Page 2

Vendor #	Vendor Name Warrant #	461143	Total	<u>Amount</u> 67.02	Description OBO# On-	<u>Account Number</u> -Behalf-of-Name	Invoice # From Date	PO# Tx To Date
3196	Data Practices Office Warrant #	ce 461144	Total	250.00 250.00	Reg Fees: SO'Keefe 2/15	01-091-000-0000-6357	00000692229	N
12768	Dell Marketing L.P. Warrant #	461145	Total	1,848.69 1,848.69	Dispatch PC #7	01-209-000-0000-6480	10563912132	N
12337	Driver and Vehicle Warrant #	Services 461146	Total	29.75 29.75	#1627 Tabs/Plate 2/2022	01-201-000-0000-6309	350VTN	N
4644	Express Services, I Warrant #	nc. 461147	Total	864.00 864.00	Bldg Concierge Temp 3/13	01-004-000-0000-6894	26892191	N
3266 3266 3266	Frontier Communic	ations		111.19 73.06 69.99	Phone: Wnmgo Office 3/4-4/ Kenyon Phone Kenyon DSL	/3 01-201-000-0000-6201 03-350-000-0000-6201 03-350-000-0000-6209	50782424970202 123197-2 123197-2	N N N
4377	Warrant # Frontier Precision In Warrant #	461148 nc 461149	Total	254.24 378.00 378.00	TDC150 Maint 32030	03-320-000-0000-6268	248808	N
	Goodhue County C			156.92	St Lts #24 - RBW	03-310-000-0000-6251	17064001	N
1331 1331 1331				94.23 48.69 67.80	St Lts #24 - RBE Signs TH 56 & 9 Signs TH 19 & 7	03-310-000-0000-6251 03-310-000-0000-6251 03-310-000-0000-6251	17064002 17064003 17064004	N N N
1331 1331				14.00 8.50	St Lts #1 - Wt Rock St Lts #9	03-310-000-0000-6251 03-310-000-0000-6251	17064005 17064006	N N N
1331 1331				8.50 8.50	St Lts #1 St Lts #16	03-310-000-0000-6251 03-310-000-0000-6251	17064008 17064009	N N
1331 1331 1331				8.50 8.50 8.50	St Lts #2 St Lts #1 St Lts #1	03-310-000-0000-6251 03-310-000-0000-6251 03-310-000-0000-6251	17064010 17064011 17064012	N N N
1331 1331				8.50 8.50	St Lts #9 St Lts #9	03-310-000-0000-6251 03-310-000-0000-6251	17064013 17064014	N N N
1331 1331				8.50 8.50	St Lts #10 St Lts #1	03-310-000-0000-6251 03-310-000-0000-6251	17064015 17064016	N N
1331 1331 1331				8.50 8.50 59.22	St Lts #9 St Lts #1 Elec - Vasa	03-310-000-0000-6251 03-310-000-0000-6251 03-350-000-0000-6251	17064017 17064007 901293001	N N N
1331				457.67	Elec - CF 0-2021 Integrated Finar	03-350-000-0000-6251	1293002	N

Copyright 2010-2021 Integrated Financial Systems

Goodhue County



WARRANT REGISTER Auditor Warrants

Approved 03/18/2022 Pay Date 03/18/2022

	Vendor Name Goodhue County Co	ooperative Elec	Assoc Total	Amount 7.00 1,007.53	Description OBO# On-Behalf-of-N Park Light UBL	Account Number lame 03-521-000-0000-6251		<u>O #</u> <u>Tx</u> <u>o Date</u> N
21090 21090	Goodhue County Re	ecorder 461151	Total	46.00 73.26 119.26	Rec Fee 66.380.0120 Deed Tax 66.380.0120	81-850-000-0000-2162 81-850-000-0000-2162		N N
21090	Goodhue County Re Warrant #		Total	46.00 46.00	A683891	01-127-128-0000-6850	202200000184	N
21101	Goodhue County Sh Warrant #	neriffs Dept 461153	Total	75.00 75.00	Serve Peterson 007-001	03-310-000-0000-6321	2022-164	N
13949	Griesert/Beverly Jo Warrant #	461154	Total	561.02 561.02	Transp Mileage 2/10-2/28	01-121-140-0000-6220		N
4901 4901	Houston Engineering Warrant #	g Inc 461155	Total	945.50 463.00 1,408.50	Branch B Improvement 2/2022 Ditch 1 Tiles 2/2022	15-630-000-0000-6283 15-630-000-0000-6283	0058332 0058331	N N
12835	Knight Barry Title Ur Warrant #		Total	150.00 150.00	(2) Owner Encumbrance Rpts	01-041-000-0000-6283		N
11575 11575 11575	Loffler Companies Ir	nc.		442.89 4.00 43.74	Copies 2/8-3/7/22 Fuel Surcharge 2/8-3/7/22 Copier 2/1-2/28/22	01-091-000-0000-6302 01-091-000-0000-6302 01-091-000-0000-6302	3973103 3973103 3968267	N N N
	Warrant # Mandelkow/Mark	461157	Total	490.63	Trmt Crt Drug Test Svcs 2/2022	01-091-132-0000-6283		N
12963	Warrant # McMahon Counselin	-		400.00 1,575.00	Test in RE Child AWiebke 1/22	01-091-000-0000-6272	1894	N
12644	Warrant # Midstates Equipmen Warrant #	461159 at & Supply 461160	Total	1,575.00 14,111.16 14,111.16	Mastic Material 22,518#	03-310-000-0000-6512	222170	N
1632 1632	Minnesota State Law	v Library 461161	Total	75.00 500.00 575.00	Law library Visit 2/24/22 MN Law Library Prog Q122	01-025-000-0000-6452 01-025-000-0000-6452	2022-175 2022-146	N N
1821	Mn Dept Of Finance			1,488.00	Battered Wmn/Birth Cert 2/2022	72-850-000-0000-2173		N

Goodhue County

INTEGRATED FINANCIAL SYSTEMS

WARRANT REGISTER Auditor Warrants

Approved 03/18/2022 Pay Date 03/18/2022

	Vendor Name Mn Dept Of Finance Warrant #	461162	Total	Amount 6,090.00 1,704.00 1,060.00 10,342.00	Description OBO# On-Behalf-of-N State Surcharges 2/2022 Birth/Death Surchg 2/2022 Birth Cert S/C 2/2022	Account Number Name 72-850-000-0000-2209 72-850-000-0000-2218 72-850-000-0000-2218	-	PO# Tx To Date N N N
2301	Mn Dept Of Public S		Total	25.00	Haz Chem Fee-RW	03-350-000-0000-6304	M-125779	N .1
2301	Will Dept Of Fublic C	Dailety		25.00	Haz Chem Fee-CF	03-350-000-0000-6304	M-125780	N N
2001	Warrant #	461163	Total	50.00	TIGE OHOM TOO OF	00 000 000 0000	W 120700	IN
1636	MN Supreme Court			266.00	Reg Fee: EKuester 0268987	01-091-000-0000-6245		N
1636				266.00	Reg Fee: JGrove 0311108	01-091-000-0000-6245		N
	Warrant #	461164	Total	532.00				
15062	O'Rourke Media Gro	oup-MN LLC		525.00	Advertising 2/25-26	01-121-120-0000-6241	328154	N
	Warrant #	461165	Total	525.00				
2864	Office Depot			2.34	Bandages 2/25	01-127-127-0000-6405	229705056001	N
2864	•			6.74	Staples/Folders 2/25	01-127-127-0000-6405	229707119001	N
2864				18.29	Envelopes 2/27	01-127-127-0000-6405	229707121001	N
2864				18.29	Envelopes 2/27	01-127-128-0000-6405	229707121001	N
2864				6.73	Staples/Folders 2/25	01-127-128-0000-6405	229707119001	N
2864				2.35	Bandages 2/25	01-127-128-0000-6405	229705056001	N
	Warrant #	461166	Total	54.74	-			.,
11013	Office Of MN.IT Ser	vices		1,750.55	Mnet Collaboration 2/2022	01-063-000-0000-6301	DV22020346	N
	Warrant #	461167	Total	1,750.55				
14303	Paragon Developme	ent Systems In	С.	6,000.00	Network Svc Support 2/2022	01-063-000-0000-6278	5097512	N
	Warrant #	461168	Total	6,000.00				
15236	Poncelet Co. LLC			50.00	Third Place Brd Wrshp 3/9	01-005-000-0000-6357	100	N
	Warrant #	461169	Total	50.00				
13742	Premier Biotech Lab	os, LLC		30.00	OralTox Confirmation 3/3	01-091-132-0000-6405	L3334833	N
	Warrant #	461170	Total	30.00				
2677	Red Wing Business	Advantage Ac	count	250.00	Safety Boots-Sutherland	03-320-000-0000-6417	23469	N
	Warrant #	461171	Total	250.00				. •
11576	Reliable Heating an	d Cooling LLC		1,082.90	Radiant Ht Rpr-Kyn	03-350-000-0000-6305	WO2121141324	N
	Warrant #	461172	Total	1,082.90				.,

Goodhue County



WARRANT REGISTER Auditor Warrants

Approved 03/18/2022 Pay Date 03/18/2022

	Vendor Name Rinke Noonan, Ltd	461173	Total	Amount 325.50 84.50 410.00	Description OBO# On-Behalf-of-N Cty CD 1 Improvement 2/2022 Cty CD 1 Repair 2/2022	Account Number Name 15-630-000-0000-6283 15-630-000-0000-6283	Invoice # From Date 339406 339407	PO# Tx To Date N N
6068	River Country Coop Warrant #	erative 461174	Total	70.00 70.00	Unld 0804	03-340-000-0000-6567	294380	N
5129	RT Vision Inc Warrant #	461175	Total	1,500.00 1,500.00	Move OneOffice to Cloud	03-320-000-0000-6268	2022-101737	N
15093	Ryan & Gordys Glas Warrant #	ss 461176	Total	471.81 471.81	#1725 Rpl Windshield 2/23	01-201-000-0000-6303	2-19268	N
5029	Short Elliot Hendrick Warrant #	kson Inc 461177	Total	655.31 655.31	Monitor Wan Lndf 02/2022	61-397-000-0000-6283	421441	N
926 926	Sitecomp, Inc Warrant #	461178	Total	1,990.00 2,685.00 4,675.00	2022 Software Renewal 2022 Software Renewal	01-101-101-0000-6268 01-103-000-0000-6268	2021-2294 2021-2294	N N
3010	Siteimprove, Inc. Warrant #	461179	Total	2,233.21 2,233.21	Software Maint 4/14/22-4/13/23	01-063-000-0000-6268	US-6850	N
3320	Smith Heating, Inc Warrant #	461180	Total	4,926.00 4,926.00	Heat/AC Unit: Shed 2/25/22	34-205-000-0000-6480	31947	N
1831 1831	Streichers, Inc. Warrant #	461181	Total	1,108.00 1,176.00 2,284.00	B Vest/Carr/Plt:BHanson 3/4 B Vest/Carr.Plt:Kelly 3/10	01-201-000-0000-6453 01-201-000-0000-6453	I1555334 I1556198	N N
14617 14617 14617 14617 14617 14617 14617 14617 14617	Sun Life Financial			4.52 4.52 44.00 4.52 4.52 4.52 41.60 4.52 44.80 19.20	Basic Life: G. Barringer 3/22 Basic Life: V. locco 3/22 Basic Life: M. Agre 3/22 EE Life Ins: M. Agre 3/22 Basic Life: S. Heitman 3/22 Basic Life: W. Duffing 3/22 Basic Life: C. Lee 3/22 EE Life Ins: C. Lee 3/22 Basic Life: D. Withers 3/22 EE Life Ins: D. Withers 3/22 Sps Life ins: D. Withers 3/22	01-000-000-9001-2022 01-000-000-9001-2022 01-000-000-9001-2022 01-000-000-9001-2022 01-000-000-9001-2022 01-000-000-9001-2022 01-000-000-9001-2022 01-000-000-9001-2022 01-000-000-9001-2022 01-000-000-9001-2022 01-000-000-9001-2022		N N N N N N N N N N N N N N N N N N N

Goodhue County

INTEGRATED FINANCIAL SYSTEMS

WARRANT REGISTER Auditor Warrants

Approved 03/18/2022 Pay Date 03/18/2022 Page 6

	Vendor Name Sun Life Financial		T -4-1	Amount 4.52 1.80 60.00 4.52 27.20	Description OBO# On-Beh Basic Life: R. Buck 3/22 Child Life: R. Buck 3/22 EE Life Ins: R. Buck 3/22 Basic Life: D. Wright 3/22 Sps Life Ins: D. Wright 3/22	Account Number nalf-of-Name 01-000-000-9001-2022 01-000-000-9001-2022 01-000-000-9001-2022 01-000-000-9001-2022	Invoice # From Date	PO# Tx To Date N N N N
	Warrant #	461182	Total	279.28				
	Toshiba Business S	Solutions USA		57.48	HIth Unit Copier 3/22	01-207-000-0000-6302	5019243212	Ν
14421				12.01	Hlth Unit Copies 1/22	01-207-000-0000-6302	5019243212	N
	Warrant #	461183	Total	69.49				
13883	Turnkey Corrections	5		414.63	10% Inmate Calls 2/1-2/28/22	01-207-240-0000-6201	980	N
13883	,			27.50	Indigent Supplies 2/1-2/28/22	01-207-240-0000-6465	981	N
	Warrant #	461184	Total	442.13				.,
9905	University Of Wisco	nsin Law Scho	nol	99.00	Law Books 8/13/20	01-025-000-0000-6452	58F15518	N
0000	Warrant #	461185	Total	99.00	2411 20010 0/10/20	01 020 000 0000 0 102	001 100 10	IN
1002	Vanguard Appraisa	la Ina		6.600.00	Website Svc Fee 2022	01-055-000-0000-6268	14779	N 1
1003	Vanguard Appraisal Warrant #	461186	Total	6,600.00	Websile SVC Fee 2022	01-033-000-0000-0206	14779	N
		101100		5,555.55				
69100	Wabasha County S	heriff's Office		100.00	Subpoena Svc: YMorris 1/26	01-091-000-0000-6277	2022-34	N
	Warrant #	461187	Total	100.00				
11465	Wells Fargo Vendo	Fin Serv		241.89	Copier Lease Apr	03-330-000-0000-6302	5019253514	N
	Warrant #	461188	Total	241.89				
73383	Xcel Energy			117.93	St Lts - S Bench	03-310-000-0000-6251	51-94709683	N
73383	Acor Energy			11.89	St Lts - 2S	03-310-000-0000-6251	51-60402524	N
73383				55.00	St Lts - 66	03-310-000-0000-6251	51-63607118	N
73383				55.35	St Lts - 1	03-310-000-0000-6251	51-63607118	N
73383				35.52	St Lts - 5	03-310-000-0000-6251	51-64100936	N
73383				73.17	St Lts - Bench	03-310-000-0000-6251	51-67548181	N
73383				219.51	Signals - 601 Bench	03-310-000-0000-6251	51-67548181	N
73383				19.19	St Lts - 2N	03-310-000-0000-6251	51-57625991	N
73383				166.17	Elec - RW Shared	03-350-000-0000-6251	51-101960186	N
73383				2,679.02	Elec - RW	03-350-000-0000-6251	51-51300497	N
73383				2,782.79	Gas - RW	03-350-000-0000-6252	51-53157485	N
73383				809.30	Gas - RW Shared	03-350-000-0000-6252	51-101960186	N
73383				76.48	St Lts - Park	03-521-000-0000-6251	51-46438082	N
73383				20.00	Sec Lt - Park	03-521-000-0000-6251	51-73725269	N
				Copyright 201	0-2021 Integrated Financial	Systems		

Copyright 2010-2021 Integrated Financial Systems

mokeefe 03/18/2022

10:11:25AM
Warrant Form WFXX
Auditor's Warrants

Goodhue County

INTEGRATED FINANCIAL SYSTEMS

WARRANT REGISTER
Auditor Warrants

Approved 03/18/2022 Pay Date 03/18/2022

					<u>Description</u>	Account Number	Invoice #	PO# Tx
Vendor#	Vendor Name			<u>Amount</u>	OBO#	On-Behalf-of-Name	From Date	To Date
73383	Xcel Energy			75.91	Elec - Drop Shed	61-398-192-0000-6251	51-69848451	N
73383				933.98	Elec - Rcy	61-398-192-0000-6251	51-69848451	N
73383				2,915.10	Gas - Rcy	61-398-192-0000-6252	51-69848451	N
73383				22.07	Electric 3/10/22 55.020	.1620 81-850-000-0000-2162	771143975	N
73383				6.07	Electric 3/10/22 52.140	.0840 81-850-000-0000-2162	771143975	N
	Warrant #	461189	Total	11,074.45				
	Warrant Form	WFXX	Total	128,401.53	140 Tran	nsactions		

Goodhue County WARRANT REGISTER

Auditor Warrants

Approved 03/18/2022 Pay Date 03/18/2022



	Vandar Nama				<u>Description</u>	Account Number	Invoice #	<u>PO# Tx</u>
	<u>Vendor Name</u>			<u>Amount</u>		alf-of-Name	<u>From Date</u>	To Date
13221	Birmingham/Darel H.			514.80	Transp Mileage 2/1-3/1/22	01-121-140-0000-6220		N
	Warrant #	35862	Total	514.80				
13170	Byholm/Bryan			58.50	Mileage to MSP Airport 3/8-11	01-105-000-0000-6331		N
13170				16.92	Uber to Palm S Hotel 3/8/22	01-105-000-0000-6331		N
13170				19.53	Uber to Palm S Airport 3/11/22	01-105-000-0000-6331		N
	Warrant #	35863	Total	94.95				
6976	Carroll/Stephan Gene)		383.18	Transp Mileage 1/26-2/16	01-121-140-0000-6220		N
	Warrant #	35864	Total	383.18				
8587	D & T Ventures LLC			520.38	Web Tax Support 3/2022	01-063-000-0000-6268	301622	N
	Warrant #	35865	Total	520.38				
1273	Erickson Engineering	Co. LLC		2,340.00	Hydr Br L0463 #11	03-310-000-0000-6281	14730	N
	Warrant #	35866	Total	2,340.00				•
22150	Grimsrud Publishing			132.80	Advertising 3/2	01-121-120-0000-6241	6693	N
22150				66.40	Advertising 3/9	01-121-120-0000-6241	6755	N
	Warrant #	35867	Total	199.20				
2283	Holst/Kristine			35.00	Cell Phone 1/2022	01-201-000-0000-6202		N
2283				35.00	Cell Phone 2/2022	01-201-000-0000-6202		Ν
	Warrant #	35868	Total	70.00				
3124	Kwik Trip Inc			127.80	KT Feb 2022	01-201-000-0000-6303	278334	N
3124				12,074.22	KT Feb 2022	01-201-000-0000-6567	278334	Ν
3124				344.01	KT Feb 2022	01-205-000-0000-6565	278334	N
3124				141.23	KT Feb 2022	01-205-000-0000-6567	278334	N
3124				116.72	KT Feb 2022	01-281-280-0000-6567	278334	Ν
	Warrant #	35869	Total	12,803.98				
15234	Lakes Area Powerspo	orts, Inc.		1,000.00	2023 Ski-Doo DP 3/8	34-205-000-0000-6669	Cust#108519	N
	Warrant #	35870	Total	1,000.00				
14592	Lohman/Terry W.			128.12	Transp Mileage 2/16-2/23	01-121-140-0000-6220		N
	Warrant #	35871	Total	128.12				•
5138	Madden Galanter Hai	nsen, LLP		176.65	Labor Relations Svc 2/2022	01-061-000-0000-6275		N
	Warrant #	35872	Total	176.65				••
14097	McDonough/Michael			1,000.00	Prof Svc: Trmt Crt 2/2022	01-091-132-0000-6283		N
				Copyright 201	0-2021 Integrated Financial S	Systems		

mokeefe 03/18/2022

10:11:25AM
Warrant Form WFXX-ACH
Auditor's Warrants

Goodhue County

INTEGRATED FINANCIAL SYSTEMS

WARRANT REGISTER Auditor Warrants

Approved 03/18/2022 Pay Date 03/18/2022

Vendor #	Vendor Name Warrant #	35873	Total	Amount 1,000.00	<u>Description</u> <u>OBO#</u> <u>On-Behalf-of-N</u>	Account Number lame	Invoice # From Date	PO# Tx To Date
14968	Mechelke/Jennifer Warrant #	35874	Total	400.00 400.00	Trmt Crt Drug Testing 2/2022	01-091-132-0000-6283		N
2610	Nygaard/Ronald H. Warrant #	35875	Total	400.14 400.14	Transp Mileage 1/20-2/8	01-121-140-0000-6220		N
5820	SRF Consulting Gro Warrant #	up Inc 35876	Total	109.35 109.35	Const Insp L5391	03-320-000-0000-6287	13647.00-15	N
1809 1809	Stanton Township Warrant #	35877	Total	1,440.00 215.00 1,655.00	Zoning Cert-Pavilion Zoning Cert-Beach Bath	03-521-000-0000-6850 03-521-000-0000-6850	3172022 3172022	N N
9605	Stop Stick LTD Warrant #	35878	Total	1,411.00 1,411.00	(3) Stop Sticks 3/11/22	01-201-000-0000-6454	0024065-IN	N
11982 11982	Summit Food Service Warrant #	e LLC 35879	Total	452.16 4,550.81 5,002.97	Inmate Laundry 2/12-2/18/22 Inmate Meals 2/12-2/18/22	01-207-000-0000-6366 01-207-000-0000-6463	INV2000135738 INV2000135737	N N
12016	Whitaker/Richard A. Warrant #	35880	Total	112.32 112.32	Transp Mileage 2/23	01-121-140-0000-6220		N
	Warrant Form	WFXX-ACH	Total	28,322.04	29 Transactions			
		Final	Total	156,723.57	169 Transactions			

mokeefe 03/18/2022

10:11:25AM
Warrant Form WFXX-ACH
Auditor's Warrants

Goodhue County WARRANT REGISTER

Auditor Warrants

Approved 03/18/2022 Pay Date 03/18/2022



WARRANT RUN		WARRANT <u>FORM</u>	STARTING WARRANT NO.	ENDING WARRANT NO.	DATE OF PAYMENT	DATE OF <u>APPROVAL</u>	PPI <u>COUNT</u>	AMOUNT	CT <u>COUNT</u>	AMOUNT
58	128,401.53	WFXX	461132	461189	03/18/2022	03/18/2022				
19	28,322.04	WFXX-ACH	35862	35880	03/18/2022	03/18/2022	10	3,623.89	9	24,698.15
	156,723.57	TOTAL								

10:11:25AM
Warrant Form WFXX-ACH
Auditor's Warrants

Goodhue County

WARRANT REGISTER Auditor Warrants

Approved 03/18/2022 Pay Date 03/18/2022



Page 11

RECAP BY FUND

<u>FUND</u>	<u>AMOUNT</u>	NAME	ACH AMOUNT	NON-ACH AMOUNT
1	65,898.66	County General Revenue	23,217.69	42,680.97
3	68,010.71	County Road and Bridge	4,104.35	63,906.36
15	1,818.50	County Ditch 1	-	1,818.50
34	5,926.00	Capital Plan	1,000.00	4,926.00
61	4,580.30	Waste Management Facilities	-	4,580.30
72	10,342.00	Other Agency Funds	-	10,342.00
81	147.40	Settlement Fund	-	147.40
	156,723.57	TOTAL	28,322.04 TOTAL ACH	128,401.53 TOTAL NON-ACH

ndahlstrom 03/21/2022

10:30:52AM

Goodhue County WARRANT REGISTER

INTEGRATED FINANCIAL SYSTEMS

Page 1

Manual Warrants

Warr # Vendor # Vendor Name

12271 1512 Alliance Benefit Group

Warrant # 12271 Total

Description OBO# Amount

144.00 Date 3/21/2022

Account Number On-Behalf-of-Name

Invoice # From Date

<u>PO#</u> To Date

144.00 COBRA Invoice 2/2022

01-061-000-0000-6278

C121101

0

Final Total...

144.00

Transactions

ndahlstrom 03/21/2022

10:30:52AM

Goodhue County



Page 2

Warr # Vendor #

RECAP BY FUND <u>FUND</u> <u>AMOUNT</u> <u>NAME</u>

144.00 County General Revenue

144.00 TOTAL

Goodhue County

INTEGRATED FINANCIAL SYSTEMS

WARRANT REGISTER Auditor Warrants

Approved 03/25/2022 Pay Date 03/25/2022

\/ada4	Vandar Nama			A a	Description	Account Number	Invoice #	<u>PO#</u> <u>Tx</u>
	Vendor Name			<u>Amount</u>	OBO# On-Behalf-		<u>From Date</u>	<u>To Date</u>
2687	ANCOM Communic	,		427.50	Re-Wire Cabling: Remotes 3/2	01-281-280-0000-6283	106825	N
	Warrant #	461284	Total	427.50				
7384	Applied Concepts II	nc		1,448.00	Handheld Radar 3/9/22	34-201-000-0000-6480	398884	N
7384				1,448.00	Handheld Radar 3/9/22	34-205-000-0000-6480	398884	N
	Warrant #	461285	Total	2,896.00				
11184	ASL Interpreting Se	ervices Inc.		470.25	Interpreting Services 2/2022	01-207-240-0000-6283	22.03585	N
	Warrant #	461286	Total	470.25				
13364	Aspen Mills Incorpo	orated		71.40	Intl Uniform:Markegard 3/14/22	01-201-000-0000-6453	290529	N
13364				71.40	Intl Uniform: Lindholm 3/14/22	01-201-000-0000-6453	290530	Ν
13364				697.78	Intl Uniform: Jacobson 3/18/22	01-201-000-0000-6453	290773	N
	Warrant #	461287	Total	840.58				
3060	Bear's Overhead D	oors		220.00	Door Rpr Rcy-East Door	61-398-000-0000-6305	20103	N
3060				135.00	Door Rpr Rcy-Cardbrd Door	61-398-000-0000-6305	20472	N
	Warrant #	461288	Total	355.00				
14406	Bigelow Homes LL0	С		1,850.80	CARES-Permit 22-23	01-003-000-0000-6892		N
14406				1,850.80	CARES-Permit 22-25	01-003-000-0000-6892		N
	Warrant #	461289	Total	3,701.60				
5660	CenturyLink (AZ)			34,718.17	(4) Remote 911 Ph Consoles 3/3	34-209-000-0000-6669	70639731	N
5660				662.16	(4) Remote 911 Ph Consoles 3/4	34-209-000-0000-6669	101259552	N
5660				5,376.30	(4) Remote 911 Ph Consoles 3/4	34-209-000-0000-6669	101259551	N
5660				9,754.55	(4) Remote 911 Ph Consoles 3/4	34-209-000-0000-6669	101259547	N
	Warrant #	461290	Total	50,511.18				
11865	CliftonLarsonAllen I	LLP		5,460.00	2021 Audit - Billing #5	01-041-000-0000-6274	3182159	N
	Warrant #	461291	Total	5,460.00	•			.,
10432	Compass Minerals	America		5,561.05	Salt Zta	03-310-000-0000-6506	969131	N
10432				9,407.35	Salt Zta	03-310-000-0000-6506	970085	N
	Warrant #	461292	Total	14,968.40				
11382	CORE Professional	I Services PA		800.00	Psych Eval: DHofacker 1/21-26	01-011-000-0000-6272	1226	N
	Warrant #	461293	Total	800.00				
12145	David Drown Assoc	ciates		300.00	(2) Job Evaluations 3/7	01-061-000-0000-6278	00000414	N
	Warrant #	461294	Total	300.00				

Goodhue County

INTEGRATED FINANCIAL SYSTEMS

WARRANT REGISTER Auditor Warrants

Approved 03/25/2022 Pay Date 03/25/2022

	Vendor Name Doreen's Custom Se Warrant #	ewing 461295	Total	<u>Amount</u> 1,849.00 1,849.00	Description OBO# On-Behalf-o Dep: Reuph/Sppls Brd Rm 3/22	Account Number of-Name 01-111-110-0000-6305	Invoice # From Date	PO# Tx To Date N
4644	Express Services, Ir Warrant #	nc. 461296	Total	864.00 864.00	Bldg Concierg Temp 3/20	01-004-000-0000-6894	26930319	N
4837	House Ford-Chrysle Warrant #	r-Dodge-Jeep- 461297	-Ram Total .	791.01 791.01	#1626 T-Case Rpr/Oil 3/9/22	01-201-000-0000-6303	FOCS342707	N
15257	IPPC Technologies Warrant #	461298	Total	33.00 33.00	Client Internet Montrg 1/2022	01-255-250-0000-6850	6638	N
1680	Justice Benefits Inc Warrant #	461299	Total	44.00 44.00	SSI Q1/22 Claims 3/17/22	01-207-000-0000-6278	201703923	N
1461 1461	Kenyon Municipal U Warrant #	tilities 461300	Total	356.32 52.56 408.88	Elec-Kny Wtr-Swr-Kny	03-350-000-0000-6251 03-350-000-0000-6253	12-1783 12-1783	N N
15126	Koberoski/Alexandra Warrant #	a 461301	Total	24.34 24.34	Cell Phone 3/2022	01-127-128-0000-6202		N
12231	Konrad Material Sale Warrant #	es, LLC 461302	Total	27,450.00 27,450.00	Crack Sealant 45K#	03-310-000-0000-6512	1254817	N
1531 1531 1531 1531 1531 1531 1531 1531	Luhman's Construct	ion Company		32.69 66.96 138.12 61.74 34.43 33.16 32.77 70.13 66.96 20.82 21.92 68.86 64.66 58.40 34.43	Class 5 - Ice Control #49 Class 5 - Ice Control #44 Class 5 - Ice Control #45 Class 5 - Ice Control #43 Class 5 - Ice Control #47 Class 5 - Ice Control #17 Class 5 - Ice Control #57 Class 5 - Ice Control #45 Class 5 - Ice Control #46 Class 5 - Ice Control #23 Class 5 - Ice Control #59 Class 5 - Ice Control #41	03-310-000-0000-6502 03-310-000-0000-6502 03-310-000-0000-6502 03-310-000-0000-6502 03-310-000-0000-6502 03-310-000-0000-6502 03-310-000-0000-6502 03-310-000-0000-6502 03-310-000-0000-6502 03-310-000-0000-6502 03-310-000-0000-6502 03-310-000-0000-6502 03-310-000-0000-6502 03-310-000-0000-6502	18087-8 18087-8 18087-8 18087-8 18087-8 18087-8 18087-8 18087-8 18087-8 18087-8 18087-8 18087-8 18087-8	N N N N N N N N N N N N N N N N N N N
1531					Class 5 - Ice Control #54	03-310-000-0000-6502	18087-8	N

Goodhue County



WARRANT REGISTER Auditor Warrants

Approved 03/25/2022 Pay Date 03/25/2022

					<u>Description</u>	Account Number	Invoice #	<u>PO # Tx</u>
Vendor#	Vendor Name			<u>Amount</u>	OBO# On-Behalf-of-N	<u>lame</u>	From Date	To Date
1531	Luhman's Constructi	on Company		35.70	Class 5 - Ice Control #24	03-310-000-0000-6502	18087-8	N
1531				62.85	Class 5 - Ice Control #52	03-310-000-0000-6502	18132	N
1531				70.29	Class 5 - Ice Control #46	03-310-000-0000-6502	18132	N
	Warrant #	461303	Total	995.71				
8680	Mayo Clinic			37.031.91	Coroner Fees Q122	01-215-000-0000-6273		N
	Warrant #	461304	Total	37,031.91				
14003	Mayo Clinic			6,641.71	Tuttle Medical 7/13/21	01-201-000-0000-6272	MH107331007002	N
14003	,			167.81	Tuttle Medical 8/31/21	01-201-000-0000-6272	MP1495386130	N
14003				110.31	Tuttle Medical 7/22/21	01-201-000-0000-6272	MP1484016832	N
14003				21.63	Medical: R Tuttle 12/22/22	01-207-000-0000-6272	MP1549511350	N
11000	Warrant #	461305	Total	6,941.46	Wedled: IX Falle F2/22/22	01 201 000 0000 0212	10 100 1 1000	IN
10130	MedTox Laboratories	e Inc		72.96	Drug Scrn:Garrick/Rashid 2/28	01-209-000-0000-6291	220224741	N
10100	Warrant #	461306	Total	72.96	Drug Gern. Garrierer Rashira 2/20	01-203-000-0000-0231	220224741	IN
0500	Minnesota Francis D			04.50	C DI Tur 2/4C 2/45/22	04 044 000 0000 0050	04045407040000	
8522	Minnesota Energy R			21.59	Gas: PI Twr 2/16-3/15/22	01-211-000-0000-6252	04045427210000	N
	Warrant #	461307	Total	21.59				
1417	MN Secretary Of Sta	ite - Notary		120.00	Notary: JDavis 3/21/22	01-207-000-0000-6245		N
	Warrant #	461308	Total	120.00				
14800	Naatz/Thomas			30.00	Cell Phone 3/2022	01-063-000-0000-6202		N
14800				40.00	Internet 3/2022	01-063-000-0000-6209		N.
	Warrant #	461309	Total	70.00				.,
1946	Northern Safety Tecl	hnology Inc		571.07	Strobes/Lenses 1201	03-340-000-0000-6562	53718	N
1040	Warrant #	461310	Total	571.07	0.1000072011000 1201	00 040 000 0000 0002	00710	IN
		•						
5993	Northland Business	-		4,876.15	Logging System Maint 4/22-4/23	01-209-000-0000-6301	IN104424	N
	Warrant #	461311	Total	4,876.15				
11013	Office Of MN.IT Serv	vices		142.32	EOC Phone Lines 2/2022	01-281-280-0000-6201	W22020453	N
	Warrant #	461312	Total	142.32				.,
14303	Paragon Developme	-		6,000.00	Network Svc Support 1/2022	01-063-000-0000-6278	5096630	N
	Warrant #	461313	Total	6,000.00				
46856	Pestop Inc			2,666.33	Fert/Weed Ctrl-RW	03-350-000-0000-6306	2022	N
46856	-			1,766.48	Fert/Weed Ctrl-Prepay	61-398-000-0000-6306	2022	N
				,	- 1 -7			IN

Goodhue County

INTEGRATED FINANCIAL SYSTEMS

WARRANT REGISTER Auditor Warrants

Approved 03/25/2022 Pay Date 03/25/2022

Vendor #	Vendor Name Warrant #	461314	Total	Amount 4,432.81	<u>Description</u> <u>OBO#</u> <u>On-Behalf-of-N</u>	Account Number Name		PO # Tx To Date
6800	Phoenix Supply Warrant #	461315	Total	381.60 381.60	Detainee Pants Lg 3/3/22	01-207-000-0000-6461	25141	N
6199	Pump And Meter Se	ervice Inc 461316	Total	2,163.20 2,163.20	Rpl RW Dsl Tank Pump	03-350-000-0000-6563	520202	N
14082	Quadient Finance L Warrant #	JSA, Inc. 461317	Total	2,000.00 2,000.00	Postage Mtr: GOV 2/10	01-001-000-0000-6203	79000110013016	N
15258	Regina Hospital Warrant #	461318	Total	1,335.30 1,335.30	Sexual Assult Visit 11/29/21	01-011-000-0000-6285	EH12575648800	N
15249 15249	Schmidt/Dan			30.00 40.00	Cell Phone 3/2022 Internet 3/2022	01-063-000-0000-6202 01-063-000-0000-6209		N N
	Warrant #	461319	Total	70.00				
5029	Short Elliot Hendric Warrant #	kson Inc 461320	Total	1,280.00 1,280.00	Board Room - February 2022	34-111-000-0000-6669	421451	N
5041 5041 5041 5041	Shred Right Warrant #	461321	Total	26.66 13.34 15.00 21.00 76.00	Document Destruction 3/1/22 Document Destruction 3/1/22 Shredding Shredding	01-201-000-0000-6284 01-207-000-0000-6283 03-330-000-0000-6283 03-330-000-0000-6283	570416 570416 570424 571116	N N N
5506	Sirius Computer So Warrant #	lutions, Inc 461322	Total	3,977.00 3,977.00	AS/400 HW/SW Maint 5/22-23	01-063-000-0000-6301	INV-000877957	N
13166	Star Tribune Warrant #	461323	Total	64.77 64.77	Subscription Service 4-6/2022	01-041-000-0000-6244	13109145	N
9826	Tactical Solutions Warrant #	461324	Total	1,092.00 1,092.00	Callibrate Radars 12/10/21	01-201-000-0000-6304	8789	N
46300 46300	Tom Parker Electric	Inc 461325	Total	396.03 1,140.67 1,536.70	Move Bottle filler Outlet Shed Office Construction 3/4	03-350-000-0000-6305 34-205-000-0000-6480	11964 11936	N N
1876 1876	Van Paper Compan	y		102.63 85.54	Wypall Wiper Towels/TP	03-340-000-0000-6420 03-350-000-0000-6420	605178-00 605178-00	N N

10:53:27AM
Warrant Form WFXX
Auditor's Warrants

Goodhue County



WARRANT REGISTER
Auditor Warrants

Approved 03/25/2022 Pay Date 03/25/2022

Vendor #	Vendor Name Warrant#	461326	Total	Amount 188.17	Description OBO#	On-Behalf-of-N	Account Number ame	Invoice # From Date	PO# Tx To Date
1674	Wells Fargo Banks Warrant #	461327	Total	1,396.49 1,396.49	Cleint Analysis 2/2022		01-001-000-0000-6375	22020141961	N
10936	Xybix Systems Inc. Warrant #	461328	Total	1,854.66 1,854.66	Dispatch Trng Room 3/	9/22	01-209-000-0000-6669	43388	N
	Warrant Form	WFXX	Total	190,886.61	84 Tran	sactions			

Goodhue County

INTEGRATED FINANCIAL SYSTEMS

WARRANT REGISTER Auditor Warrants

Approved 03/25/2022 Pay Date 03/25/2022

	Mandan Nama				<u>Description</u>	Account Number	Invoice #	<u>PO # Tx</u>
<u>Vendor #</u>	<u>Vendor Name</u>			<u>Amount</u>	OBO# On-Behalf-of-N	<u>lame</u>	From Date	To Date
6193	Advanced Corrections	al Healthcare		30.10	Inmate RX: Winona 2/22	01-207-000-0000-6272	115871	N
6193				43.81	Inmate RX: DOC 2/22	01-207-000-0000-6272	115870	N
6193				28,714.50	Medical Contract Diff 1-3/22	01-207-000-0000-6272	115433	N
6193				30,591.06	Medical Contract 4/2022	01-207-000-0000-6272	115433	N
	Warrant #	35969	Total	59,379.47				
6701	Benck/Andrea			35.00	Cell Phone 3/2022	01-031-000-0000-6202		. .
0/01		25070	Total	35.00 35.00	Cell Priorie 3/2022	01-031-000-0000-6202		N
	Warrant #	35970	Total	35.00				
13708	Carlson/Hannah			30.00	Cell Phone 3/2022	01-063-000-0000-6202		Ν
13708				15.00	Internet 3/2022	01-063-000-0000-6209		N
	Warrant #	35971	Total	45.00				.,
9680	Dennis Ph.d.,LP,LMF			850.00	Psych Eval: JThomas 3/2	01-011-000-0000-6272	220302	N
	Warrant #	35972	Total	850.00				
15164	Dude Solutions, Inc.			1,615.00	CMMS SW Implementation 2/28	01-111-000-0000-6270	INV-106520	N1
13104	Warrant #	35973	Total	1,615.00	Civilvio GVV Implementation 2/20	01-111-000-0000-0270	1144-100320	N
	vvairaiit #	33913	i Otal	1,015.00				
2370	Ekblad/Jeff			35.00	Cell Phone 3/2022	01-103-000-0000-6202		N
	Warrant #	35974	Total	35.00				
13223	Ferguson/Janet			30.00	Cell Phone 3/2022	01-255-000-0000-6202		N
	Warrant #	35975	Total	30.00				
11027	GFI Cleaning Service	s		1,100.00	Janitorial Svc Mar	03-330-000-0000-6305	2072	N
11027	Warrant #	35976	Total	1,100.00	Carnesial S75 Mar	00 000 000 0000	2072	IN
	Traine ii	00010	· Ottaini	1,100.00				
22150	Grimsrud Publishing			93.75	Exp Of Redemption 3/23/22	01-041-000-0000-6242	6901	N
22150				867.00	Delq Tax List 3/16/22	01-041-000-0000-6242	6854	N
22150				106.25	Exp of Redemption 3/16/22	01-041-000-0000-6242	6849	N
22150				42.50	Redistrict Ntc of Intent 3/23	01-071-000-0000-6242	6894	N
	Warrant #	35977	Total	1,109.50				
2283	Holst/Kristine			35.00	Cell Phone 3/2022	01-201-000-0000-6202		N
	Warrant #	35978	Total	35.00				
1427	Jaeger/Mark Alan			30.00	Cell Phone 3/2022	01-255-000-0000-6202		N
	Warrant #	35979	Total	30.00				IN
				55.55				
12612	Kelly/Dan			30.00	Cell Phone 3/2022	01-255-000-0000-6202		Ν
								·

Goodhue County WARRANT REGISTER

Auditor Warrants

Approved 03/25/2022 Pay Date 03/25/2022



Vendor#	<u>Vendor Name</u>			Amount	Description OBO# On-Behalf-of-	Account Number	Invoice # From Date	PO# Tx To Date
<u>vendoi #</u>	Warrant #	35980	Total	30.00		<u>INAITIC</u>	<u>i ioni bate</u>	10 Date
1454	Kenyon City			100.00	Rcyclng License	61-398-000-0000-6283	RcyLic2022	N
	Warrant #	35981	Total	100.00				
12152	Lance/Stacy L Warrant #	35982	Total	35.00 35.00	Cell Phone 3/2022	01-031-000-0000-6202		N
1721	Matthews/Tris	00001		30.00	Cell Phone 3/2022	01-201-000-0000-6202		NI
1721	Warrant #	35983	Total	30.00	OCH I HONE 3/2022	01-201-000-0000-0202		N
8856	Ostlund/Emily			30.00	Cell Phone 3/2022	01-255-000-0000-6202		N
	Warrant #	35984	Total	30.00				
12189	Pierret/Samantha Warrant #	35985	Total	30.00 30.00	Cell Phone 3/2022	01-127-128-0000-6202		N
1707	Red Wing City-Finan		Total		Lath 48" (50 bundles)	03-320-000-0000-6501	0077006	N.I.
1727	Warrant #	35986	Total	2,862.22 2,862.22	Latti 46 (50 buildles)	03-320-000-0000-0301	0077000	N
11804	Smith/John			30.00	Cell Phone 3/2022	01-063-000-0000-6202		N
	Warrant #	35987	Total	30.00				
14641	Stark/Carli Elizabeth	25000	Total	100.00 100.00	Per Diem: PAC Mtg 3/21/22	01-127-128-0000-6106		N
	Warrant #	35988	Total					
10592	Streich/Kristina Warrant #	35989	Total	1,000.00 1,000.00	Fall 2021 Tuition	01-805-000-0000-6196		N
11982	Summit Food Service	e LLC		452.16	Inmate Laundry 2/19-2/25/22	01-207-000-0000-6366	INV2000136277	N
11982				452.16	Inmate Laundry 2/26-3/4/22	01-207-000-0000-6366	INV2000136834	N
11982				4,841.21	Inmate Meals 2/19-2/25/22	01-207-000-0000-6463	INV2000136276	N
11982				4,210.74	Inmate Meals 2/26-3/4/22	01-207-000-0000-6463	INV2000136833	N
	Warrant #	35990	Total	9,956.27				
1903	Thomson Reuters - V	Vest		370.80	2022 MN Criminal Law Hndbk	01-091-000-0000-6452	6417097899	N
1903				156.47	Library Plan 3/1-3/31/22	01-091-000-0000-6452	846018479	N
1903				619.00	2022 MN Crim/Family Law Hndbk	01-091-000-0000-6452	846018479	N
	Warrant #	35991	Total	1,146.27				
15172	Tyler Technologies, I	nc.		2,080.00	Implementation Svcs 2/2022	34-041-000-0000-6669	070-106931	N

10:53:27AM
Warrant Form WFXX-ACH
Auditor's Warrants

Goodhue County

INTEGRATED FINANCIAL SYSTEMS

WARRANT REGISTER Auditor Warrants

Approved 03/25/2022 Pay Date 03/25/2022 Page 8

Vendor #	Vendor Name Warrant #	35992	Total	<u>Amount</u> 2,080.00	Description OBO# 0	Account Number On-Behalf-of-Name	Invoice # From Date	PO # Tx To Date
8735	Vieths-Augustine/La Warrant #	avon 35993	Total	35.00 35.00	Cell Phone 3/2022	01-055-000-0000-6202		N
13881	Walker/Michelle Warrant #	35994	Total	30.00 30.00	Cell Phone 3/2022	01-255-000-0000-6202		N
1905	Wilson Oil			128.44	Diesel 1902	03-340-000-0000-6565	512658	N
1905				144.65	Diesel 1801	03-340-000-0000-6565	547503	N
1905				216.73	Diesel 1601	03-340-000-0000-6565	547638	N
1905				100.00	Diesel 1301	03-340-000-0000-6565	603055	N
1905				162.00	Diesel 0602	03-340-000-0000-6565	603094	N
1905				82.84	Diesel 1801	03-340-000-0000-6565	605399	N
1905				144.23	Diesel 1601	03-340-000-0000-6565	605432	N
	Warrant #	35995	Total	978.89				
8000	Wyld/Eddy			30.00	Cell Phone 3/2022	01-063-000-0000-6202		N
8000				40.00	Internet 3/2022	01-063-000-0000-6209		N
	Warrant #	35996	Total	70.00				
1917	Zumbrota City			58,500.00	596-003 WHKS 01/28/22	-Est #5 03-320-000-0000-6281	whks45003 Est5	N
1917				76,500.00	596-003 WHKS 02/25/22	-Est #6 03-320-000-0000-6281	whks45178 Est6	N
	Warrant #	35997	Total	135,000.00				
1917	Zumbrota City Warrant #	35998	Total	3,000.00 3,000.00	Site Imprvmts (fence/Car	n) Zta 61-398-000-0000-6411	Cost Share	N
	Warrant Form	WFXX-ACH	Total	220,807.62	50 Trans	actions		
		Final	Total	411,694.23	134 Trans	actions		

I hereby certify that the above amounts have been approved and allowed by the county welfare board for payment to the claimant as in each instance stated, that said county welfare board authorizes and instructs the county auditor and county treasurer of said county to pay the same.

Signed _	
	Director

10:53:27AM
Warrant Form WFXX-ACH
Auditor's Warrants

Goodhue County WARRANT REGISTER

Auditor Warrants

Approved 03/25/2022 Pay Date 03/25/2022



WARRANT RUN		WARRANT <u>FORM</u>	STARTING WARRANT NO.	ENDING WARRANT NO.	DATE OF PAYMENT	DATE OF <u>APPROVAL</u>	PPI <u>COUNT</u>	AMOUNT	COUNT	TX <u>AMOUNT</u>
45	190,886.61	WFXX	461284	461328	03/25/2022	03/25/2022				
30	220,807.62	WFXX-ACH	35969	35998	03/25/2022	03/25/2022	18	2,480.00	12	218,327.62
	411,694.23	TOTAL								

10:53:27AM
Warrant Form WFXX-ACH
Auditor's Warrants

Goodhue County

WARRANT REGISTER Auditor Warrants

Approved 03/25/2022 Pay Date 03/25/2022



Page 10

RECAP BY FUND

<u>FUND</u>	AMOUNT	<u>NAME</u>	ACH AMOUNT		NON-ACH AMOUNT	
1	158,780.00	County General Revenue	75,686.51		83,093.49	
3	189,784.90	County Road and Bridge	139,941.11		49,843.79	
34	57,907.85	Capital Plan	2,080.00		55,827.85	
61	5,221.48	Waste Management Facilities	3,100.00		2,121.48	
	411,694.23	TOTAL	220,807.62	TOTAL ACH	190,886.61 TOTAL NON-ACH	